Pacific Northwest EW Range Environmental Assessment (EA)





> Final EA September 2014 Unclassified

PACIFIC NORTHWEST ELECTRONIC WARFARE RANGE

FINAL ENVIRONMENTAL ASSESSMENT



SEPTEMBER 2014

PACIFIC NORTHWEST ELECTRONIC WARFARE RANGE

ENVIRONMENTAL ASSESSMENT

Lead Agency:	United States Department of the Navy
Title of the Proposed Action:	Pacific Northwest Electronic Warfare Range
Designation:	Environmental Assessment

Abstract

This Environmental Assessment (EA) has been prepared to analyze potential environmental impacts relevant to the proposed installation and operation of an Electronic Warfare (EW) Range in the Pacific Northwest (PNW). The purpose of the Proposed Action is to sustain and enhance the level and type of EW training currently being conducted by Navy assets using the Northwest Training Range Complex (NWTRC), to provide the ability to accommodate growth in future training requirements, and to maximize the ability of local units to achieve their training requirements on local ranges. Three alternatives have been analyzed in this EA:

- Under the No Action Alternative, very limited EW training, without the enhanced capability of fixed and mobile emitters, would continue to be conducted in the NWTRC; and intermediate-level EW training for certification would continue to occur at the Mountain Home Air Force Base approximately 400 nautical miles southeast of Naval Air Station Whidbey Island (NASWI).
- Alternative 1 includes:
 - Installation and operation of a Mission Control and Debrief Center in an existing facility at NASWI
 - Installation and operation of a fixed emitter at Naval Station Everett Annex Pacific Beach, to include renovation of Building 104
 - Installation and operation of communication equipment on an existing tower in the Olympic Military Operations Area (MOA) at Octopus Mountain
 - Operation of Mobile Electronic Warfare Training System (MEWTS) vehicle-mounted emitters in the Olympic Peninsula on U.S. Forest Service (USFS) and Washington State Department of Natural Resources lands to facilitate training in the Olympic MOA and Warning Area 237
- Alternative 2 includes all elements of Alternative 1 plus operation of MEWTS vehicle-mounted emitters on USFS lands to facilitate training within the Okanogan and Roosevelt MOAs.

A thorough analysis of environmental resources determined that implementation of any of the alternatives would result in no significant impact to public health and safety, biological resources, noise, air quality, and visual resources.

Prepared by:	United States Department of the Navy
Point of Contact:	Charles Escola, Environmental Planner
	Naval Facilities Engineering Command, Northwest, EV2.CE.
	1101 Tautog Circle, Silverdale, WA 98315 (360) 396-0069

EXECUTIVE SUMMARY

The United States (U.S.) Department of the Navy (Navy), Commander, U.S. Pacific Fleet, prepared this Environmental Assessment (EA) to comply with the National Environmental Policy Act (NEPA), the Council on Environmental Quality (CEQ) Regulations for Implementing the Procedural Provisions of NEPA (Title 40 Code of Federal Regulations [C.F.R.] Parts 1500–1508), and Department of the Navy Procedures for Implementing NEPA (32 C.F.R. Part 775). This EA satisfies the requirements of NEPA.

This EA analyzes the potential impacts of actions associated with the installation and operation of an electronic warfare (EW) range in the state of Washington. In 2010, the Navy completed the Northwest Training Range Complex (NWTRC) Environmental Impact Statement (EIS)/Overseas EIS (OEIS), in which a number of ship, submarine, and aircraft activities that included EW training (referred to as Electronic Combat in the NWTRC EIS/OEIS) were analyzed. The NWTRC EIS and Record of Decision analyzed EW range training activities and the concept of a fixed emitter on the Olympic Peninsula as a part of the proposed Pacific Northwest EW Range at a programmatic level. This EA analyzes the installation and operation of the various components of the EW Range. The nature and scope of the Proposed Action involving the use of U.S. Forest Service (USFS) and Washington State Department of Natural Resources (WSDNR) logging roads requires the participation of, and coordination with, the USFS and the WSDNR. This EA will support the USFS and WSDNR permitting processes for road permits to be issued to the Navy that will allow road access and use of logging roads and sites identified in this EA.

BACKGROUND

The Pacific Northwest is home to Navy ships, submarines, and aircraft that have a significant EW training requirement. Electronic Warfare is the primary mission area of EA-18G, EA-6B, and EP-3 aircraft stationed at Naval Air Station Whidbey Island (NASWI). In addition, P-3 and P-8 aircraft stationed at NASWI and ships and submarines based in Puget Sound have EW training requirements as secondary mission areas. As a result of these training requirements, thousands of EW training missions are conducted outside of the NWTRC, which increases the Sailors' time away from home and associated costs to the government. The addition of the EW Range will reduce the time away from home and associated costs to the government.

PURPOSE AND NEED

The purpose of the Proposed Action is to sustain and enhance the level and type of EW training currently being conducted by assets using the NWTRC, to provide the ability to accommodate growth in future training requirements, and to maximize the ability of local units to achieve their training requirements on local ranges. The following list identifies the EW training and needs that will be met by establishing the EW Range: (1) EA-18G and EA-6B Fleet Replacement Squadron (FRS) personnel and Fleet Squadron Personnel training requirements; (2) support of basic and intermediate EW training for all user requirements of the NWTRC, primarily the locally assigned air, surface, and subsurface units; (3) live training, augmented by virtual training; (4) support of unit EW certifications and sustainment level training; (5) maximization and balance of local unit quality of training with local unit quality of life; (6) reduction in costs of training by conducting more training locally; and (7) reduction in the use of fossil fuel consumption from transit to and from training sites outside the state of Washington.

PROPOSED ACTION

The Navy's Proposed Action is to install and operate an EW Range in the Pacific Northwest, which includes the following activities:

- (1) Installation and operation of a Mission Control and Debrief Center in an existing facility at NASWI
- (2) Installation and operation of a fixed emitter (Mobile Remote Emitter Simulator [MRES]) at the Naval Station (NS) Everett Annex Pacific Beach, Washington, to include renovation of Building 104
- (3) Installation and operation of communication equipment on an existing tower in the Olympic Military Operations Area (MOA) at Octopus Mountain
- (4) Operation of Mobile Electronic Warfare Training System (MEWTS) vehicle-mounted emitters in the Olympic Peninsula on USFS and WSDNR lands to facilitate training in the Olympic MOA and Warning Area 237
- (5) Operation of MEWTS vehicle-mounted emitters on USFS lands to facilitate training within Okanogan and Roosevelt MOAs

SUMMARY OF IMPACTS

This EA analyzes the potential impacts of actions associated with the installation and operation of an EW Range in the Pacific Northwest. A full range of environmental issues were considered for evaluation at the outset of the process. Certain resource areas were eliminated from detailed study in the EA because research revealed that the Proposed Action is unlikely to have any potential environmental impacts on these resources, or that impacts would be negligible. The resources that were not evaluated in this EA included geology, water, land use, cultural, transportation, socioeconomics, and environmental justice and protection of children. A summary of impacts for resource areas carried forward for analysis is provided below.

The NEPA, CEQ regulations, and Navy procedures for implementing NEPA specify that an EA should focus on those resource areas potentially subject to impacts. In addition, the level of analysis should be commensurate with the anticipated level of environmental impact. Those resource areas where there is potential impact as a result of the Proposed Action or different impacts from those considered in the NWTRC EIS/OEIS, are as follows: public health and safety, biological resources, noise, air quality, and visual resources. Consequently, this EA presents the analysis of those resource areas potentially impacted as a result of implementation of the No Action Alternative, Alternative 1, and Alternative 2 (Table ES.1-1).

Resource Area	No Action Alternative	Alternative 1	Alternative 2
Public Health and Safety	No significant impacts	No significant impacts	No significant impacts
Biological Resources	No significant impacts	No significant impacts	No significant impacts
Noise	No significant impacts	No significant impacts	No significant impacts
Air Quality	No significant impacts	No significant impacts	No significant impacts
Visual Resources	No significant impacts	No significant impacts	No significant impacts

Cumulative impacts of the Proposed Action, in combination with other past, present, and reasonably foreseeable future impacts, were analyzed. Based on the analysis, cumulative impacts within the EW Range Study Area would not be significant.

TABLE OF CONTENTS

1 PURPOSE OF AND NEED FOR PROPOSED ACTION1-1
1.1 INTRODUCTION
1.2 LOCATION AND DESCRIPTION OF THE ELECTRONIC WARFARE RANGE
1.3 PURPOSE OF AND NEED FOR THE PROPOSED ACTION 1-1 1.4 SCOPE AND CONTENT 1-5
1.4 SCOPE AND CONTENT
1.5 ENVIRONMENTAL PLANNING PROCESS 1.5.1 NATIONAL ENVIRONMENTAL POLICY ACT REQUIREMENTS 1.6
1.5.1 NATIONAL ENVIRONMENTAL POLICY ACT REQUIREMENTS
1.5.2 ADDITIONAL REGULATORY CONSIDERATIONS
1.5.5 DECISION TO BE IVIADE
1.7 RELATED ENVIRONMENTAL DOCUMENTS1-7
1.8 PUBLIC INVOLVEMENT
2 DESCRIPTION OF PROPOSED ACTION AND ALTERNATIVES2-1
2.1 DESCRIPTION OF THE PROPOSED ACTION
2.1.1 GENERAL CONCEPT OF OPERATIONS FOR THE PROPOSED ACTION
2.1.1.1 Installation and Operation of a Mission Control and Debrief Center at Naval Air Station Whidbey
Island
2.1.1.2 Installation and Operation of a Fixed Emitter at Naval Station Everett Annex Pacific Beach,
Washington
MOAs at Octopus Mountain
2.1.1.4 Operation of MEWTS Mobile Emitters in the Olympic Peninsula on USFS and WSDNR Lands to
Facilitate Training in the Olympic MOAs and W-2372-4
2.1.1.5 Operation of MEWTS Mobile Emitters on USFS Lands to Facilitate Training within Okanogan and
Roosevelt MOAs
2.1.2 DESCRIPTION OF ELECTRONIC WARFARE
2.1.3 TRAINING ACTIVITIES ASSOCIATED WITH THE ELECTRONIC WARFARE RANGE
2.2 ALTERNATIVES TO THE PROPOSED ACTION
2.2.1 ALTERNATIVES SELECTION CRITERIA
2.2.2 ALTERNATIVES ELIMINATED FROM FURTHER CONSIDERATION
2.2.2.1 Alternative Sites for Electronic Warfare Training Activities2-9
2.2.2.2 Alternative Locations for Additional Fixed Emitters in the Olympic Peninsula2-9
2.2.2.3 Alternative Locations for Communication Towers in the Olympic Peninsula2-9
2.2.2.4 Installation of Fixed Emitters in the Okanogan and Roosevelt Military Operations Areas2-9
2.2.2.5 Installation of a New Facility at Naval Station Everett Annex Pacific Beach, Washington2-9
2.2.3 Alternatives Considered
2.2.3.1 No Action Alternative
2.2.3.2 Alternative 1
2.2.3.3 Alternative 2

3 AFFECTED ENVIRONMENT AND ENVIRONMENTAL CONSEQUENCES	3.0-1
3.0 INTRODUCTION	3.0-1
3.0.1 Resources Evaluated	3.0-1
3.1 PUBLIC HEALTH AND SAFETY	3.1-1
3.1.1 AFFECTED ENVIRONMENT	3.1-1
3.1.1.1 Electromagnetic Radiation	
3.1.1.2 Electromagnetic Radiation Hazards	3.1-1
3.1.1.3 Current Requirements and Management Practices	3.1-2
3.1.1.4 Olympic Peninsula and Northeastern Washington Population Centers	
3.1.1.5 Public Access and Safety	3.1-4
3.1.1.6 Standard Operating Procedures	3.1-6
3.1.1.7 Protection of Children	3.1-6
3.1.2 Environmental Consequences	3.1-6
3.1.2.1 Determination of Significance	
3.1.2.2 No Action Alternative	
3.1.2.3 Alternative 1	
3.1.2.4 Alternative 2	
3.2 BIOLOGICAL RESOURCES	3.2-1
3.2.1 DEFINITION OF RESOURCE	3.2-1
3.2.2 REGULATORY REQUIREMENTS	
3.2.2.1 Endangered Species Act	
3.2.2.2 Migratory Bird Treaty Act	
3.2.2.3 Other Federal and State Regulations on Biological Resources	
3.2.3 AFFECTED ENVIRONMENT	
3.2.3.1 Vegetation and Invertebrates	
3.2.3.2 Amphibians and Reptiles	
3.2.3.3 Mammals	
3.2.3.4 Birds	
3.2.4 Environmental Consequences	
3.2.4.1 Determination of Significance	
3.2.4.2 No Action Alternative	
3.2.4.3 Alternative 1	
3.2.4.4 Alternative 2	
3.2.4.5 Summary of Effects	
3.3 Noise	
3.3.1 INTRODUCTION TO SOUND	
3.3.1.1 Sound Intensity	
3.3.1.2 Sound Metrics	
3.3.1.3 Time-Averaged Sound Levels	
3.3.1.4 Ambient Sound Guidance Documents	
3.3.2 AFFECTED ENVIRONMENT	
3.3.2.1 Olympic Peninsula	
3.3.2.2 North-Central to Northeastern Washington	
3.3.2.3 Current Requirements and Management Practices	
3.3.3 Environmental Consequences	
3.3.3.1 Determination of Significance	3.3-4

3.3.3.2 No Action Alternative	
3.3.3.3 Alternative 1	
3.3.3.4 Alternative 2	
3.4 AIR QUALITY	3.4-1
3.4.1 AFFECTED ENVIRONMENT	
3.4.1.1 Regulatory Requirements	
3.4.1.2 Determination of Significance	
3.4.1.3 Regional and Local Air Quality	
3.4.1.4 Climate Change	
3.4.1.5 Current Requirements and Management Practices	
3.4.2 ENVIRONMENTAL CONSEQUENCES	
3.4.2.1 No Action Alternative	
3.4.2.2 Alternative 1	
3.4.2.3 Alternative 2	
3.5 VISUAL RESOURCES	3.5-1
3.5.1 DEFINITION OF RESOURCE	
3.5.2 AFFECTED ENVIRONMENT	
3.5.3 Environmental Consequences	3.5-3
3.5.3.1 Approach to Analysis	
3.5.3.2 No Action Alternative	3.5-3
3.5.3.3 Alternative 1	3.5-3
3.5.3.4 Alternative 2	

4	CUMULATIVE IMPACTS	4-:	1
---	--------------------	-----	---

4.0 INTRODUCTION	4-1
4.1 APPROACH TO ANALYSIS	4-1
4.2 OTHER ACTIONS ANALYZED IN THE STUDY AREA	4-1
4.2.1 OTHER MILITARY ACTIONS	4-2
4.2.1.1 P-8A Poseidon Multi-Mission Aircraft	4-2
4.2.1.2 Environmental Assessment for Replacement of EA-6B Aircraft with EA-18G Aircraft at Naval Ai	r
Station Whidbey Island, Washington	4-2
4.2.1.3 Environmental Assessment for the Expeditionary Transition of EA-6B Prowler Squadrons to EA	. -
18G Growler at Naval Air Station Whidbey Island, Oak Harbor, WA.	4-2
4.2.1.4 EA-18G Growler Airfield Operations at Naval Air Station Whidbey Island, Washington	
Environmental Impact Statement	4-3
4.2.1.5 Northwest Training Range Complex Environmental Impact Statement/Overseas Environmenta	I
Impact Statement	4-3
4.2.1.6 Northwest Training and Testing Environmental Impact Statement/Overseas Environmental	
Impact Statement	4-3
4.2.2 Other Environmental Considerations	4-3
4.2.2.1 Okanogan County All-Terrain Vehicles Policy	4-3
4.2.2.2 South End Motorized Recreation Management Project	
4.2.2.3 National Forests Management Plans	4-4
4.2.2.4 Climate Change and Greenhouse Gas Emissions	
4.3 SUMMARY OF CUMULATIVE IMPACTS	4-5

5	OTHER CONSIDERATIONS			
5.1 5.2 5.3	IRREVERSIBLE OR IRRETRIEVABLE COMMITMENT OF RESOURCES			
6	LIST OF PREPARERS			
6.1	GOVERNMENT PREPARERS			
6.2	CONTRACTOR PREPARERS			
7	REFERENCES			
	STRACT7-1			
	CUTIVE SUMMARY			
-	APTER 1: PURPOSE AND NEED			
	APTER 2: DESCRIPTION OF PROPOSED ACTION AND ALTERNATIVES			
	APTER 3: AFFECTED ENVIRONMENT AND ENVIRONMENTAL CONSEQUENCES			
	TION 3.1: PUBLIC HEALTH AND SAFETY			
	TION 3.2: BIOLOGICAL RESOURCES			
	TION 3.3: NOISE			
	TION 3.4: AIR QUALITY			
SEC	TION 3.5: VISUAL RESOURCES			
Сн	APTER 4: CUMULATIVE IMPACTS7-8			
Сн	APTER 5: OTHER CONSIDERATIONS7-9			
Сн	CHAPTER 6: LIST OF PREPARERS			
АР	PENDIX A LIST OF SPECIES POTENTIALLY FOUND IN THE STUDY AREA A-1			
АР	PENDIX B REGULATORY COMPLIANCE COMMUNICATIONSB-1			
B.1	U.S. DEPT OF AGRICULTURE, FOREST SERVICE, CORRESPONDENCE WITH THE CONFEDERATED TRIBES OF THE COLVILLE RESERVATION			
B.2				
B.3	· · ·			
B.4				
B.5				
B.6	NAVY CORRESPONDENCE WITH STATE HISTORIC PRESERVATION OFFICER, DEPARTMENT OF ARCHAEOLOGY AND			
D 7	HISTORIC PRESERVATION			
B.7	Preservation Officer Correspondence with Navy			

B.8	NAVY CORRESPONDENCE WITH THE CONFEDERATED TRIBES OF THE COLVILLE RESERVATION	B-30
B.9	NAVY CORRESPONDENCE WITH THE HOH INDIAN TRIBE	B-32
B.10	NAVY CORRESPONDENCE WITH THE MAKAH INDIAN TRIBE OF THE MAKAH RESERVATION	B-34
B.11	NAVY CORRESPONDENCE WITH THE QUILEUTE TRIBE OF THE QUILEUTE RESERVATION	B-36
B.12	NAVY CORRESPONDENCE WITH THE QUINAULT INDIAN NATION	B-38
B.13	NAVY CORRESPONDENCE WITH U.S. FISH AND WILDLIFE SERVICE	B-40

APPENDIX C	PUBLIC PARTICIPATION	C- 2	1
------------	----------------------	-------------	---

C.1	GENERAL SUMMARY OF THE DRAFT PHASE	C-1
C.2	TRIBAL NOTIFICATION	C-1
C.3	PUBLIC NOTIFICATION	C-1
C.3.1	WEBSITE	C-1
C.3.2	Postcard Mailers	C-1
C.3.3	Newspaper Display Advertisements	C-2
C.3.4	INFORMATIONAL FLIER	C-2
C.3.5	INFORMATION REPOSITORY LOCATIONS	C-2

LIST OF TABLES

TABLE 1.3-1: LOCATIONS OF PROPOSED MOBILE EMITTER SITES	1-5
TABLE 2.1-1: TOTAL MEWTS OPERATIONS IN THE OLYMPIC MOAS	2-6
TABLE 2.1-2: TOTAL MEWTS OPERATIONS IN THE OLYMPIC MOAS AND THE OKANOGAN AND ROOSEVELT MOAS	2-7
TABLE 3.0-1: RESOURCES ANALYZED IN THE ELECTRONIC WARFARE RANGE ENVIRONMENTAL ASSESSMENT	3.0-2
TABLE 3.1-1: RADIATION HAZARD MINIMUM SAFE SEPARATION DISTANCES PER THE E3 SAFETY REVIEWS	3.1-4
TABLE 3.2-1: OTHER FEDERAL AND STATE REGULATIONS ON BIOLOGICAL RESOURCES	3.2-3
TABLE 3.2-2: SUMMARY OF EFFECT DETERMINATIONS FOR ESA-LISTED SPECIES	. 3.2-30
TABLE 3.3-1: SOUND LEVELS OF SELECTED SOUND SOURCES AND ENVIRONMENTS	3.3-1
TABLE 3.3-2: TYPICAL CONSTRUCTION NOISE LEVELS	3.3-5
TABLE 3.4-1: ANNUAL BASELINE (2011) CRITERIA AND PRECURSOR AIR POLLUTANT EMISSIONS FOR THE OLYMPIC PENINSULA AI	ND
NORTH-CENTRAL WASHINGTON INTRASTATE AIR QUALITY CONTROL REGION 191	3.4-3
TABLE 3.4-2: ANNUAL CRITERIA AND PRECURSOR AIR POLLUTANT EMISSIONS UNDER ALTERNATIVE 1	3.4-5
TABLE 3.4-3: ANNUAL CRITERIA AND PRECURSOR AIR POLLUTANT EMISSIONS UNDER ALTERNATIVE 2	3.4-6
TABLE 5-1: SUMMARY OF ENVIRONMENTAL COMPLIANCE FOR THE PROPOSED ACTION	5-1
TABLE A-1: LIST OF SPECIES POTENTIALLY FOUND IN THE STUDY AREA.	A-1

LIST OF FIGURES

FIGURE 1.3-1: NORTHWEST TRAINING RANGE COMPLEX STUDY AREA	1-2
FIGURE 1.3-2: PROPOSED FIXED EMITTER SITE AT NAVAL STATION EVERETT ANNEX PACIFIC BEACH AND PROPOSED MOBILE EMITT	ER
SITES IN THE OLYMPIC MILITARY OPERATIONS AREA	1-3
FIGURE 1.3-3: PROPOSED MOBILE EMITTER SITES IN THE ROOSEVELT AND OKANOGAN MILITARY OPERATIONS AREAS	1-4
FIGURE 2.1-1: PROPOSED FIXED EMITTER LOCATION AND RENOVATIONS TO BUILDING 104 SITE	2-2
FIGURE 2.1-2: BUILDING 104 PROPOSED RENOVATIONS	2-3
FIGURE 2.1-3: CONCEPTUAL DRAWING OF MOBILE EMITTER TRUCK	2-5
FIGURE 2.1-4: OVERHEAD VIEW OF EMITTER SITE NUMBER 1	2-5
FIGURE 2.1-5: GROUND VIEW LOOKING WEST FROM EMITTER SITE NUMBER 1	2-5
FIGURE 3.1-1: A TOWER-MOUNTED EMITTER	. 3.1-2
FIGURE 3.1-2: A TYPE 1 RADIATION HAZARD SIGN	. 3.1-4
FIGURE 3.2-1: GRIZZLY BEAR RECOVERY AREA NEAR THE PROPOSED ACTION AREA	. 3.2-8
FIGURE 3.2-2: CANADA LYNX CRITICAL HABITAT NEAR THE PROPOSED ACTION AREA	3.2-10
FIGURE 3.2-3: CRITICAL HABITAT FOR THE WOODLAND CARIBOU IN THE STUDY AREA	3.2-12
FIGURE 3.2-4: GRAY WOLF OBSERVATIONS IN THE PROPOSED ACTION AREA	3.2-14
FIGURE 3.2-5: NORTHERN SPOTTED OWL CRITICAL HABITAT IN THE OLYMPIC PENINSULA	3.2-17
FIGURE 3.2-6: MARBLED MURRELET CRITICAL HABITAT AND NESTING HABITAT IN THE OLYMPIC PENINSULA	3.2-19
FIGURE 3.2-7: NORTHERN SPOTTED OWL AND MARBLED MURRELET CRITICAL HABITAT IN AND AROUND THE OKANOGAN A MOA	
	3.2-21
FIGURE 3.4-1: RECENT CARBON DIOXIDE GLOBAL TREND	. 3.4-4
FIGURE 3.5-1: EXAMPLE OF A FIXED EMITTER	. 3.5-2
FIGURE 3.5-2: NAVAL STATION EVERETT ANNEX PACIFIC BEACH	. 3.5-2
FIGURE 3.5-3: VISUAL SENSITIVE RECEPTORS – AREA 1 AND AREA 2	. 3.5-4
FIGURE 3.5-4: OVERHEAD PERSPECTIVE OF VIEWSHED FROM AREA 1	. 3.5-5
FIGURE 3.5-5: CORRESPONDING PANORAMIC GROUND-LEVEL VIEWSHED FROM AREA 1 WITH PROPOSED FIXED EMITTER SUPERIMI	POSED
	. 3.5-5
FIGURE 3.5-6: OVERHEAD PERSPECTIVE OF VIEWSHED FROM AREA 2	. 3.5-6
FIGURE 3.5-7: CORRESPONDING PANORAMIC GROUND-LEVEL VIEWSHED FROM AREA 2 WITH PROPOSED FIXED EMITTER SUPERIMI	POSED
	. 3.5-6

ACRONYMS AND ABBREVIATIONS

μm	micrometer(s)	MEWTS	Mobile Electronic Warfare
AGL	Above Ground Level		Training System
CAA	Clean Air Act	mi.	mile(s)
CEQ	Council on Environmental Quality	mi. ²	square mile(s)
C.F.R.	Code of Federal Regulations	MIIH	May Impact Individuals or Habitat
CHPPM	Center for Health Promotion	MOA	Military Operations Area
	and Preventive Medicine	MOU	Memorandum of Understanding
cm	centimeter(s)	MRES	Mobile Remote Emitter Simulator
CO	carbon monoxide	msl	mean sea level
dB	decibel(s)	n/a	not applicable
dBA	decibel(s), A-weighted	NAAQS	National Ambient Air Quality Standards
DNL	Day-Night Average Sound Level	NAS	Naval Air Station
DoD	Department of Defense	NASWI	Naval Air Station Whidbey Island
DOPAA	Description of Proposed Action and	Navy	United States Department of the Navy
	Alternatives	NE	No Effect
E	Endangered	NEPA	National Environmental Policy Act
E3	Electromagnetic Environmental Effects	NFMA	National Forest Management Act
EA (1)	Electronic Attack	NI	No Impact
EA (2)	Environmental Assessment	nm	nautical mile(s)
EIS	Environmental Impact Statement	NMFS	National Marine and Fisheries Service
EO	Executive Order	NO ₂	nitrogen dioxide
ES	Electronic Warfare Support	NO _x	nitrogen oxides
ESA	Endangered Species Act	NOAA	National Oceanic and Atmospheric
EW	Electronic Warfare		Administration
FONSI	Finding of No Significant Impact	NOI	Notice of Intent
FR	Federal Register	NS	Naval Station
FRS	Fleet Replacement Squadron	NWTRC	Northwest Training Range Complex
ft.	foot/feet	NWTT	Northwest Training and Testing
FTRC	Fallon Training Range Complex	O ₃	ozone
GHz	gigahertz	OEIS	Overseas Environmental Impact
HC	hydrocarbon		Statement
HERP	Hazards of Electromagnetic Radiation	OLF	Outlying Landing Field
	to Personnel	OPNAVIN	
Hr	hour(s)		Operations Instruction
Hz	hertz	Pb	lead
IEEE	Institute of Electrical and Electronics	PM	particulate matter
	Engineers	PM _{2.5}	particulate matter ≤ 2.5 μm
in.	inch(es)	PM ₁₀	particulate matter ≤ 10 µm
kg	kilogram(s)	PSD	Prevention of Significant Deterioration
km	kilometer(s)	SEL	Sound Exposure Level
km ²	square kilometer(s)	SIP	State Implementation Plan
kW	kilowatt(s)	SO ₂	sulfur dioxide
L _{eq}	Equivalent Sound Levels	SO _x	sulfur oxides
lb.	pound(s)	SOP	Standard Operating Procedure
m	meter(s)	Т	Threatened
MANLAA	May Affect, Not Likely to	TWTA	Traveling Wave Tube Amplifier
	Adversely Affect	UHF	ultra high frequency
MBTA	Migratory Bird Treaty Act	U.S.	United States
		U.S.C.	United States Code
		USEPA	United States Environmental Protection

	Agency		Natural Resources
USFS	United States Forest Service	WSDOT	Washington State Department
USFWS	United States Fish and Wildlife Service		of Transportation
W	Warning Area	yd.	yard(s)
WSDNR	Washington State Department of	Yr	Year

TABLE OF CONTENTS

1 PURPOSE OF AND NEED FOR PROPOSED ACTION1-1

1.1	INTRODUCTION	1-1
1.2	LOCATION AND DESCRIPTION OF THE ELECTRONIC WARFARE RANGE	1-1
1.3	PURPOSE OF AND NEED FOR THE PROPOSED ACTION	1-1
1.4	SCOPE AND CONTENT	1-5
1.5	ENVIRONMENTAL PLANNING PROCESS	1-6
1.5.1	NATIONAL ENVIRONMENTAL POLICY ACT REQUIREMENTS	
1.5.2	Additional Regulatory Considerations	
	DECISION TO BE MADE	
1.6	ORGANIZATION	1-7
1.7	RELATED ENVIRONMENTAL DOCUMENTS	1-7
1.8	PUBLIC INVOLVEMENT	1-8

LIST OF TABLES

TABLE 1.3-1: LOCATIONS OF PROPOSED MOBILE EMITTER SITES 1-5

LIST OF FIGURES

FIGURE 1.3-1: NORTHWEST TRAINING RANGE COMPLEX STUDY AREA	2
FIGURE 1.3-2: PROPOSED FIXED EMITTER SITE AT NAVAL STATION EVERETT ANNEX PACIFIC BEACH AND PROPOSED MOBILE EMITTER	
SITES IN THE OLYMPIC MILITARY OPERATIONS AREA	3
FIGURE 1.3-3: PROPOSED MOBILE EMITTER SITES IN THE ROOSEVELT AND OKANOGAN MILITARY OPERATIONS AREAS	4

This Page Intentionally Left Blank

1 PURPOSE OF AND NEED FOR PROPOSED ACTION

1.1 INTRODUCTION

This Environmental Assessment (EA) has been prepared by the United States (U.S.) Department of the Navy (Navy) in compliance with the National Environmental Policy Act (NEPA) of 1969 (42 U.S. Code [U.S.C.] §4321 et seq.); the Council on Environmental Quality (CEQ) Regulations for Implementing NEPA (Title 40 Code of Federal Regulations [C.F.R.] §§1500-1508); Navy Procedures for Implementing NEPA (32 C.F.R. 775); and Navy instructions and guidance.

This EA analyzes the potential impacts of actions associated with the installation and operation of an electronic warfare (EW) range in the state of Washington. In 2010, the Navy completed the Northwest Training Range Complex (NWTRC) Environmental Impact Statement (EIS)/Overseas EIS (OEIS), in which a number of ship, submarine, and aircraft activities that included EW training (referred to as Electronic Combat in the NWTRC EIS/OEIS) were analyzed (Figure 1.3-1). The NWTRC EIS and Record of Decision analyzed the concept of a fixed emitter placed on the Olympic Peninsula to enhance electronic combat training. As part of this analysis the training activities associated with this enhancement feature were analyzed. Therefore, this EA will limit its scope to five previously unanalyzed components of operating the proposed Pacific Northwest EW range: (1) the installation and operation of a Mission Control and Debrief Center at Naval Air Station Whidbey Island (NASWI); (2) the installation and operation of a fixed emitter at Naval Station Everett Annex Pacific Beach, Washington, to include renovations to building 104; (3) the installation and operation of communication equipment on an existing tower in the Olympic Military Operations Area (MOA) at Octopus Mountain; (4) the movement and operation of mobile EW emitters in the Olympic Peninsula on U.S. Forest Service (USFS) and Washington State Department of Natural Resources (WSDNR) lands; and (5) the movement and operation of mobile EW emitters on USFS lands within Okanogan and Roosevelt MOAs.

1.2 LOCATION AND DESCRIPTION OF THE ELECTRONIC WARFARE RANGE

The Pacific Northwest EW Range is located on Navy land and USFS and WSDNR logging roads in the Olympic Peninsula and north-central portion of Washington State. These land areas lie on the Olympic Peninsula beneath the assigned airspace of the Olympic MOAs (Figure 1.3-2 and Table 1.3-1). The movement and operation of the mobile EW emitters are the only proposed activities for use on USFS or WSDNR land. Additional mobile emitter sites are proposed in the Okanogan and Colville National Forests in north-central Washington State beneath the assigned airspace of the Okanogan and Roosevelt MOAs. Proposed emitter sites are indicated on Figure 1.3-2 and Figure 1.3-3 and listed in Table 1.3-1.

1.3 PURPOSE OF AND NEED FOR THE PROPOSED ACTION

The purpose of the Proposed Action is to sustain and enhance the level and type of EW training currently being conducted by assets using the NWTRC, to provide the ability to accommodate growth in future training requirements, and to maximize the ability of local units to achieve their training requirements on local ranges. The following identifies the EW training and needs that will be met by establishing the EW Range: (1) EA-18G and EA-6B Fleet Replacement Squadron (FRS) personnel and Fleet Squadron Personnel training requirements; (2) support of basic and intermediate EW training for all user requirements of the NWTRC, primarily the locally assigned air, surface, and subsurface units; (3) live training, augmented by virtual training; (4) support of unit EW certifications and sustainment level training; (5) maximization and balance of local unit quality of training with local unit quality of life; (6) reduction in costs of training by conducting more training locally; and (7) reduction in the use of fossil fuel consumption from transit to and from training sites outside the state of Washington.



Figure 1.3-1: Northwest Training Range Complex Study Area

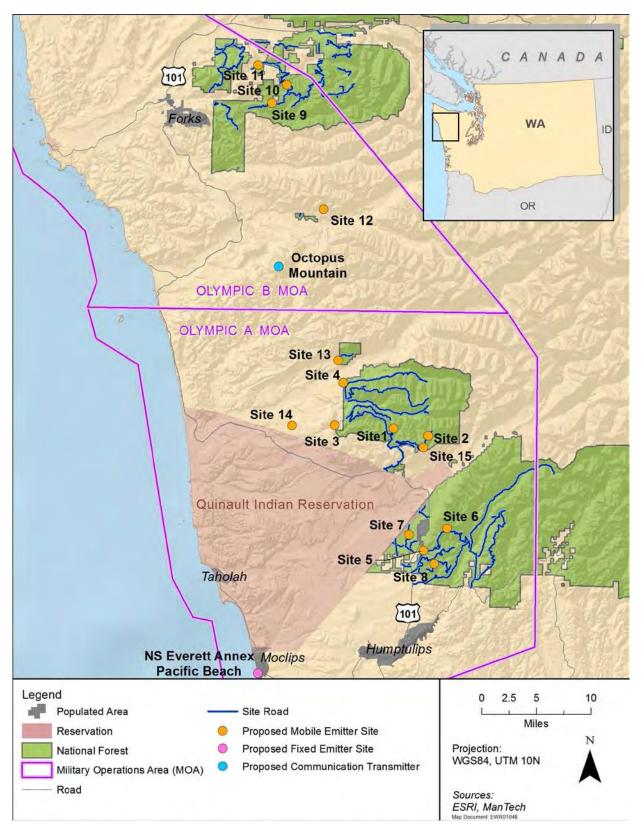


Figure 1.3-2: Proposed Fixed Emitter Site at Naval Station Everett Annex Pacific Beach and Proposed Mobile Emitter Sites in the Olympic Military Operations Area

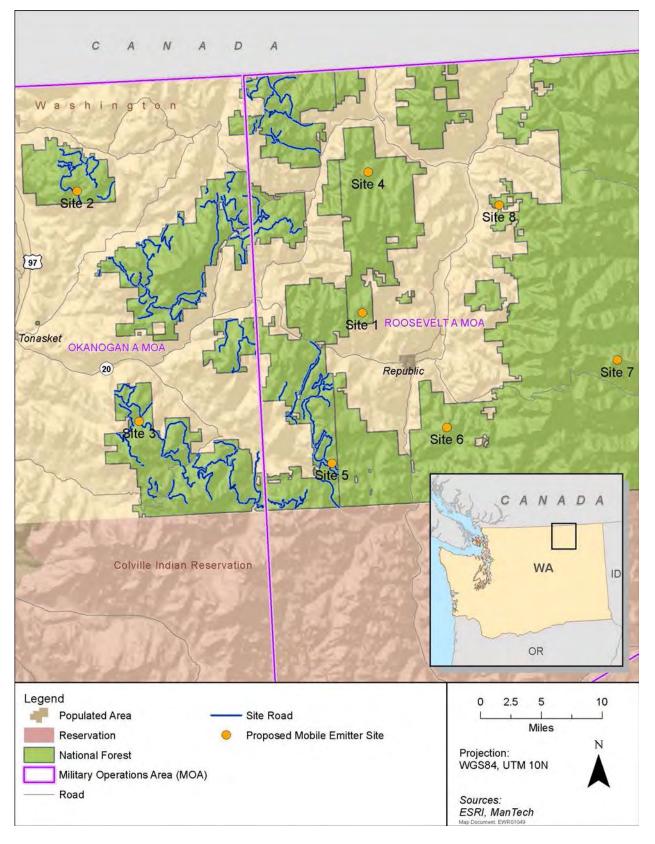


Figure 1.3-3: Proposed Mobile Emitter Sites in the Roosevelt and Okanogan Military Operations Areas

Emitter #	Latitude / Longitude	Specific Location	
Olympic A	MOA		
1	N 47°32'13.56" / W 123°56'51.18"	ONF Land located on NFS Rd NF-2140	
2	N 47°31'40.80" / W 123°52'47.50"	ONF Land located on NFS Rd NF-2190	
3	N 47°32'24.70" / W 123°03'46.45"	WSDNR Land approximately 464 Ft east of NF 2331	
4	N 47°35'49.80" / W 124°02'39.80"	ONF Land located on NFS Rd NF-011	
5	N 47°22'32.81" / W 123°53'12.87"	ONF Land located on NFS Rd NF-2258	
6	N 47°24'20.50" / W 123°50'27.08"	ONF Land located on NFS Rd NF-2258	
7	N 47°23'47.40" / W 123°54'52.80"	NF land on a pull off area on NFS Rd 2257	
8	N 47°21'30.10" / W 123°51'56.40"	NF land on a pull off area on NFS Rd 042	
13	N 47°37'34.90" / W 124°03'27.60"	On a pull off area at the intersection of NFS Rd 3000 and 015	
14	N 47°32'20.30" / W 124°08'45.80"	WSDNR land via NFS Rd 1000 on a pull off area	
15	N 47°30'44.80" / W 123°53'20.20"	ONF Land located on NFS Rd NF-2190	
Olympic B	MOA		
9	N 47°57'58.00" / W 124°11'41.70"	NF land on a pull off area at the intersection of NFS Rd 2923 and NFS Rd 025	
10	N 47°59'26.11" / W 124°09'59.78"	NF land on a pull off area on NFS Rd 2923	
11	N 48°00'57.54" / W 124°13'26.13"	NF land on a pull off area at the intersection of NFS Rd 060 and NFS Rd 065	
12	N 47°49'34.70" / W 124°05'24.40"	WSDNR land via DNR access road off of NFS Rd 005 on a pull off area	
Okanogan	MOA		
2	N 48°52'19.80" / W 119°18'40.00"	OKNF Land on a pull off area clear of trees from NFS Rd 3525.	
3	N 48°35'43.60" / W 119°13'11.80"	OKNF Land on pull off area on NFS Rd 3010	
Roosevelt	Roosevelt MOA		
1	N 48°42'25.27" / W 118°48'35.64"	CNF Land NFS Rd 780 in a pull off area.	
4	N 48°52'36.23" / W 118°47'12.37"	CNF Land NFS Rd 850 in a pull off area	
5	N 48°32'02.20" / W 118°52'45.60"	OKNF land on a pull off area from NFS Rd 020	
6	N 48°32'55.42" / W 118°41'00.08"	CNF land on pull off area from NFS Rd 800	
7	N 48°37'39.70" / W 118°23'28.00"	CNF land on pull off area on NFS Rd 467 from Graves Mountain Road	
8	N 48°48'07.52" / W 118°30'44.93"	CNF land on pull off area from NFS Rd 2160	

Note: All emitter sites are on existing National Forest roads, CNF = Colville National Forest, DNR = Department of Natural Resources, MOA = Military Operations Area, NF = National Forest, NFS = National Forest Service, ONF = Olympic National Forest, OKNF = Okanogan National Forest, Rd = Road, WSDNR = Washington State Department of Natural Resources

1.4 SCOPE AND CONTENT

This EA assesses the installation and operation of fixed and mobile EW emitters in the Olympic peninsula of Washington State and in north-central Washington State that could potentially impact the human environment. The range of alternatives includes the No Action and other reasonable courses of action. In this EA, the Navy analyzes direct, indirect, cumulative, short-term, long-term, irreversible, and irretrievable impacts. This EA also considers environmental protection measures implemented as part of the use of the emitters during the training activities for assessing environmental consequences. Chapter

3 (Affected Environment and Environmental Consequences) provides information on resources evaluated in this EA.

Resources evaluated in detail include public health and safety, biological resources, noise, air quality, and visual resources.

1.5 ENVIRONMENTAL PLANNING PROCESS

Federal agencies are required to examine the environmental impacts of their proposed actions within the United States and its territories. As defined by CEQ §1508.9, an EA is a concise public document that briefly serves to (1) provide sufficient evidence and analysis for determining whether to prepare an EIS or a finding of no significant impact (FONSI), (2) aid an agency's compliance with the act when no EIS is necessary, and (3) facilitate preparation of a EIS when one is necessary.

In addition, an EA shall include brief discussions of (1) need for the proposal, (2) alternatives as required by Section 102(2)(E) of NEPA (42 U.S.C. §4332), (3) environmental impacts of the proposed action and alternatives, and (4) listing of agencies and persons consulted. The Navy undertakes environmental planning for major Navy actions in accordance with applicable laws, regulations, and executive orders (EOs).

1.5.1 NATIONAL ENVIRONMENTAL POLICY ACT REQUIREMENTS

The Navy undertakes environmental planning for major Navy actions in accordance with applicable laws, regulations, and executive orders (EOs). The NEPA requires federal agencies to examine the environmental impacts of their proposed actions within the United States and its territories. The NEPA provides a framework for deliberate, informed decisions regarding the proposed action and is initiated when an agency identifies a requirement and an action is proposed.

If the environmental impacts of the proposed action are uncertain, then an EA is initiated for developing the scope of issues related to the proposed action. In accordance with CEQ regulations found at 40 C.F.R. §1508.9, an EA is a concise public document that provides sufficient evidence and analysis to the decision maker for determining whether to prepare an environmental impact statement (EIS) or a Finding of No Significant Impact (FONSI). Further, an EA is the agency's compliance with the act when no EIS is necessary, and facilitates preparation of an EIS when one is necessary.

The NEPA process involves coordination with agencies and the public to the extent practicable in development of an EA to assess potential impacts of the proposed action and alternatives on the environment. After the Draft EA is made available to the public for review, the Navy decision-maker will evaluate the evidence and analysis contained within the Final EA and will either (1) prepare a FONSI and issue a Notice of Availability (posted on the Navy's website or published in local newspapers) or (2) make the determination that an EIS needs to be prepared to fully evaluate the impacts of the Proposed Action. The EA process under NEPA concludes with either the FONSI or the determination to proceed to preparation of an EIS.

1.5.2 ADDITIONAL REGULATORY CONSIDERATIONS

The Navy must comply with all applicable federal environmental laws, regulations, and EOs, including, but not limited to, those listed below. Further information can be found in Chapter 5, Other Considerations. Environmental considerations include (among other applicable laws and regulations):

- Bald and Golden Eagle Protection Act of 1940
- Clean Air Act (CAA)
- Endangered Species Act (ESA)
- EO 12898, Federal Actions to Address Environmental Justice in Minority Populations and Low-Income Populations
- EO 13045, Environmental Health and Safety Risks to Children
- EO 13175, Consultation and Coordination with Indian Tribal Governments
- Federal Water Pollution Control Act (Clean Water Act)
- Magnuson-Stevens Fishery Conservation and Management Act for Essential Fish Habitat
- Marine Mammal Protection Act
- Migratory Bird Treaty Act (MBTA)
- National Historic Preservation Act
- Rivers and Harbors Act

1.5.3 DECISION TO BE MADE

The Navy is the action proponent and the lead agency for preparation of this EA. The Navy is coordinating with the USFS and the WSDNR in support of this EA.

The Navy's decision to be made, after a review of the analysis presented in this EA, will be whether to issue a FONSI for the selected alternative or to proceed with development of an EIS. Upon FONSI of the EA and acceptance by the USFS and WSDNR, a road permit will be issued to the Navy that allows road access to the logging roads and sites identified in the EA, in accordance with the Special Use Permit, as indicated by the Master Agreement with the Department of Defense (DoD) on activities of this kind. Preparation of an EIS will only be required if it is necessary to further quantify and detail potentially significant impacts resulting from implementation of the Proposed Action.

1.6 ORGANIZATION

To meet the need for decision-making, this EA is organized as follows:

- Chapter 1 describes the purpose of and need for the Proposed Action
- Chapter 2 describes the Proposed Action, alternatives considered but eliminated in the EA, and alternatives to be carried forward for analysis in the EA (including the preferred alternative)
- Chapter 3 describes the existing conditions of the affected environment and analyzes the potential impacts of the training activities in each alternative
- Chapter 4 describes the analysis of cumulative impacts, which are the impacts of the Proposed Action when added to past, present, and reasonably foreseeable future actions
- Chapter 5 describes other considerations required by NEPA and describes how the Navy complies with other federal, state, and local plans, policies, and regulations
- Chapter 6 includes a list of preparers and agencies and persons consulted
- Chapter 7 includes references used in the EA
- Appendices provide supporting information and agency coordination

1.7 RELATED ENVIRONMENTAL DOCUMENTS

In accordance with CEQ regulations for implementing NEPA, the following relevant material to the Proposed Action is being incorporated by reference, with the intent of reducing the size of the document. The following documents relate to the proposed Navy training activities and may be referenced in this EA, as appropriate:

- Final Supplemental Environmental Impact Statement for Introduction of the P8-A Multi-Mission Maritime Aircraft in the U.S. Navy Fleet in Florida, Washington and Hawaii (U.S. Department of the Navy 2014)
- Final Environmental Assessment for the Transition of Expeditionary EA-6B Prowler Squadrons to EA-18G Growler at Naval Air Station Whidbey Island, Oak Harbor, Washington (U.S. Department of the Navy 2012)
- *Final Northwest Training Range Complex Environmental Impact Statement* (U.S. Department of the Navy 2010)
- Biological Opinion for U.S. Pacific Fleet Northwest Training Range Complex in the Northern Pacific Coastal Waters off the States of Washington, Oregon, and California and Activities in Puget Sound and Airspace over the State of Washington, USA. Lacey, WA: Washington Fish and Wildlife Office (U.S. Fish and Wildlife Service 2010).
- Final Environmental Impact Statement for the Introduction of the P-8A Multi-Mission Maritime Aircraft into the U.S. Navy Fleet (U.S. Department of the Navy 2008)
- Final Environmental Assessment for Replacement of EA-6B Aircraft with EA- 18G Aircraft at Naval Air Station Whidbey Island, Washington (U.S. Department of the Navy 2005)
- Standards and Guidelines for Management of Habitat for Late-Successional and Old-Growth Forest-Related Species within the Range of the Northern Spotted Owl. (Northwest Forest Plan). (U.S. Department of Agriculture 1994)
- Land and Resource Management Plan for the Olympic National Forest, Pacific Northwest Region (U.S. Department of Agriculture 1990)
- Okanogan National Forest Land and Resource Management Plan (U.S. Department of Agriculture 1989)
- Land and Resource Management Plan, Wenatchee National Forest (U.S. Department of Agriculture 1989)
- Land and Resource Management Plan, Colville National Forest (U.S. Department of Agriculture 1988)

1.8 PUBLIC INVOLVEMENT

CEQ regulations (40 CFR 1506.6) direct agencies to involve the public in preparing and implementing their NEPA procedures. The Navy circulated the Draft EA for public review from August 01, 2014 to August 15, 2014. Display advertisement announcing the availability of the Draft EA and providing information on the public review and comment period were published in local and regional newspapers. Additional public notices included a postcard mailer, which was distributed to various elected officials, government agencies, federally recognized tribes, nongovernmental organizations, and the public within the Study Area. Finally, an informational flier was mailed to select locations for public viewing. No comments were received on the Draft EA.

After evaluating this Final EA, the designated official shall decide whether a FONSI is appropriate or whether the Proposed Action would generate significant impacts requiring preparation of an EIS.

TABLE OF CONTENTS

2.1	DESCRIPTION OF THE PROPOSED ACTION	
2.1.1	GENERAL CONCEPT OF OPERATIONS FOR THE PROPOSED ACTION	2-1
2.1.2	DESCRIPTION OF ELECTRONIC WARFARE	2-7
2.1.3	TRAINING ACTIVITIES ASSOCIATED WITH THE ELECTRONIC WARFARE RANGE	2-8
2.2	ALTERNATIVES TO THE PROPOSED ACTION	2-8
2.2.1	ALTERNATIVES SELECTION CRITERIA	2-8
2.2.2	ALTERNATIVES ELIMINATED FROM FURTHER CONSIDERATION	2-9
2.2.3	Alternatives Considered	2-10

LIST OF TABLES

TABLE 2.1-1: TOTAL MEWTS OPERATIONS IN THE OLYMPIC MOAS	2-6
TABLE 2.1-2: TOTAL MEWTS OPERATIONS IN THE OLYMPIC MOAS AND THE OKANOGAN AND ROOSEVELT MOAS	2-7

LIST OF FIGURES

FIGURE 2.1-1: PROPOSED FIXED EMITTER LOCATION AND RENOVATIONS TO BUILDING 104 SITE	2-2
FIGURE 2.1-2: BUILDING 104 PROPOSED RENOVATIONS	2-3
FIGURE 2.1-3: CONCEPTUAL DRAWING OF MOBILE EMITTER TRUCK	2-5
FIGURE 2.1-4: OVERHEAD VIEW OF EMITTER SITE NUMBER 1	2-5
FIGURE 2.1-5: GROUND VIEW LOOKING WEST FROM EMITTER SITE NUMBER 1	2-5

This Page Intentionally Left Blank

2 DESCRIPTION OF PROPOSED ACTION AND ALTERNATIVES

This chapter is divided into two major subsections: Section 2.1 (Description of the Proposed Action) provides a detailed description of the Proposed Action, and Section 2.2 (Alternatives to the Proposed Action) describes alternatives to the Proposed Action.

2.1 DESCRIPTION OF THE PROPOSED ACTION

The Proposed Action consists of the installation and operation of an Electronic Warfare (EW) Range, which includes the following activities:

- (1) Installation and operation of a Mission Control and Debrief Center at Naval Air Station Whidbey Island (NASWI)
- (2) Installation and operation of a fixed emitter (Mobile Remote Emitter Simulator [MRES]) at the NS Everett Annex Pacific Beach, Washington (Figure 1-2), to include renovation of Building 104 at NS Everett Annex Pacific Beach
- (3) Installation and operation of communication equipment on an existing tower in the Olympic MOA at Octopus Mountain (Figure 1-2)
- (4) Operation of Mobile Electronic Warfare Training System (MEWTS) mobile emitters in the Olympic Peninsula on USFS and Washington State Department of Natural Resources (WSDNR) lands to facilitate training in the Olympic MOA and Warning Area (W)-237 (Figure 1-2 and Table 1-1)
- (5) Operation of MEWTS mobile emitters on USFS lands to facilitate training within Okanogan and Roosevelt MOAs (Figure 1-3 and Table 1-1)

2.1.1 GENERAL CONCEPT OF OPERATIONS FOR THE PROPOSED ACTION

2.1.1.1 Installation and Operation of a Mission Control and Debrief Center at Naval Air Station Whidbey Island

To facilitate EW training, mission control and debriefing would take place within the EW Training Building (Building 2593) located on NASWI. Internal modifications to Building 2593, Room 102, will be made to support additional equipment, mission control functions, and two mission debriefing rooms. Additionally, Communications Building 135 and an associated tower would be adapted to support enhanced communications equipment and radio antennas. Additional fiber cable and data networking infrastructure would be installed using existing conduit connecting Communications Building 135, Telephone Exchange Building 975, Aircraft System Training Building 976, Aircraft Operations Building 385, and EW Training Building 2593.

2.1.1.2 Installation and Operation of a Fixed Emitter at Naval Station Everett Annex Pacific Beach, Washington

To facilitate EW training, construction of a permanent tower south of Building 104 (Figure 2.1-1) is required to support a fixed emitter (MRES) at NS Everett Annex Pacific Beach (similar to that shown in Figure 3.1-3). The 40-foot (ft.) tower and fixed emitter would have a total height of about 66 ft. above ground level on a Navy-operated, controlled, and owned site, to which the general public does not have access. The MRES is capable of generating an electromagnetic wave at frequencies ranging from 2 to 18 gigahertz (GHz). It can emit up to 64 simultaneous signals and can transmit in pulses or a continuous wave. The MRES site is fenced for security purposes to restrict public access, and the emitter's height is designed to further reduce any potential safety issues or hazards. Additionally, warning signs specific to the tower-mounted emitter would be posted for Building 104, which already has a secured, fenced area

with warning signs that exclude unauthorized personnel and the public. Furthermore, during training evolutions, the Navy would ensure that all necessary safety precautions and standard operating procedures would be followed to further minimize the risk to the public. All Navy personnel and trainees would be required to follow the specific safety precautions identified in Office of the Chief of Naval Operations Instruction (OPNAVINST) 5100.23 Series and any applicable site-specific range regulations.

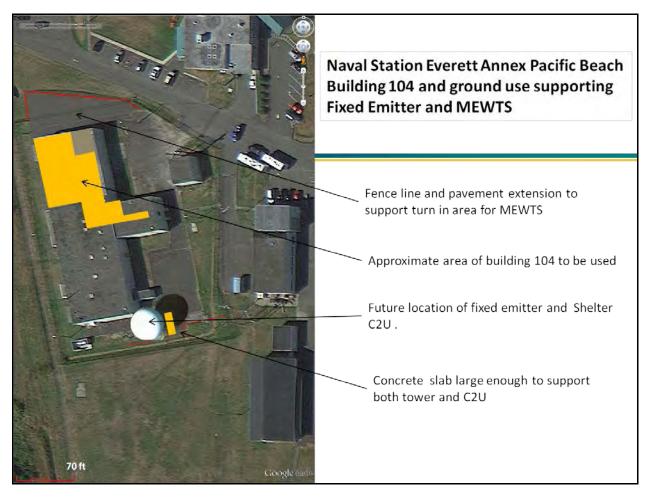


Figure 2.1-1: Proposed Fixed Emitter Location and Renovations to Building 104 Site

To support EW training, demolition and renovations are anticipated to be completed on Building 104 at the Annex to accommodate the MRES, back-up generator, and personnel work stations (Figure 2.1-2). These renovations are mostly to the interior of the building, with the exception of the installation of the MRES tower and the back-up generator. All renovation would be completed utilizing typical construction equipment.

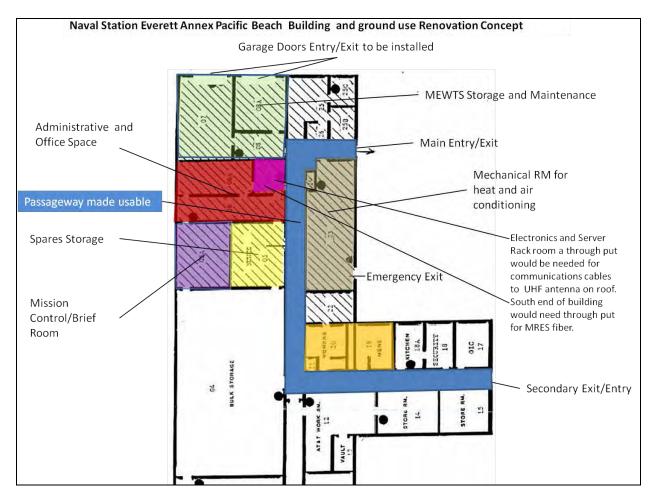


Figure 2.1-2: Building 104 Proposed Renovations

2.1.1.3 Installation and Operation of Communication Equipment on an Existing Tower in the Olympic MOAs at Octopus Mountain

To support EW training, a communications transmitter at Octopus Mountain would be installed and operated on a preexisting tower, which was constructed to avoid becoming a nesting or perching habitat for birds. The communications transmitter at Octopus Mountain will house ultra high frequency (UHF) radios that will enable voice communications between aircraft operating in the Olympic MOAs and in Warning Area (W)-237, the MEWTS, and the Annex through the wide area network system of the communications plan. The communications transmitter will also enable offshore UHF communication with surface ships, in a limited line-of-site fashion, operating on the water in W-237. The communications transmitter at Octopus Mountain is fenced for security purposes, to restrict public access.

2.1.1.4 Operation of MEWTS Mobile Emitters in the Olympic Peninsula on USFS and WSDNR Lands to Facilitate Training in the Olympic MOAs and W-237

Three¹ MEWTS mobile emitter trucks (utility trucks modified with emitter enclosures [Figure 2.1-3]) would be used in the Olympic Peninsula. On a typical training day, the mobile emitter trucks would depart from NS Everett Annex Pacific Beach and drive on existing roads to one of the 15 pre-selected training sites (Table 1-1) within the Olympic MOAs to set up for the day's activities. Once at the site, the trucks would pull off the road utilizing the "pull-outs" or turnarounds that already exist at the pre-selected training sites, park, and shut down their engines. The existing pull-outs and turnarounds have already been cleared (harvested), or have natural open areas that would allow emitter use to the west/northwest in the Olympic National Forest and would not cause an obstruction for other vehicles or ground disturbance. Furthermore, these sites have been preselected because, in general, they are on a cliff or ridgeline and/or currently provide an open area to the west of the pull-out that enables the mobile emitter a clear line of sight to the west. (See Figure 2.1-4 and Figure 2.1-5 for a typical example of a mobile emitter site).

While in transit to each site, the emitter itself will be stowed (non-operational). If the MEWTS crews encounter roads that are undrivable, due to snow, washout, or any other blockage, they will either proceed to an alternate training site not affected by these conditions or cancel the training evolution. Likewise, should the crews come upon a training site that is occupied (by either individuals or animals), they would relocate to an alternate site of the 15 pre-selected sites. Once at the designated training location, but prior to commencing a training activity, the MEWTS crews will set up the safety zones, as applicable, to include warning tape and removable "Electromagnetic Radiation Hazard" signage, which would warn people to not linger inside the taped area.

When the supported aircraft are on-station (either airborne in W-237 or in the Olympic MOAs) the crew within the mobile emitter will energize the emitter in accordance with the training scenario. The emitter may be energized for short periods of time throughout the training activity or continuously throughout the entire time the aircraft is airborne, depending upon the training scenario. One crew member will be charged with observing the general training site from inside the vehicle while the emitter is in operation for the presence of individuals or animals. Should an individual/individuals or animals loiter in the area while a training event is occurring, the mobile emitter crews will cease the training (de-energize the emitter) and wait until the area is clear before resuming training. If need be, they will relocate to another pre-selected training site. After completion of the training event, the mobile emitters used in the Olympic MOA would relocate to the next training site or return to NS Everett Annex Pacific Beach if there are no additional training evolutions scheduled for the day. MEWTS vehicles will not remain parked at training sites overnight.

¹ A typical training scenario would utilize two mobile emitters in the Olympic MOAs. However, there may be times when a training scenario requires all three mobile emitters being used simultaneously.



Figure 2.1-3: Conceptual Drawing of Mobile Emitter Truck



Figure 2.1-4: Overhead View of Emitter Site Number 1



Figure 2.1-5: Ground View Looking West from Emitter Site Number 1

On average, there are 260 flying days a year available to Fleet, Fleet Replacement Squadron, and other users (EA-18G, EA-6B, P-3, EP-3, P-8, and transient aircraft) in the Pacific Northwest Operating Areas. Training forecasts from these users show that on an average flying day, the mobile emitters would need to support 11.152 events a day, for a total of approximately 2,900 training events a year. To support 11.152 events a day, the MEWTS would be required to operate anywhere from 8 to 16 hours a day (for planning and analysis purposes, an average of 12 hours a day is being used). During those 12 hours, it is estimated that each emitter will be in use about 45 minutes out of every hour. This equates to a total of 9 hours a day of emitter use for each mobile emitter. For planning and analysis purposes, over the course of a year, each mobile emitter would be driven out to one of the 15 sites in the Olympic MOAs approximately 260 times. Table 2.1-1 illustrates the activities associated with the operation of the MEWTS mobile emitters in the Olympic Peninsula on USFS and WSDNR lands to facilitate training in the Olympic MOAs and W-237.

MEWTS Operations in the Olympic MOAs												
# of		rips driv eparate per:		Total average # of events supported per:			Total duration of a training activity (in Hr) per:			Total Hrs of actual emitter use (average of 45 minutes per Hr)		
Mobile Emitters	Day	# of Fly Days	Yr	Day	# of Fly Days	Yr	Day	# of Fly Days	Yr	Day	# of Fly Days	Yr
1	1	260	260	11.152	260	2,900	12	260	3,120	9	260	2,340
Total ¹	3	260	780	11.152	260	2,900	36	260	9,360	27	260	7,020

¹ Total represents maximum deployment of MEWTS (three MEWTS in the Olympic MOAs).

Notes: # = Number, Hr = Hour(s), MEWTS = Mobile Electronic Warfare Training System, MOA = Military Operations Area, Yr = Year

The crews that will be operating the MEWTS mobile emitters will receive specialized training, to include safe equipment (vehicle, generator, and emitter) handling and operations, as well as cultural and environmental resources awareness training. All equipment used by military units in the Study Area, including vehicles, generators, and emitters are, and would continue to be, properly maintained in accordance with applicable Navy requirements. Additionally, all operating equipment meets, and would continue to meet, federal and state emission standards, where applicable. The proposed demolition and renovations to Building 104, as described in Section 2.1.1.2, would also support the MEWTS mobile emitter training, mobile emitters staging and storage, and personnel work stations.

2.1.1.5 Operation of MEWTS Mobile Emitters on USFS Lands to Facilitate Training within Okanogan and Roosevelt MOAs

Similar to the description in Section 2.1.1.4, up to three (but typically two) additional MEWTS mobile emitter trucks would be used on USFS lands within the Okanogan and Roosevelt MOAs. On a typical training day, the mobile emitter trucks would depart from either NASWI or various forward deployed locations² in eastern Washington state, as necessary to cover training requirements. Similar to the

² Forward deployed locations include towns around the sites located under the Okanogan and Roosevelt MOAs. At the conclusion of a day's training events, emitter crews would drive to and stay the night at a local hotel and then depart the following morning to that day's training location(s).

description above, MEWTS crews would drive on existing roads to one of the eight pre-selected training sites (Table 1-1) within the Okanogan and Roosevelt MOAs to set up for the day's activities. Once at the site, the trucks would pull off the road utilizing the "pull-outs" or turnarounds that already exist at the pre-selected training sites, park, and shut down their engines. The existing pull-outs and turnarounds have already been cleared (harvested), or have natural open areas that would allow emitter use to the west/southwest in the Okanogan and Colville National Forest and would not cause an obstruction for other vehicles or ground disturbance. Transit to and from the training site, establishment of a safety zone, and operations during training activities would all be conducted in the same manner as that described for the MEWTS mobile emitters operating in the Olympic MOA. After completion of the training activities, the mobile emitters used in the Okanogan and Roosevelt MOAs would return to NASWI or their forward deployment location. Table 2.1-2 illustrates the activities associated with the operation of MEWTS mobile emitters on USFS land to facilitate training within the Okanogan and Roosevelt MOAs, as well as those activities associated with the operation of MEWTS mobile emitters in the Olympic Peninsula on USFS and WSDNR lands to facilitate training in the Olympic MOAs and W-237.

MEWTS Operations in the Olympic MOAs and the Okanogan and Roosevelt MOAs												
# of	# of trips driven to a separate site per:			Total average # of events supported per:			Total duration of a training activity (in Hr) per:			Total Hr of actual emitter use (average of 45 minutes per Hr)		
Mobile Emitters	Day	# of Fly Days	Yr	Day	# of Fly Days	Yr	Day	# of Fly Days	Yr	Day	# of Fly Days	Yr
Olympic MOAs												
1	1	260	260	11.152	260	2,900	12	260	3,120	9	260	2,340
Subtotal	3	260	780	11.152	260	2,900	36	260	9,360	27	260	7,020
Okanogan and Roosevelt MOAs												
1	1	260	260	8.077	260	2,100	12	260	3,120	9	260	2,340
Subtotal	3	260	780	8.077	260	2,100	36	260	9,360	27	260	7,020
Grand Total ¹	6	260	1,560	19.222	260	5,000	72	260	18,720	54	520	14,040

¹ Grand Total represents maximum deployment of MEWTS (three MEWTS in the Olympic MOAs and three MEWTS in the Okanogan and Roosevelt MOAs).

Notes: # = Number, Hr = Hour(s), MEWTS = Mobile Electronic Warfare Training System, MOA = Military Operations Area, Yr = Year

2.1.2 DESCRIPTION OF ELECTRONIC WARFARE

Electronic warfare is any military action involving the use of electromagnetic and directed energy to control the electromagnetic spectrum or to attack the enemy. The purpose of EW is to deny the opponent the advantage of, and ensure unimpeded access to, the electromagnetic spectrum—the range of all possible frequencies of electromagnetic radiation (i.e., electromagnetic energy) for use in such applications as communication systems, navigation systems, and defense-related systems and components (Joint Publication 3-13.1, Electronic Warfare, 08 February 2012). An EW Range is a collection of resources across a large geographic area where EW training can be facilitated.

The activities of the Proposed Action center on two divisions of EW, known as electronic warfare support (ES) and electronic attack (EA). Sailors aboard Navy ships, submarines, and aircraft conduct ES

and EA training as they search for, intercept, identify, and locate or localize sources of intentional and unintentional radiated electromagnetic energy for the purpose of immediate threat recognition, targeting, planning, and conduct of future operations.

Effective EW training requires sources of electromagnetic energy that simulate systems operated by enemy combatants. Each of these threat systems (typically search or targeting radar systems) transmits energy within identifiable and recognizable parameters (e.g., frequency). These parameters can be simulated by EW emitters such as those proposed above.

To train Sailors in locating the source, it is important that the EW emitters have some degree of mobility in order to present a cross threat axis training picture. For that reason, mobile EW emitters are required and are included in the Proposed Action. The emitters will be frequently relocated among the selected sites, challenging crews in determining the emitter's location.

2.1.3 TRAINING ACTIVITIES ASSOCIATED WITH THE ELECTRONIC WARFARE RANGE

The Pacific Northwest is home to Navy ships, submarines, and aircraft that have a significant EW training requirement. Electronic warfare is the primary mission area of EA-18G, EA-6B, and EP-3 aircraft stationed at NASWI. In addition, P-3 and P-8 aircraft stationed at NASWI and ships and submarines based in Puget Sound all have EW training requirements as secondary mission areas. As a result of these training requirements, thousands of EW training missions are conducted outside of the NWTRC at other Department of Defense (DoD) ranges that are capable of supporting EW training. Conducting these training missions outside of the NWTRC increases the Sailors' time away from home, and associated costs to the government. The addition of the Pacific Northwest EW Range will reduce the time away from home, and associated costs to the government.

All of the EW training activities and locations that would be associated with the implementation of the Pacific Northwest EW Range were analyzed in the NWTRC EIS/OEIS. The NWTRC EIS/OEIS has an October 2010 Record of Decision that approved an alternative that included EW training activities associated with the establishment of a fixed emitter in the Pacific Beach area. Current training levels in the Olympic MOAs and W-237 will remain the same as per the NWTRC EIS/OEIS, and any changes to the type or tempo of training conducted in the Olympic MOAs and W-237 will be addressed in the Northwest Training and Testing (NWTT) EIS/OEIS. The Navy is not projecting an increase in EW training activities for the Okanogan or Roosevelt MOAs at this time, as flight numbers and aircraft training remain the same. However, this EA is addressing the operation of the MEWTS to support the existing simulated EW training already occurring in the Okanogan or Roosevelt MOAs.

2.2 ALTERNATIVES TO THE PROPOSED ACTION

Alternatives to the Proposed Action must be considered in accordance with NEPA and CEQ regulations for implementing NEPA. The following section provides the evaluation screening criteria used to identify a reasonable range of alternatives.

2.2.1 ALTERNATIVES SELECTION CRITERIA

Each of the alternatives must be feasible, acceptable, and suitable. Reasonable alternatives include those that are practical or feasible from the technical and economic standpoint. Additional considerations for minimizing impacts to environmental resources were taken into consideration when selecting potential sites, including utilizing existing structures and USFS and WSDNR roads.

Alternative sites for the Pacific Northwest EW Range were evaluated based on their ability to meet all of the following selection criteria.

- The site must provide suitable terrain and be adequate in size
- The site must be within a range complex with adequate airspace
- The site must provide suitable electronic transmission capability (lack of electronic spectrum interference and an area relatively clear of trees to the west of the site)
- The site must provide adequate security (for stationary sites)
- The site must have adequate facilities and infrastructure (for stationary sites)
- The site must be federally or state controlled or available for long-term private lease (for stationary sites)
- The site must have scheduling flexibility for use 24 hours a day, 365 days a year

2.2.2 ALTERNATIVES ELIMINATED FROM FURTHER CONSIDERATION

2.2.2.1 Alternative Sites for Electronic Warfare Training Activities

An alternative location for EW training activities was considered at the Fallon Training Range Complex (FTRC). However, this site was eliminated from subsequent consideration because it failed to adequately meet several of the selection criteria. Specifically, the FTRC is burdened with scheduling conflicts, training at the FTRC would require extended time away from the local home base for local aviation units, training conducted away from the local range complex would incur high costs, and the FTRC would not meet unit-level training needs of the locally assigned NWTRC surface and submarine assets due to the distance from NWTRC and inland position.

2.2.2.2 Alternative Locations for Additional Fixed Emitters in the Olympic Peninsula

The installation and use of additional fixed emitters in the Olympic Peninsula was considered as an alternative. However, these additional locations failed to sufficiently meet the selection criteria for safety and this alternative was eliminated from subsequent consideration.

2.2.2.3 Alternative Locations for Communication Towers in the Olympic Peninsula

An alternative site at Kalaloch was identified as a potential location for a communication and data link capabilities site in the Olympic Peninsula. However, this site was eliminated from subsequent consideration because it failed to sufficiently meet the selection criteria for adequate security, required significant infrastructure upgrades, and presented spectrum challenges not present at the other location (Octopus Mountain).

2.2.2.4 Installation of Fixed Emitters in the Okanogan and Roosevelt Military Operations Areas

The installation of fixed emitters in the Okanogan and Roosevelt MOAs were identified as a potential alternative. However, there was a lack of Navy-owned land to support the installation of fixed emitters. Additionally, training requirements did not require a fixed emitter in this location at this time. Therefore, this alternative was eliminated from subsequent consideration because it failed to adequately meet several of the selection criteria.

2.2.2.5 Installation of a New Facility at Naval Station Everett Annex Pacific Beach, Washington

The complete demolition of Building 104 and the installation of a new facility at NS Everett Annex Pacific Beach were identified as a potential alternative. However, it was determined that Building 104 could

adequately meet training requirements with some minor alterations. Therefore, this alternative was eliminated from subsequent consideration.

2.2.3 ALTERNATIVES CONSIDERED

As required by NEPA, alternatives to the Proposed Action must be considered. However, only those alternatives determined to be reasonable relative to their ability to fulfill the purpose of and need for the Proposed Action will be analyzed in this EA. Three alternatives to the Proposed Action have been carried forward for analysis in this EA, the No Action Alternative, Alternative 1, and Alternative 2. The Proposed Action is discussed in detail in Section 2.1 (Description of the Proposed Action). The alternatives to the Proposed Action meet all criteria as outlined in Section 2.2.1 (Alternatives Selection Criteria). Implementation of the Proposed Action would allow for more enhanced EW training than is currently offered within the existing NWTRC boundary, would minimize impacts on resources (such as fossil fuels), and would accommodate anticipated future training requirements.

2.2.3.1 No Action Alternative

Under the No Action Alternative, very limited EW training, without the enhanced capability of fixed and mobile emitters, would continue to be conducted in the NWTRC and intermediate-level EW training for certification would continue to occur at the Mountain Home Air Force Base approximately 400 nautical miles (nm) southeast of NASWI.

2.2.3.2 Alternative 1

Under Alternative 1, existing NASWI facilities would be modified, and the fixed emitter site at NS Everett Annex Pacific Beach, the communications transmitter at Octopus Mountain, and the mobile emitter sites in the Olympic MOA would all be emplaced and operated as described in Sections 2.1.1.1, 2.1.1.2, 2.1.1.4, and 2.1.1.4 respectively. Additionally, modifications would be made to Building 104 to house the vehicles with the MEWTS mobile emitters.

2.2.3.3 Alternative 2

Under Alternative 2, all of the installations and activities covered under Alternative 1 would occur as described in Sections 2.1.1.1, 2.1.1.2, 2.1.1.3, and 2.1.1.4. In addition, mobile emitters would operate in the Roosevelt and Okanogan MOAs as described in Section 2.1.1.5.

TABLE OF CONTENTS

<u>3</u>	AFFECTED ENVIRONMENT AND ENVIRONMENTAL CONSEQUENCES	<u>.3-</u> 2	1
----------	---	--------------	---

3.0	INTRODUCTION	3.0-1
3.0.1	RESOURCES EVALUATED	3.0-1

LIST OF TABLES

LIST OF FIGURES

There are no figures in this section.

This Page Intentionally Left Blank

3 AFFECTED ENVIRONMENT AND ENVIRONMENTAL CONSEQUENCES

3.0 INTRODUCTION

This EA focuses on potential environmental impacts associated with the installation and operation of the proposed Pacific Northwest EW range: (1) the installation and operation of a Mission Control and Debrief Center in an existing facility at NASWI; (2) the installation and operation of a permanent (fixed) EW emitter at NS Everett Annex Pacific Beach, to include the renovation of Building 104 at NS Everett Annex Pacific Beach; (3) the installation and operation of communication equipment on an existing tower in the Olympic MOA at Octopus Mountain; (4) the movement and operation of mobile EW emitters in the Olympic Peninsula on USFS and WSDNR lands; and (5) the movement and operation of mobile emitters on USFS lands within Okanogan and Roosevelt MOAs. The types of training and training activities associated with EW will remain the same as those assessed in the NWTRC EIS/OEIS and are not proposed to change. In other words, the Proposed Action does not propose training activities that differ in scope, nature, or location from those analyzed in the 2010 NWTRC EIS/OEIS.

3.0.1 RESOURCES EVALUATED

This chapter describes relevant existing environmental conditions for resources potentially affected by the Proposed Action as described in Chapter 2 (Description of Proposed Action and Alternatives). A number of resource areas and potential impacts were considered for evaluation at the outset of the process. However, consistent with the NEPA, CEQ regulations, and Navy procedures for implementing NEPA, the description of the affected environment focuses only on those resources potentially subject to impacts. As such, certain resource areas were eliminated from detailed study within the EA because research revealed that the Proposed Action is unlikely to have any potential environmental impacts on these resources, or that impacts would be negligible. The following resources were not evaluated in this EA:

- Geology
- Water Resources
- Land Use
- Cultural Resources
- Transportation
- Socioeconomics
- Environmental Justice and Protection of Children

Subsequently, the following discussion of the affected environment (and associated environmental analyses) focuses on these resources: public health and safety, biological resources, noise, air quality, and visual resources. Table 3.0-1 summarizes all the resources that were considered and provides rationale for why particular resources were not carried forward, as well as section references to the resources that are being carried forward for analysis.

Resource	Carried Forward for Detailed Analysis	Rationale
Geologic	No	The Proposed Action does not include construction on undeveloped lands or ground-disturbing activities over an undisturbed area. Therefore, this resource area was not carried forward for detailed analysis.
Water Resources	No	The Proposed Action would not impound, divert, drain, control, or otherwise modify the waters of any stream or other body of water. In addition, the Proposed Action would not impact energy supply. Therefore, this resource area was not carried forward for detailed analysis.
Land Use	No	The Proposed Action would not change the manner of use or quality of land, land encroachments, or land forms and soil. Additionally, the Proposed Action would not change the intended use and purpose of existing roads throughout the Study Area. The Proposed Action does not include construction on undeveloped lands or ground-disturbing activities over an undisturbed area. Proposed modifications to Building 104 would not result in a change in land use. Therefore, this resource area was not carried forward for detailed analysis.
Cultural Resources	No	The Proposed Action would not result in any negative impacts, change, or alter cultural resources of surrounding areas. Building 104 at the Navy Facility Pacific Beach would be renovated. In a letter from the State Historic Preservation Officer (SHPO) dated October 16, 2012, the extant building of the Navy Facility Pacific Beach has been determined not eligible for inclusion in the National Register of Historic Places due to low integrity. Additionally, the area of proposed renovations has been heavily disturbed over the years and has a low probability of containing undisturbed archaeological material. In an additional letter from the SHPO dated May 22, 2014, the SHPO has concurred with the Navy's findings that no historic properties would be affected by the Proposed Action. However, if an area used by a mobile emitter is required for use by local tribes, the mobile emitter will be relocated. Therefore, this resource area was not carried forward for detailed analysis.
Transportation	No	The Proposed Action would not change or alter any transportation and circulation activities of surrounding areas. Therefore, this resource area was not carried forward for detailed analysis.
Socioeconomics	No	The Proposed Action would not result in any negative impacts or additional burdens on the local economy, public services, or utilities. Therefore, this resource area was not carried forward for detailed analysis.
Environmental Justice and Protection of Children	No	Minority, low-income populations, and children would not be directly affected or disproportionately burdened by the Proposed Action. Therefore, this resource area was not carried forward for detailed analysis. Any potential impacts to children present at the Pacific Beach location with the fixed emitter are discussed in Section 3.1 (Public Health and Safety).
Public Health and Safety	Yes	Detailed analysis provided in Section 3.1 (Public Health and Safety).
Biological Resources	Yes	Detailed analysis provided in Section 3.2 (Biological Resources).
Noise	Yes	Detailed analysis provided in Section 3.3 (Noise).
Air Quality	Yes	Detailed analysis provided in Section 3.4 (Air Quality).
Visual Resources	Yes	Detailed analysis provided in Section 3.5 (Visual Resources).

Table 3.0-1: Resources Analyzed in the Electronic Warfare Range Environmental Assessment

As shown in Table 3.0-1, the resource areas where there is potential environmental impact from the Proposed Action are as follows: public health and safety, biological resources, noise, air quality, and visual resources. These resources are further described and analyzed in Sections 3.1 through 3.5.

Consultation and resource area data collection included liaison with or access to the following agencies: Colville National Forest, Okanogan-Wenatchee National Forest, Olympic National Forest, the State of Washington, Department of Archaeology and Historic Preservation, State Historic Preservation Officer, U.S. Navy, Naval Base Everett, and other organizations and agencies as appropriate. Initial tribal correspondence occurred during the months of April and May 2014. See Appendix B (*Regulatory Compliance Communications*). Formal tribal notification of the availability of the Draft EA for review and comment occurred on 31 July 2014 (See Appendix B). This Page Intentionally Left Blank

TABLE OF CONTENTS

3.1 PUBI	lic Health and Safety	3.1-1
3.1.1 AF	FECTED ENVIRONMENT	3.1-1
3.1.1.1	Electromagnetic Radiation	3.1-1
3.1.1.2	Electromagnetic Radiation Hazards	3.1-1
3.1.1.3 (Current Requirements and Management Practices	3.1-2
3.1.1.4 (Olympic Peninsula and Northeastern Washington Population Centers	3.1-4
3.1.1.5 I	Public Access and Safety	3.1-4
3.1.1.6	Standard Operating Procedures	3.1-6
3.1.1.7 I	Protection of Children	3.1-6
3.1.2 EN	IVIRONMENTAL CONSEQUENCES	3.1-6
3.1.2.1	Determination of Significance	3.1-7
3.1.2.2	No Action Alternative	3.1-7
3.1.2.3	Alternative 1	3.1-7
3.1.2.4	Alternative 2	3.1-8

LIST OF TABLES

TABLE 3.1-1: RADIATION HAZARD MINIMUM SAFE SEPARATION DISTANCES PER THE E3 SAFETY REVIEWS	ŀ
---	---

LIST OF FIGURES

FIGURE 3.1-1: A TOWER-MOUNTED EMITTER	3.1-2
FIGURE 3.1-2: A TYPE 1 RADIATION HAZARD SIGN	3.1-4

This Page Intentionally Left Blank

3.1 PUBLIC HEALTH AND SAFETY

For purposes of this EA, the primary public health and safety issues associated with implementation of the Proposed Action would be related to electromagnetic radiation associated with EW training activities. Topics related to public health and safety within the Study Area¹ include safety standards, population centers, and public access. Because children may suffer disproportionately from environmental health risks and safety risks, EO 13045, *Protection of Children From Environmental Health Risks and Safety Risks*, was introduced in 1997 to prioritize the identification and assessment of environmental health and safety risks that may affect children and to ensure that federal agencies' policies, programs, activities, and standards address environmental and safety risks to children. This section identifies the distribution of children and locations of schools, childcare centers, and family housing areas in areas potentially affected by implementation of the Proposed Action.

3.1.1 AFFECTED ENVIRONMENT

3.1.1.1 Electromagnetic Radiation

Effective EW training requires that the military learn how to deny an enemy the advantage of, and ensure unimpeded access to, the electromagnetic spectrum—the range of all possible frequencies of electromagnetic radiation (i.e., electromagnetic energy) for use in such applications as communication systems, navigation systems, and defense-related systems and components (Joint Publication 3-13.1, Electronic Warfare, 08 February 2012). The use of the emitter systems listed in the Proposed Action provides the Navy with the ability to simulate modern EW threats in an open-air environment to effectively and efficiently train the operators of these systems (Joint Publication 2012). The emitter systems transmit electromagnetic radiation within an identifiable and recognizable energy wave (e.g., parameter) within the electromagnetic spectrum.

Electromagnetic energy is composed of two components: an electric wave and a magnetic wave. These two waves are in phase and move at 90 degrees to each other. The electromagnetic waves create electromagnetic radiation and can be drawn as a self-propagating transverse oscillating wave of electric and magnetic fields.

The orientation can vary in the space through which it moves but the electric and magnetic components always maintain the right angle relationship to each other, and thus attune to a recognizable wave or parameter. All electromagnetic waves (from television waves to radio waves) have different wavelengths; however, all wavelengths must fall within certain parameters of the electronic spectrum.

3.1.1.2 Electromagnetic Radiation Hazards

Physical reactions to electromagnetic radiation are subject to the power and energy of the emitted electromagnetic wave. Human tissue is directly susceptible to shock or burns when metallic objects, which have absorbed high electromagnetic radiation, are touched. This type of burn would be similar to the type of burn produced inside a microwave oven. The heating effect varies with the power and the frequency of the electromagnetic energy.

There are no conclusive direct hazards to human tissue as a result of electromagnetic radiation. Links to DNA fragmentation, leukemia, and cancer due to intermittent exposure to extremely high levels of

¹ Defined as Navy lands and USFS and WSDNR logging roads in the Olympic peninsula and USFS logging roads in north-central to northeastern portion of Washington State in the Okanogan and Colville National Forests beneath the assigned airspace of the Olympic, Okanogan and Roosevelt MOAs. These areas include the following counties: Clallam, Ferry, Grays Harbor, Jefferson, Okanogan, Pend Oreille, and Stevens.

electromagnetic radiation are speculative; study data are inconsistent and insufficient at this time (Focke et al. 2009).

Strong electromagnetic radiation can cause fire if a wave were to create a spark near explosives or ordnance. Strong waves can also induce an electric current capable of overloading or destroying electrical equipment while less strong radiation waves can interfere with electromagnetic signals, such as radio, television, and telephone.

3.1.1.2.1 Navy's Electromagnetic Devices and Electromagnetic Radiation Outputs

Fixed Emitter. The MRES, more commonly referred to as the "fixed emitter" being proposed and analyzed for use at NS Everett Annex Pacific Beach (tower-mounted, similar to that shown in Figure 3.1-1) is capable of generating an electromagnetic wave at frequencies ranging from 2 to 18 GHz. It can emit up to 64 simultaneous signals and can transmit in pulses or a continuous wave.

Vehicle-mounted Mobile Emitters. There are two types of vehicle-mounted mobile emitters that are being proposed and analyzed for use on the MEWTS, more commonly referred to as "mobile emitters." Traveling Wave Tube Amplifier (TWTA) mobile emitters are capable of generating an electromagnetic wave at frequencies ranging from 4 to 8 GHz; the Magnetron mobile emitters are capable of generating an electromagnetic wave at frequencies ranging from 6.7 to 7.4 GHz.

These emitters can produce the electromagnetic hazards mentioned in the previous section. As discussed below, the threat to the public's safety is largely a function of the locations of the emitters relative to people, the power and frequency output of the emitters, the amount of time an individual is exposed to the electromagnetic energy, and the Navy's management practices related to operation of the emitters.



Figure 3.1-1: A Tower-Mounted Emitter

For each EW emitter, a "controlled environment" and "action level environment" (as described below in Section 3.1.1.3) are determined based on the power and frequency output of the emitter. Because emitters focus energy in a relatively narrow beam, controlled and action level environments would be triangular, as opposed to complete circles. Within controlled and action level environments, personnel and the public would be limited to the time they could be exposed without receiving harmful levels of electromagnetic energy (this is done by calculating the distances from the emitter and time limits at those distances). For example, the mobile emitters (MEWTS) have controlled and action level environments in which personnel and the public must not be allowed to loiter, while outside a controlled or action level environment, personnel and the public would receive no harmful levels of electromagnetic radiation.

3.1.1.3 Current Requirements and Management Practices

The Navy's policy is to use every possible precaution in planning and executing all activities in order to prevent injury to people or damage to property. Public safety or health concerns are minimized as the result of Navy precautions and because the general public normally does not have access to Navy-controlled areas.

The Navy implements a wide range of rules and practices for safe military use of training systems such as EW emitters. Training hazards and associated safety procedures are analyzed in detail for an accurate assessment of public health and safety (OPNAVINST 3770.2K, and Military Handbook 1027/3B).

The Navy follows OPNAVINST 5100.23G, *Navy Safety and Occupational Health (SOH) Program Manual, of 21 July 2011* (hereinafter referred to as OPNAVINST 5100.23G) for its radiation protection requirements and safety guidelines. OPNAVINST 5100.23G follows the Institute of Electrical and Electronics Engineers (IEEE) C95.1a-2010, "IEEE Standard for Safety Levels with Respect to Human Exposure to Radio Frequency Electromagnetic Fields, 3 kHz to 300 GHz," as amended 16 March 2010.

OPNAVINST 5100.23G defines the exposure limits to personnel based on the controlled environment and to the general public based on the action level environment and the averaging time of exposure. These two criteria are defined as follows:

Controlled environments are defined as areas where exposure may be incurred by people who are aware of the potential for electromagnetic radiation exposures as a result of employment or duties, exposure of individuals who knowingly enter areas where higher radiation levels can reasonably be anticipated to exist, and incidental exposure that may occur due to transient passage through such area. Typically, for military sites, controlled areas include all operational and work areas.

Action level environments are defined as public areas where individuals have no knowledge or control of their exposure. Such areas include living quarters, workplaces, or public areas where there are no expectations that higher radiation levels should exist. The on-base housing and associated facilities such as commissaries, exchanges, recreational facilities, and areas beyond the base boundary are considered action level environments or areas.

Table 3.1-1 displays the minimum calculated separation distances within controlled and action level environments for the main beams of each electromagnetic radiation wave being proposed for use, at its highest frequency, and at the longest averaging time (the "permissive exposure time") for each type of proposed emitter. The values were derived in accordance with OPNAVINST 5100.23G, IEEE standards, and two² separate Electromagnetic Environmental Effects (E3) safety reviews conducted for the MRES and MEWTS. It should be noted that these values are "worst case" scenario, thus providing the greatest amount of protection to the general public. In actual operations, these values will typically be lower, as the emitters will not be transmitting at their highest frequency, and permissive exposure times would vary as well. Additionally, safety precautions, as described in Section 3.1.1.5 below, would further limit the general public's (as well as forest creatures) potential exposure and enhance the overall safety of the operation.

² The Space and Naval Warfare Systems Center Pacific, under the Navy's Shore E3 Program, performed two separate Electromagnetic Radiation Hazard safety reviews for the Pacific Northwest Electronic Warfare sites in support of the Proposed Action. One Review was for MEWTS operating at sites located in the Olympic National Forest, and the second review was for the MEWTS and MRES operating at the Naval Station Everett Pacific Beach location (E13-H058 NWSTF WA Peninsula Safety Review and E13-H061 Pac Beach Safety Review, respectively).

Operating Site	Emitter Type	Action Level Environment (m/ft.)	Controlled Environment (m/ft.)
Naval Station Everett Annex Pac Beach	MRES	217.5 m/713.7 ft.	84.2 m/276.4 ft.
	MEWTS Magnetron Radar	8.9 m/29.3 ft.	2.8 m/9.3 ft.
	MEWTS TWTA Radar	30.8 m/101.1 ft.	9.7 m/32.0 ft.
Olympic, Okanogan, and Roosevelt MOAs	MEWTS Magnetron Radar	8.9 m/29.3 ft.	2.8 m/9.3 ft.
	MEWTS TWTA Radar	30.8 m/101.1 ft.	9.7 m/32.0 ft.

Notes: ft. = Feet, m = Meters, MEWTS = Mobile Electronic Warfare Training System, MOAs = Military Operations Areas, MRES = Mobile Remote Emitter Simulator, TWTA = Traveling Wave Tube Amplifier

3.1.1.4 Olympic Peninsula and Northeastern Washington Population Centers

As stated above, the Study Area for assessing potential impacts on public health and safety are the Olympic peninsula and northeastern Washington portions of the Pacific Northwest EW Range, to include the counties of Clallam, Ferry, Grays Harbor, Jefferson, Okanogan, Pend Oreille, and Stevens (Figure 1.3-2 and Figure 1.3-3). The closest populated areas to potential mobile emitter sites on the Olympic Peninsula include Neilton (nearest to Sites 5 through 8) and Forks (nearest to Site 9), and in Northeastern Washington include the city of Oroville (approximately 3 miles [mi.] [4.8 kilometers {km}] from potential sites along roads near Site 2) and the cities of North Omak and Inchelium, both over 5 mi. away from proposed areas of use.

Recreational users of forest lands and Okanogan, such as hikers and hunters, are also considered as potential members of the public who could be in range of radiation from a mobile emitter site.

3.1.1.5 Public Access and Safety

The MRES emitter site (fixed emitter) and its operation are discussed in detail in Section 2.1.1.2. In summary, the site would be located on a Navy-operated, controlled, and owned property, to which the general public does not have access. Additionally, warning signs (Figure 3.1-2) specific to the tower-mounted fixed emitter would be posted for Building 104, which already has a secured, fenced area with warning signs that exclude unauthorized personnel and the public.

In order to protect the general public to the maximum extent, the following would be the standard operating procedures (SOPs) for EW training activities for the Proposed Action:

- Pre-positioning surveys for hazards, general public in the area, or other potential safety issues would be conducted upon arrival at the potential mobile emitter site.
- Most planned mobile emitter sites would be located on ridges and cliffs, and the direction of emissions would generally be toward the open area, out and away from the cliff or ridge. Those sites that do not meet these requirements will utilize a distance barrier of 101 ft. prior to activation for mobile emitters with the TWTA



Figure 3.1-2: A Type 1 Radiation Hazard Sign emitter antenna and 29.3 ft. for mobile emitters that have the Magnetron emitter antenna (Table 3.1-1).

- Planned mobile emitter sites would be located in lands that do not have public housing or residents.
- One crew member will be charged with observing the general training site from inside the vehicle while the emitter is in operation for the presence of individuals or animals. If during the pre-positioning survey, or any time prior to operation, a public safety issue is present (e.g., an active hunting, camping, or gathering site) the mobile emitter would be de-energized and an assessment of the situation undertaken. If required, the mobile emitters would relocate to another of the 15 planned mobile emitter sites or, as determined by the nature of the public safety issue, the mobile emitter would wait to begin operations until all people have left the action level environment.
- If the public does not wish to leave the area, the mobile emitter would cease operations and relocate to a safe distance from the public or to another of the 15 potential mobile emitter sites.
- If a public safety issue is present (e.g., an active hunting, camping, or gathering site) during the operation of the mobile emitter, the crew would de-energize the emitter and make an assessment of the situation. If required, the mobile emitters would relocate to another of the 15 planned mobile emitter sites or, as determined by the nature of the public safety issue, the mobile emitter would wait until all people have left the action level environment before resuming operations.
- During operation of mobile emitter sites, 4-inch red line barriers (through the use of removable warning tape) would delineate the action level environment boundaries from the mobile emitters (101.1 ft or 29.3 ft [TWTA or Magnetron respectively]).
- Fixed (at Building 104) and removable (at the mobile emitter sites) signage (Figure 3.1-2) would be posted, as required, advising of the potential radiation hazard and encouraging people to not loiter inside the removable 4-inch red line barrier tape.
- Controlled and action level environments at the mobile sites would be monitored by Navy personnel (emitter crew members) through the windows of the emitter vehicle (see Figure 2.1-3) during emitter operation. This will enable Navy personnel to observe the general surroundings in order to keep the public or animals from entering into potential action level environments.
- Fixed beam tracking of aircraft within a range of 1,162 ft. would be prohibited.
- The mobile emitters would be manually operated and moveable, as needed.
- Emitters would only produce electromagnetic signals in frequency bands in accordance with approvals that are attained through the Navy Marine Spectrum Office and reviewed by the Federal Communications Commission, the Federal Aviation Administration, and the National Telecommunications and Information Administration.
- The mobile emitter antennas will be mounted 14 ft. above ground level (AGL).
- The fixed emitter located at NS Everett Annex Pacific Beach will be located on a 40 ft. tower, for a total height of approximately 66 ft. AGL to help reduce hazards and potential safety issues.
- As prescribed in the E3 safety review, minimum antenna look angle limits, for both the fixed and mobile emitters, will be adhered to.

Navy personnel and operators in the controlled environment would be protected by guidelines as described in OPNAVINST 5100.23G and the E3 safety review, specifically as follows:

- Diesel fuel will not be stored onsite. Safety procedures currently authorize that there is no fueling or fuel handling site within 50 ft. of an emitter site.
- To protect the general public and the emitter operators, and in accordance with the E3 safety reviews, analysis has been done and procedures are in place establishing minimum height and antenna look angle limits for both the fixed and mobile emitters that ensure power density levels will not exceed safe levels.
- There will be no ordnance or ordnance handling within designated distances from the signal.

3.1.1.6 Standard Operating Procedures

Based on the Hazards of Electromagnetic Radiation to Personnel (HERP) analysis results and antennas' height AGL, the radio frequency energy from the MRES emitters will not pose radiated HERP to personnel at ground level. The MRES antenna will be mounted 47 ft. AGL, including the 7 ft. antenna pedestal. Rising to 40 ft., Building 108 is the highest building in the area and is located 342 ft. away. This building falls within the "Action Level" calculated maximum permissible exposure (MPE) separation distance of 713.7 ft. To reduce the potential for exposure, either of the following procedures is recommended:

- Keep personnel off Building 108's roof while the MRES is operating. All access to the roof of Building 108 should be controlled and Electromagnetic Radiation Hazard Type 1 signs should be posted at the roof accesses.
- MRES operating elevation angle must be higher than 1.9 degrees (°) in elevation in order to keep the antenna's 3.7°-main-beam width away from anyone that may be on the roof of Building 108.
- Limit the MRES operating azimuth angle to exclude Building 108.

3.1.1.7 Protection of Children

There are approximately 55,000 children under the age of 18 in counties where the EW emitters would be located (U.S. Census Bureau 2013). The only school, the Pacific Beach Elementary School, near the tower-mounted emitter is located approximately 2,000 ft. (610 m) to the southeast of Building 104, which is well outside any controlled or action level environment where there might be hazardous exposure levels.

There could be children staying or visiting with families in the camping area, conference center, or Navy lodge at NS Everett Annex Pacific Beach, proximate to the tower-mounted emitter; however, these visiting children would not be within an action level environment of the tower-mounted emitter as the height of the tower-mounted emitter was designed to reduce any potential threats posed to children or the public.

There are no childcare centers or family housing areas proximate to the mobile emitter sites. There may be transient children in camping areas or other recreational areas proximate to mobile emitter sites; however, as noted in Section 3.1.1.5 (Public Access and Safety), the action level environments would be thoroughly surveyed and monitored to make certain no children or other members of the public are in an unsafe location.

3.1.2 ENVIRONMENTAL CONSEQUENCES

The Pacific Northwest EW range would be located on U.S. Navy lands and USFS and WSDNR logging roads in the Olympic Peninsula beneath the Olympic MOAs (Figure 1.3-2) and on USFS logging roads in

the Okanogan and Colville National Forests in the northeastern portion of Washington State beneath the Okanogan and Roosevelt MOAs (Figure 1.3-3).

3.1.2.1 Determination of Significance

Factors used to assess the significance of potential impacts from the Action Alternatives include the extent or degree to which an alternative would have a serious negative impact on public health or disproportionate environmental health and safety risks specific to children. Types of activities that could pose a risk to public health are those in which hazardous constituents are released to the environment in substantial amounts, or in which hazardous levels of energy are released. Types of activities that raise public safety concerns are those where members of the public are proximate or within the footprint of a potentially hazardous training activity.

3.1.2.2 No Action Alternative

Under the No Action Alternative, very limited EW training, without the enhanced capability of fixed and mobile emitters, would continue to be conducted in the NWTRC, and intermediate level EW training for certification would continue to occur at the Mountain Home Air Force Base approximately 400 nautical miles southeast of NASWI. Consequently, existing public health and safety conditions would remain unchanged. Therefore, no significant impacts would occur as a result of implementation of the No Action Alternative.

3.1.2.3 Alternative 1

Under Alternative 1, existing NASWI facilities would be modified, and the fixed tower-mounted emitter site at NS Everett Annex Pacific Beach, the communications transmitter at Octopus Mountain, and the mobile emitter sites in the Olympic MOA would be installed and operated as described in Sections 2.1.1.1, 2.1.1.2, 2.1.1.3, and 2.1.1.4, respectively.

Implementation of Alternative 1 would comply with the electromagnetic safety standards already in place for EW training activities. The fixed tower-mounted emitter's height is designed to reduce any potential threat to the general public or those military family members (including children) staying at the nearby Navy lodge, conference center, or campground. During EW training, the Navy would ensure that all necessary safety precautions and SOPs are followed to minimize the risk to the public. All Navy personnel and trainees would be required to follow the specific safety precautions identified in OPNAVINST 5100.23G, the E3 safety review, and any applicable site-specific range regulations, including those enumerated in this EA. These guidelines provide procedures, responsibilities, and safety guidance for personnel when performing training activities.

The nearest schools, childcare centers, and permanent family housing are not located within the controlled or action level environments of the fixed tower-mounted emitter at NS Everett Annex Pacific Beach.

For public access, all non-authorized personnel would be prohibited from entering the EW training area at NS Everett Annex Pacific Beach at any time as it has a secured, fenced area with warning signs that exclude unauthorized personnel and the public. At the mobile emitter sites, the Navy would not restrict any individual from entering the general area. However, both the tower-mounted emitter and mobile emitter sites would be monitored during training activities to ensure that non-authorized personnel remain outside controlled and action level environments at all times. No significant health or safety impacts to the public would occur as a result of implementation of Alternative 1 because of the SOPs listed in Section 3.1.1.5 (Public Access and Safety). In addition, (1) the emitter operators would adhere to specific safety precautions designed to prevent electromagnetic hazards to people; (2) schools, childcare centers, and permanent family housing are not located within the controlled or action level environments for the fixed emitter at NS Everett Annex Pacific Beach; and (3) the emitter operators would monitor the area and take measures to ensure personnel and the public remain outside the controlled or action level environments of the emitter.

3.1.2.4 Alternative 2

Alternative 2 includes all of the installations and activities covered under Alternative 1. In addition, mobile emitters would operate beneath the Roosevelt and Okanogan MOAs as described in Section 2.1.1.5.

Implementation of Alternative 2 would comply with the electromagnetic safety standards already in place for EW training activities. During EW training, the Navy would ensure that all necessary safety precautions are adhered to in order to minimize the risk to the public. All Navy personnel and trainees would be required to adhere to specific safety precautions identified in OPNAVINST 5100.23G, the E3 safety review, and any applicable site-specific range regulations. These guidelines provide procedures, responsibilities, and safety guidance for personnel when performing training activities.

No significant health or safety impacts to the public would occur as a result of implementation of Alternative 2 because of the SOPs listed in Section 3.1.1.5 (Public Access and Safety). In addition, (1) the emitter operators would adhere to specific safety precautions designed to prevent electromagnetic hazards to people; (2) schools, childcare centers, and permanent family housing are not located within the controlled or action level environments for the fixed emitter at NS Everett Annex Pacific Beach or at any of the mobile emitter sites in the Okanogan or Roosevelt MOAs; and (3) the emitter operators would monitor the area and take measures to ensure personnel and the public remain outside the controlled or action level environments of the emitter.

TABLE OF CONTENTS

3.2 BIOLOGICAL RESOURCES	3.2-1
3.2.1 DEFINITION OF RESOURCE	3.2-1
3.2.2 REGULATORY REQUIREMENTS	3.2-1
3.2.2.1 Endangered Species Act	3.2-1
3.2.2.2 Migratory Bird Treaty Act	3.2-2
3.2.2.3 Other Federal and State Regulations on Biological Resources	3.2-3
3.2.3 AFFECTED ENVIRONMENT	3.2-4
3.2.3.1 Vegetation and Invertebrates	3.2-5
3.2.3.2 Amphibians and Reptiles	
3.2.3.3 Mammals	3.2-6
3.2.3.4 Birds	3.2-15
3.2.4 Environmental Consequences	3.2-22
3.2.4.1 Determination of Significance	3.2-22
3.2.4.2 No Action Alternative	3.2-23
3.2.4.3 Alternative 1	3.2-23
3.2.4.4 Alternative 2	3.2-27
3.2.4.5 Summary of Effects	3.2-30

LIST OF TABLES

TABLE 3.2-1: OTHER FEDERAL AND STATE REGULATIONS ON BIOLOGICAL RESOURCES	3.2-3
TABLE 3.2-2: SUMMARY OF EFFECT DETERMINATIONS FOR ESA-LISTED SPECIES	. 3.2-30

LIST OF FIGURES

FIGURE 3.2-1: GRIZZLY BEAR RECOVERY AREA NEAR THE PROPOSED ACTION AREA	3.2-8	
FIGURE 3.2-2: CANADA LYNX CRITICAL HABITAT NEAR THE PROPOSED ACTION AREA	3.2-10	
FIGURE 3.2-3: CRITICAL HABITAT FOR THE WOODLAND CARIBOU IN THE STUDY AREA	3.2-12	
FIGURE 3.2-4: GRAY WOLF OBSERVATIONS IN THE PROPOSED ACTION AREA	3.2-14	
FIGURE 3.2-5: NORTHERN SPOTTED OWL CRITICAL HABITAT IN THE OLYMPIC PENINSULA	3.2-17	
FIGURE 3.2-6: MARBLED MURRELET CRITICAL HABITAT AND NESTING HABITAT IN THE OLYMPIC PENINSULA	3.2-19	
FIGURE 3.2-7: NORTHERN SPOTTED OWL AND MARBLED MURRELET CRITICAL HABITAT IN AND AROUND THE OKANOGAN A MOA		
	3.2-21	

This Page Intentionally Left Blank

3.2 BIOLOGICAL RESOURCES

3.2.1 DEFINITION OF RESOURCE

For this EA, biological resources are defined as the flora and fauna, including special status species and their habitats that occupy the project area. For this EA, the term "special status" refers to all plant and animal species that are federally listed or proposed, or have been given special status by the Forest Service (for the Olympic, Okanogan and Colville National Forests). The Environmental Consequences section presents an analysis of the potential impacts of the No Action Alternative, Alternative 1, and Alternative 2. Aquatic flora and fauna (see Appendix A) are not included in this assessment as the scope of the Proposed Action would not involve any actions or impacts to aquatic habitat or species.

3.2.2 REGULATORY REQUIREMENTS

Regulatory requirements that are applicable to the proposed action in the project area are listed below. A discussion of the project's compliance with applicable regulations is provided in Section 5.1.

3.2.2.1 Endangered Species Act

The ESA of 1973 (16 U.S.C. 1531 to 1543) established protection for and conservation of threatened and endangered species and the ecosystems on which they depend. An "endangered" species is a species that is in danger of extinction throughout all or a significant portion of its range, while a "threatened" species is one that is likely to become endangered within the foreseeable future throughout all or in a significant portion of its range. The U.S. Fish and Wildlife Service (USFWS) administers the ESA for terrestrial and freshwater species. The determination and designation of geographical habitats as critical habitat is performed under the ESA when a species is proposed for listing as threatened or endangered.

Section 7(a)(1) of the ESA directs federal agencies to use their authorities to further the purposes of the Act by carrying out conservation programs for the benefit of endangered and threatened species. Section 7(a)(2) requires each federal agency to ensure that any action they authorize, fund, or carry out is not likely to jeopardize the continued existence of any endangered or threatened species or result in the destruction or adverse modification of critical habitat of such species. When a federal agency's action "may affect" a listed species, that agency is required to consult formally with the National Marine Fisheries Service (NMFS) and USFWS, depending upon the species or designated critical habitat that may be affected by the action (50 C.F.R. 402.14(a)). Under the terms of Section 7(b)(4) and Section 7(o)(2) of the ESA, taking that is incidental to and not intended as part of the agency action is not considered to be prohibited taking under the Act, provided that such taking is in compliance with the terms and conditions of an Incidental Take Statement.

Informal consultation is an optional process that includes all discussions, correspondence, etc., between the Services and the Federal agency or the designated non-Federal representative, and is designed to assist the Federal agency in determining whether formal consultation or a conference is required. If during informal consultation the Federal agency determines, with the written concurrence of the Service, that the action is not likely to adversely affect listed species or critical habitat, the consultation process is concluded, and no further action is necessary (50 C.F.R. 402.13).

The analysis of potential impacts presented in this EA will be used in support of the consulting process the Navy will undergo with USFWS based on the determination of effects on listed species. This EA also provides the Navy's determinations of effect for listed species based on guidance contained in the *Endangered Species Consultation Handbook* (U.S. Fish and Wildlife Service). Terms commonly used in making a determination of effect are defined as follows:

- "No effect" is the appropriate conclusion when a species will not be affected, either because the species will not be present or because the project does not have any elements with the potential to affect the species. "No effect" does not include a small effect or an effect that is unlikely to occur.
- "May affect, not likely to adversely affect" means that all effects are beneficial, insignificant, or discountable. Beneficial effects have concurrent positive effects without any adverse effects to the species or habitat (i.e., there cannot be balancing, wherein the benefits of the project would be expected to outweigh the adverse effects). Insignificant effects relate to the magnitude or extent of the impact (i.e., they must be small and would not rise to the level of a take of a species). Discountable effects are those extremely unlikely to occur. Based on best judgment, a person would not (1) be able to meaningfully measure, detect, or evaluate insignificant effects; or (2) expect discountable effects to occur.
- "May affect, likely to adversely affect" means that all adverse effects cannot be avoided. A combination of beneficial and adverse effects is still "likely to adversely affect," even if the net effect is neutral or positive. Adverse effects do not qualify as discountable simply because it is not certain they will occur. The probability of occurrence must be extremely small to achieve discountability. Likewise, adverse effects do not meet the definition of insignificant because they are less than major. If the adverse effect can be detected in any way or if it can be meaningfully articulated in a discussion of the results, then it is not insignificant, it is likely to adversely affect.

In 2008 the Navy prepared the Northwest Training Range Complex Biological Evaluation which analyzed various training activities in the Study Area, including electronic warfare (which was referred to as electronic combat in previous documents). This document analyzed the proposal to place a fixed emitter in the Olympic Peninsula and the associated training activities. Additional activities beyond those analyzed are presented in this document.

3.2.2.2 Migratory Bird Treaty Act

The MBTA of 1918 (16 U.S.C. 703 et seq.) and the Migratory Bird Conservation Act (16 U.S.C. 715–715d, 715e, 715f–715r) of 18 February 1929 (45 Stat. 1222) are the primary legislation in the United States established to conserve migratory birds. The MBTA prohibits the taking, killing, or possessing of migratory birds or the parts, nests, or eggs of such birds, unless permitted by regulation. The list of species protected by the MBTA appears in Title 50, Section 10.13 of the C.F.R. (50 C.F.R. 10.13) and represents almost all avian families found in North America. With the exception of California quail, European starling, gray partridge, house sparrow, and ring-necked pheasant, all bird species recorded in the project area are protected by the MBTA (U.S. Fish and Wildlife Service 2005).

Pursuant to EO 13186 (17 January 2001), *Responsibilities of Federal Agencies to Protect Migratory Birds*, the DoD and USFWS developed a Memorandum of Understanding (MOU) to Promote the Conservation of Migratory Birds. The original MOU was signed in July 2006, and an extension was signed in October 2011. The MOU describes specific actions that should be taken by DoD to advance migratory bird conservation, avoid or minimize the take of migratory birds, and ensure DoD activities (other than military readiness activities) are consistent with the MBTA. The MOU also describes how DoD and USFWS will work together cooperatively to achieve these ends.

On 2 December 2003, the President signed the 2003 National Defense Authorization Act. The Act provides that the Secretary of the Interior shall exercise authority under the MBTA to prescribe regulations to allow the incidental taking of migratory birds by the Armed Forces during military

readiness activities authorized by the Secretary of Defense. Congress defined military readiness activities as all training and operations of the Armed Forces that relate to combat and the adequate and realistic testing of military equipment, vehicles, weapons, and sensors for proper operation and suitability for combat use. Congress further provided that military readiness activities do not include the following:

- The routine operation of installation operating support functions, such as administrative offices, military exchanges, commissaries, water treatment facilities, storage facilities, schools, housing, motor pools, laundries, morale, welfare, recreation activities, shops, and mess halls
- The operation of industrial activities
- The construction or demolition of facilities used for a purpose described in the previous two bullets

The Final Rule authorizing the DoD to take migratory birds during military readiness activities was published in the Federal Register (FR) on 28 February 2007 (50 C.F.R. Part 21). The regulation provides that the Armed Forces must confer and cooperate with USFWS on the development and implementation of conservation measures to minimize or mitigate adverse effects of a military readiness activity if it determines that such activity may have a "significant adverse effect" on a population of a migratory bird species. An activity has a significant adverse effect if, over a reasonable period of time, it diminishes the capacity of a population of a migratory bird species to maintain genetic diversity, to reproduce, and to function effectively in its native ecosystem. As used here, population means a group of distinct, coexisting, conspecific individuals (i.e., organisms of the same species), whose breeding site fidelity, migration routes, and wintering areas are temporally and spatially stable, sufficiently distinct geographically (at some time of the year), and adequately described so that the population can be effectively monitored to discern changes in its status.

3.2.2.3 Other Federal and State Regulations on Biological Resources

In addition to the laws and regulations described above, additional regulatory requirements that are applicable to the proposed action in the project area are listed below in Table 3.2-1.

Law/Policy	Citation	Summary
Conservation Programs on Military Installations (Sikes Act)	16 U.S.C. 670(a) et seq.	Requires military departments to manage natural resources on their lands. Authorizes military departments to enter into cooperative agreements with states, local governments, and others to carry out natural resources projects.
Fish and Wildlife Coordination Act	16 U.S.C. 661	Integrates fish and wildlife conservation programs with federal water development projects and conservation projects that affect water resources.
Responsibilities to Protect Migratory Birds	EO 13186 (10 January 2001)	Recognizes the ecological and economic value of migratory birds in conjunction with the Migratory Bird Treaty Act and international migratory bird conventions. Requires federal agencies whose actions are likely to have a measurable negative effect on migratory bird populations to establish a memorandum of understanding with the USFWS that shall promote the conservation of migratory bird populations.
Natural Resources Conservation Program	DoD Instruction 4715.3 (18 March 2011)	Implements policy, assigns responsibilities, and prescribes procedures for the integrated management of natural resources on property under DoD control.

 Table 3.2-1: Other Federal and State Regulations on Biological Resources

Law/Policy	Citation	Summary
National Forest Management Act	16 U.S.C. 1600	Sets the statutory framework for the management of our National Forest lands. 16 U.S.C. § 1604. NFMA establishes a two-step process for forest planning. First, NFMA requires the Forest Service to develop and maintain a Forest Plan for each unit of the National Forest. Second, under NFMA, the Forest Service implements each Forest Plan by approving or disapproving site-specific actions. All proposed projects must be consistent with the overall forest plan. 16 U.S.C. § 1604(i).
Clean Water Act	33 U.S.C. 1251 et seq.	Establishes the basic structure for regulating discharges of pollutants into the waters of the United States and regulating quality standards for surface waters.
Bald and Golden Eagle Protection Act of 1940	16 U.S.C. 668-668c	Was enacted in 1940 and amended several times since. It prohibits anyone without a permit issued by the Secretary of the Interior from "taking" bald eagles, including their parts, nests, or eggs. The act defines a "take" as "pursue, shoot, shoot at, poison, wound, kill, capture, trap, collect, molest or disturb."

Notes: DoD = Department of Defense, EO = Executive Order, NFMA = National Forest Management Act, U.S.C. = United States Code, USFWS = U.S. Fish and Wildlife Service

3.2.3 AFFECTED ENVIRONMENT

The proposed EW range includes emitters positioned on U.S. Navy lands and USFS and WSDNR logging roads in the Olympic Peninsula and north-central to northeastern portion of Washington State in the Okanogan and Colville National Forests. These land areas lie on the Olympic Peninsula beneath the assigned airspace of the Olympic MOAs (see Chapter 1, Figure 1-2) and the Okanogan and Colville National Forests beneath the assigned airspace of the Okanogan and Roosevelt MOAs. The proposed emitter sites can be found in Chapter 1, Figure 1-2, Figure 1-3, and Table 1-1.

A brief discussion of vegetation and invertebrates, plant community types, and distribution throughout the Study Area is provided below. However, the areas that support the activities under the Proposed Action are previously disturbed and do not support intact vegetation communities, as these areas include existing roadways or paved areas.

Similarly, a brief discussion of amphibians and reptiles is also provided below. However, there are no ESA-listed amphibian or reptile species in the action area, and the areas that would be used to support activities under the Proposed Action are previously disturbed and do not support habitat for amphibians or reptiles. As stated previously, the Proposed Action would not require additional or irreversible conversion of resource lands within the action area. Therefore, given the lack of overlap between mobile emitters (that would be restricted to driving on paved or logging roads) and vegetation, there would be a similar lack of potential impacts on amphibians and reptiles associated with vegetated or undisturbed habitat.

The other Biological Resources (Mammals and Birds) are also discussed below, and divided geographically into the Olympic Peninsula and north-central and northeastern Washington portions of the project area. An expanded discussion of the four ESA-listed mammals (the Grizzly Bear [*Ursus arctos*], the Canada Lynx [*Lynx canadensis*], the Woodland Caribou [*Rangifer tarandus*], and the Gray Wolf [*Canis lupis*]), and the two ESA-listed bird species (the Northern Spotted Owl [*Strix occidentalis caurina*], and the Marbled Murrelet [*Brachyramphus marmoratus*]), and their respective critical habitats that may occur in the project area are included in the analysis. It is important to note that activities

under Alternative 1 only occur within the Olympic Peninsula portion of the Study Area, while activities under Alternative 2 occur within both the Olympic Peninsula and the north-central and northeastern Washington portion of the Study Area.

It should also be pointed out that, with the exception of demolition/construction requirements to Building 104 on-board Navy-owned land at NS Everett Annex Pacific Beach (discussed in Section 2.1.1.1, 2.1.1.2, and 2.1.1.3), the Navy's proposed action requires no physical alteration to the environment in any way, to include no tree cutting/removal, digging, construction, demolition, or utilization of currently undisturbed areas. As such, the Proposed Action would not require additional or irreversible conversion of resource lands within the action area.

3.2.3.1 Vegetation and Invertebrates

The structure and composition of the Olympic peninsula and north-central and northeastern Washington vegetation is made up of late-successional and old-growth forest ecosystems, including Douglas-fir (*Pseudotsuga menziesii*) and sitka spruce (*Picea sitchensis*) trees. In the north-central and northeastern Washington portion of the Study Area the dominate forest ecosystem is ponderosa pine (*Pinus ponderosa*), however the specific composition will vary depending on physical factors such as temperature and moisture.

Disturbed areas make up the majority of the project area. Disturbed areas include areas that have been recently disturbed or that receive ongoing disturbance, apart from regular landscape maintenance. Disturbed areas typically have extensive patches of bare soil and may or may not be dominated by vegetation. Bare soil is interspersed with seral herbs and weedy exotic species. The mobile emitters will only be driven on paved or logging roads and operating at sites that are already disturbed, such as turnouts and open turnabouts that are located next to the roads. The only ESA-listed plant species that may occur in the Study Area is the Wenatchee mountain checkermallow (*Sidalcea oregana*) which may occur in the area under the Okanogan MOA. This species would not be in the vicinity of the proposed action and is not considered further in this analysis.

The Regional Forester's Sensitive Species List for the Olympic National Forest includes the following invertebrates: Johnson's hairstreak (*Callophrys johnsoni*), Taylor's checkerspot (*Euphydryas editha taylori*), Olympic arctic (*Oeneis chryxus valerata*), golden hairstreak (*Habrodais grunus*), Makah copper (*Lycaena mariposa charlottensis*), Puget blue or Blackmore's blue (*Plebejus icariodes blackmorei*), lupine blue butterfly (*Plebejus lupini spangelatus*), and valley silverspot (*Speyeria zerene bremnerii*).

Species listed as Sensitive for the Regional Forester's Sensitive Species list in the north-central and northeastern portion of the Study Area include the lustrous copper (*Lycaena cupreus*), meadow fritillary (*Boloria bellona*), Peck's skipper (*Polites peckius*), tawny-edged skipper (*Polites Themistocles*), Great Basin fritillary (*Speyeria egleis*), Melissa arctic (*Oeneis melissa*), and the zigzag darner (*Aeshna sitchensis*). Other sensitive species that may occur in the project area are alpine sedge (*Carex media*), the bluntleaved orchid (*Platanthera obtusata*). Because activities under the proposed action all occur on previously developed roads, there should be no impact to any of these plant species and others that may occur in the Study Area (see Appendix A for a full listing of species).

3.2.3.2 Amphibians and Reptiles

Freshwater marshes and meadows are suitable habitat for amphibians. Amphibians that may occur in the Olympic Peninsula and the north-central and northeastern Washington portions of the Study Area include salamanders, newts, frogs (including the Pacific treefrog [*Hyla regilla*]), and the western toad

(*Bufo boreas*). Reptiles use freshwater habitats, grasslands, forested areas, and agricultural fields. Reptiles that may occur include three species of garter snakes (*Thamnophis spp.*) and the northern alligator lizard (*Elgaria coerulea*). None of these amphibians or reptiles is listed under ESA. Two of the amphibians are listed on the Regional Forester's Sensitive Species List for the Olympic National Forest: the Van Dyke's salamander (*Plethodon vandykei*), and the Olympic torrent salamander (*Rhyacotriton olympicus*). The proposed activities do not occur on marshes or in meadows; therefore, it is highly unlikely that amphibians or reptiles would occur in the project area. Furthermore, because the proposed activities would all occur on disturbed areas, it is unlikely that amphibians or reptiles would be present in the project area. Therefore, no adverse impacts are expected to occur to any of these species and others that may occur in the Study Area (see Appendix A for a full listing of species).

3.2.3.3 Mammals

This section addresses mammals that could occur in the Olympic Peninsula portion and the north-central and northeastern Washington portion of the project area. A general description of each portion of the project area is presented, followed by species descriptions, habitat, and a brief life history of threatened or endangered species within that portion of the Study Area.

3.2.3.3.1 Olympic Peninsula

Mammals that are typically found within the Olympic Peninsula portion of the project area that include multiple species of moles (*Scapanus* spp.), voles (*Microtus* spp.), mice (*Peromyscus maniculatus, Mus musculus*, and *Zapus trinotatus*), rabbits (*Sylvilagus bachmani*), raccoons (*Procyon lotor*), skunks (*Mephitis mephitis*), weasels and ferrets (*Mustela* spp.), bats (*Lasurus* spp., *Lasionycteris* spp., and *Myotis* spp), blacktail deer (*Odocoileus hemionus*), and Roosevelt elk (*Cervus Canadensis roosevelti*). Larger carnivorous species that may be present include black bears (*Ursus americanus*), coyotes (*Canis latrans*), bobcats (*Lynx rufus*), and cougars (*Felis concolor*). Additionally, aquatic environments within the Olympic Penninsula, both freshwater and estuarine, support animals such as beavers (*Aplodontia rufa and Castor canadensis*), river otters (*Lutra canadensis*), and muskrats (*Ondatra zibethicus*) (National Parks Service 2014).

Species that are on the Olympic National Forest's Regional Forester's Sensitive Species List include the Townsend's big-eared bat (*Corynorhinus townsendii*), Keen's myotis (*Myotis keenii*), Pacific fisher (*Martes pennant* [West coast]), Olympic pocket gopher (*Thomomys mazama melanops*), and the Olympic marmot (*Marmota Olympus*). The Olympic National Forest Management also includes an Indicator Species list, which includes mammals such as the American marten (*Martes americana*), the Roosevelt elk, and the Columbia black-tailed deer (Hamer Environmental L.P. 2006). The Regional Forester's Sensitive Species List of species and the Indicator Species list are provided in Appendix A. However, none of the terrestrial mammal species that occur in the Olympic Peninsula portion of the Study Area are listed under the federal ESA, but two species of bats are listed as Species of Concern. These bats are the long-eared myotis (*Myotis evotis*) and the long-legged myotis (*M. volans*) (Washington Fish and Wildlife Office 2013).

3.2.3.3.2 North-Central to Northeastern Washington

Many small mammals are found within the north-central and northeastern Washington portion of the project area that include multiple species of moles (*Scapanus* spp.), voles (*Microtus* spp.), mice (*Peromyscus maniculatus, Mus musculus,* and *Zapus trinotatus*), rabbits (*Sylvilagus bachmani*), raccoons (*Procyon lotor*), skunks (*Mephitis mephitis*), weasels and ferrets (*Mustela* spp.), and bats (*Lasurus* spp. and *Lasionycteris* spp.). Larger animals include the blacktail deer (*Odocoileus hemionus*), Rocky

Mountain elk (*Cervus Canadensis nelsoni*), and moose (*Alces americanus*). Larger carnivorous species that are present include grizzly bears (*Ursus horribilis*), black bears (*U. americanus*), coyotes (*Canis latrans*), bobcats (*Lynx rufus*), and cougars (*Felis concolor*) (U.S. Department of the Navy 2010).

The Regional Forester lists the California wolverine (*Gulo gulo luteus*), the Townsend's big-eared bat (*Corynorhinus townsendii*), and the western gray squirrel (*Sciurus griseus*) as Sensitive Mammal Species in the north-central and northeastern portion of the Study Area. The American marten (*Martes americana*), and the mule deer (*Odocoileus hemionus*) are also listed in this region as management indicator species. The Regional Forester's Sensitive Species List of species and the Indicator Species list are provided in Appendix A. However, four terrestrial species are listed under the federal ESA and may occur in the northeastern Washington portion of the Study Area. They include the grizzly bear (*Ursus arctos*), the Canada lynx (*Lynx canadensis*), the woodland caribou (*Rangifer tarandus*), and the gray wolf (*Canis lupis*). These species are discussed in greater detail below.

Grizzly Bear

General Description. Grizzly bears reach weights of 400–1,500 pounds (lb.) (180–680 kilograms [kg]). The male bears are on average 1.8 times heavier than the females (U.S. Fish and Wildlife Service 2013). Their coloring ranges widely across geographic areas, from blond to deep brown or black. The grizzly bear has a large hump over its shoulders, which is a muscle mass used to power its forelimbs in digging. Grizzly bears have large heads and round concave facial profiles. They can run at speeds of up to 35 miles per hour (55 kilometers per hour) (U.S. Fish and Wildlife Service 2013).

Status, Population Trends, and Threats. The grizzly bear is federally listed as threatened. The range and numbers of grizzlies were reduced to less than 2 percent of their historical levels by the 1930s, approximately 125 years after first contact with European settlers. Of 37 grizzly populations present in 1922, only five remained by 1975 (Servheen 1999). The decreases in historical range, the isolated nature of existing populations, the building of roads and trails in formerly secure grizzly bear habitat, and livestock practices on National Forests contributed to the decline in grizzly bear populations. No critical habitat for the grizzly bear occurs in the project area. However, there is grizzly bear recovery area designated near the north-central to northeastern Washington portion of the project area (Figure 3.2-1) (U.S. Fish and Wildlife Service 2011a).

Distribution. Grizzly bears historically occupied territory extending from central Mexico to the Arctic Ocean and from the Pacific Ocean east to the Mississippi River. Their current range includes Alaska, western and northern Canada, and the northern Rocky Mountains through north-central Washington, and across northern Idaho and northeast Washington (U.S. Department of the Navy 2010).

Habitat. The grizzly bear occurs in many diverse habitats. Their home ranges exhibit variation among individuals, areas, and seasons. They occur in riverine and riparian habitats (in creeks, rivers, lakes, and alongside other bodies of water); in alpine, conifer, hardwood, and mixed forests; and in grassland, scrubland, and tundra ecosystems. Historically they were found on open prairies, brush lands, and semi-desert areas; however, current populations are found mostly in arctic tundra, alpine tundra, and subalpine mountain forests. Most populations require huge areas of suitable habitat and are common only where food is abundant and concentrated (e.g., salmon runs, caribou calving grounds) (NatureServe 2013). In general, home range sizes of females are less variable than those of males (LeFranc et al. 1987). Generally, females with cubs-of-the-year have the smallest home range sizes (Blanchard and Knight 1991).

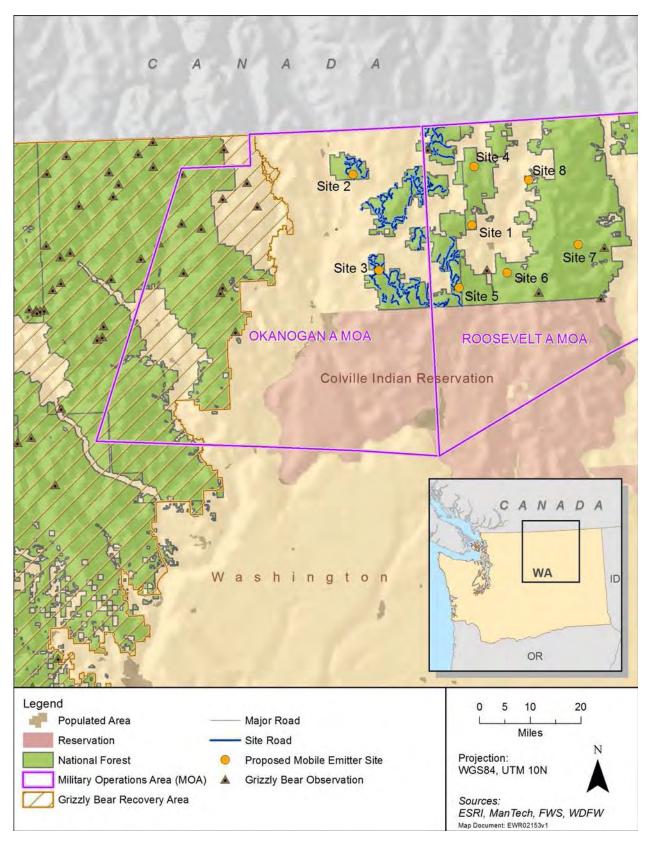


Figure 3.2-1: Grizzly Bear Recovery Area near the Proposed Action Area

Occurrence in the Study Area. The North Cascades Ecosystem of north-central Washington (including the Okanogan MOA) covers 25,000 square kilometers (km²) (9,650 square miles [mi.²]) but is estimated to contain fewer than 20 bears (Almack et al. 1993). The nearest additional population of grizzly bears is immediately north in Canada with an estimated 23 individuals, but populations to the east and west of the Cascades in Canada are considered extirpated (removed or destroyed) (North Cascades Grizzly Bear Recovery Team 2004). Figure 3.2-1 shows observations of the grizzly bears in the project area and grizzly bear recovery areas near the project area (U.S. Fish and Wildlife Service 2011a).

Canada Lynx

General Description. The lynx is a medium-sized cat with long legs, large paws, long tufts on the ears, and a short, black-tipped tail. Adult males average 22 lb. (10 kg) in weight and (33.5 inches (in.) (85 centimeters [cm]) in length (head to tail), and females average 19 lb. (8.5 kg) and 32 in. (82 cm). Lynx are mainly nocturnal with their most active hours being 2 hours after sunset to 1 hour after sunrise (Banfield 1974). Canada lynx have large feet that are adapted to walking on snow and are highly adapted for hunting snowshoe hare, their primary prey, in the snow of boreal forests (U.S. Fish and Wildlife Service 2005).

Status, Population Trends, and Threats. The Canada lynx is federally listed as threatened. Washington contains one of the last and largest Canada lynx populations in the United States. Threats to the lynx include road activity, destruction of snowshoe hare habitat, kill trapping, and hunting by humans. For the Pacific Northwest, the U.S. Forest Service (1993) recommended the following actions within known lynx range: (1) minimizing road construction, closing unused roads, and maintaining roads to the minimum standard possible; (2) using prescribed fire to maintain forage area for snowshoe hare in juxtaposition with hunting cover for lynx; (3) designating areas to be closed to kill trapping of any furbearer to avoid incidental lynx mortality to maintain population refugia for lynx in key areas; (4) planning for kill-trapping closure on a wider basis if data indicate a declining lynx population as a result of incidental trapping mortality; and (5) developing and implementing a credible survey and monitoring strategy to determine the distribution of lynx throughout its potential range. In 1998, the U.S. Forest Service, the U.S. Bureau of Land Management, and the U.S. Fish and Wildlife service created the Lynx Conservation Strategy Action Plan, which presented conservation measures that have been used to analyze effects of projects on lynx and lynx habitat. The Lynx Conservation Strategy Action Plan recommended that the lynx population be split up by Lynx Analysis Units (LAUs) to provide a better way to track and monitor the lynx populations in Washington, Idaho, Alaska, and Canada. None of the proposed mobile emitter sites occur within the LAUs. Some scientists believe that in order to ensure that lynx persist in Washington State, it would be a prudent conservation strategy to develop additional lynx populations in suitable boreal forests beyond the Okanogan highlands (Koehler and Maletzke n.d.).

Distribution. Lynx in the United States are at the southern margins of more dense populations in Canada and Alaska. They are found in 14 states with boreal forests. Habitat on state lands in Washington are managed under the state's Lynx Habitat Management Plan (Washington State Department of Natural Resources 2006). Lynx are best known for their unique association with a single prey item, the snowshoe hare. The density of the lynx populations oscillates only in relation to the density of snowshoe hare. Washington State represents approximately 0.5 percent of the total area of the occupied by lynx; however, Washington may support a significant proportion of the resident populations of lynx in the United States. Of the 14 states where lynx formerly resided, breeding lynx have recently been detected in Washington, Montana, Maine, Wyoming, and Minnesota. Introduced lynx are also breeding in Colorado (Washington State Department of Natural Resources 2006).

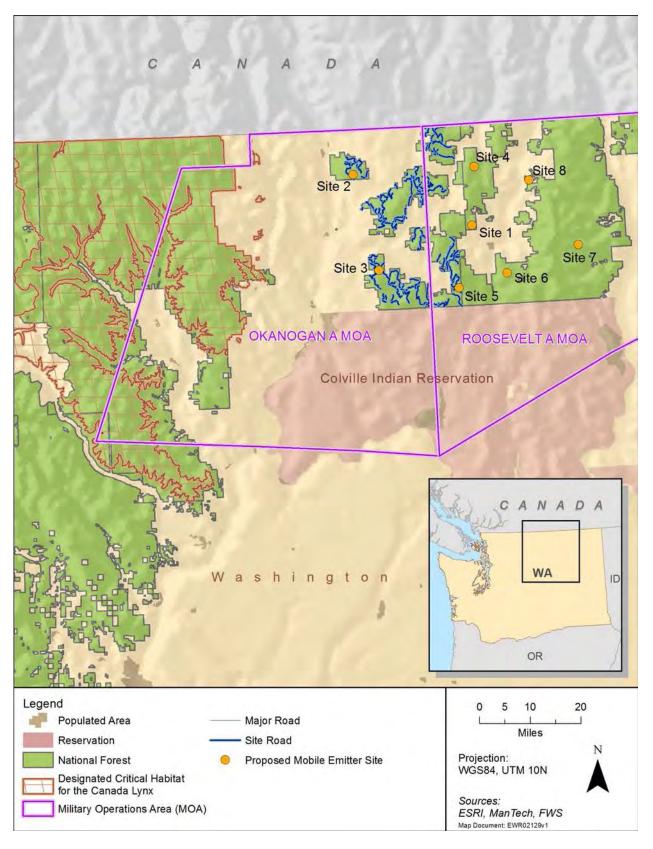


Figure 3.2-2: Canada Lynx Critical Habitat near the Proposed Action Area

Habitat. Canada lynx are commonly found in large spruce-fir and lodgepole pine forests at higher elevations with cold winters and substantial snowfalls, which generally occur at elevations over 4,000 ft. Dense understory is important, both for prey habitat and for den sites. Lynx are highly mobile, with individual home ranges between 12 and 83 mi.² (31 and 216 km²), depending on age, gender, season, lynx density, and prey base.

Occurrence in the Study Area. Lynx occur in small numbers in Okanogan County and occur intermittently in the other northeastern Washington counties (Washington Department of Fish and Wildlife 2013b). Koehler et al. (2008) used snow-tracking data to develop a model of lynx–habitat relationships that could be used to assess the potential distribution of lynx in Washington. They estimated about 3,800 km² of suitable habitat, indicating that Washington could support up to 87 lynx, but they believed this was an overestimate because it was based on an area where hare densities were high (Washington Department of Fish and Wildlife 2013a). Critical Habitat was designated in 2006 (71 FR 66008) and amended in 2009 (FR 74 8616). An additional amendment was proposed in September 2013 (78 FR 59429); however, the proposed revision does not include changes to critical habitat in Washington. Designated critical habitat for the Canada lynx does not overlap with the proposed emitter sites.

Woodland Caribou

General Description. The woodland caribou are typically found in the Selkirk Mountains and known as Selkirk mountain woodland caribou. They are medium-sized members of the deer family. The males weigh up to 600 lb. (272.2 kg) and females weigh up to 300 lb. (136.1 kg). Caribou are distinguishable from other members of the deer family because of their large concave hooves that allow them to walk "snowshoe-style" across deep snow. They also have distinct antlers that both sexes drop annually. The males of the species possess larger antlers that only have one or two brow tines called "shovels" that extend over the face (Washington Department of Fish and Wildlife 2011).

Status, Population Trends, and Threats. The woodland caribou is federally listed as endangered. The sub-population of woodland caribou that have the potential to occur in the project area is known as the South Selkirk sub-population. This subpopulation includes fewer than 30 individuals (Washington Department of Fish and Wildlife 2013a) and the population appears to be decreasing (US Fish and Wildlife Service 2012) Threats to woodland caribou include habitat loss and fragmentation, overhunting, and predation. Forest-dwelling woodland caribou occur at low density and therefore require large areas with specific habitats for foraging, calving, and avoiding predators (Thomas and Gray 2002). Critical habitat for the caribou is designated but does not overlap with proposed sites in the action area (Figure 3.2-3).

Distribution. In the past, woodland caribou were widely distributed throughout the northern United States from Washington to Maine. A recovery area has been designated that encompasses 2,200 mi.² (5,700 km²), with 53 percent in the United States and the remainder in British Columbia, Canada. Critical habitat has been designated in Pend Oreille County in Washington, and in Boundary and Bonner counties in Idaho. The total critical habitat designated for the woodland caribou is approximately 375,562 acres (151,985 hectares) (U.S. Fish and Wildlife Service 2011b). In the project area woodland caribou have the potential to occur in northeastern Washington, and that subpopulation consists of fewer than 30 individuals (Washington Department of Fish and Wildlife 2013a).

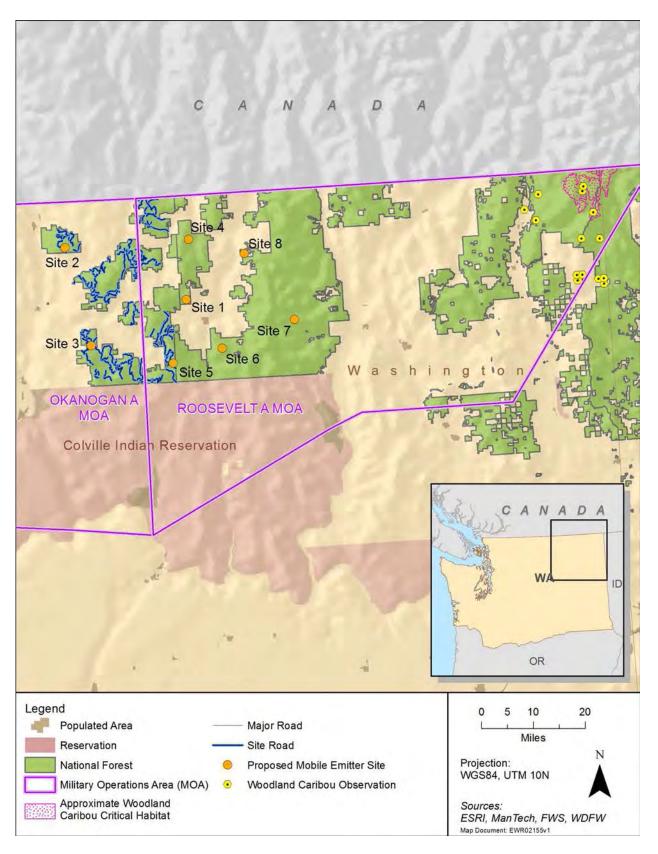


Figure 3.2-3: Critical Habitat for the Woodland Caribou in the Study Area

Habitat. Woodland caribou primarily occupy old growth cedar/hemlock and spruce/fir forests above 4,000 ft. (1,220 meters [m]) with high snow falls. Selkirk woodland caribou distinguish themselves from other woodland caribou by their winter diet, which consists almost exclusively of arboreal lichens. This trait allows them to inhabit the deep snow wet belt of the Columbia Mountains. These caribou are often referred to as "mountain caribou." The recovery area is characterized by long, steep-sided drainages. Seasonal movements based on elevation are common, but woodland caribou do not engage in the mass migrations that are noted for tundra caribou.

Occurrence in the Study Area. In the Colville National Forest, woodland caribou are found on the Newport-Sullivan Lake Ranger Districts in the northeast corner of Washington State. The Selkirk Mountains Woodland Caribou Recovery Area includes a portion of the districts, as well as public lands in northern Idaho and southern British Columbia. In Washington, woodland caribou are most likely to be found in the Salmo-Priest Wilderness (U.S. Department of Agriculture 2013). This area is in the northeast corner of the state, which is outside of the Study Area. Woodland caribou do not occur in the Okanogan portion of the Study Area.

Gray Wolf

General Description. The gray wolf is the largest of the wild dogs, with an average length of 19–80 in. (50–205 cm) tail. Wolves vary from nearly black to white, to some shade of gray in most areas. They differ from coyotes in that they have larger nose pads, rounded ears, larger diameter of upper canine teeth at gum level, larger hell pads on forefeet, longer skulls, and relatively shorter canines. Gray wolves breed in February–March in the north including Washington. Gestation lasts about 2 months, and young are born in late May to early June. Litter sizes range from 4 to 10 pups, and only the dominant male and female mate and rear offspring (NatureServe 2013).

Status, Population Trends, and Threats. The gray wolf is listed as federally endangered in the western two-thirds of Washington; however, no gray wolves are known to occur in the Olympic peninsula portion of the project area. The Rocky Mountain Distinct Population Segment (DPS) (the population segment east of Highway 97 in eastern Washington) was federally delisted in the eastern third of the state, however, this DPS remains listed as endangered throughout Washington under state protection. The gray wolf in western portion of the state remains federally listed as endangered. In March 2014 the U.S. Fish and Wildlife Service reopened the comment period on the proposal to delist the gray wolf. A decision on this ruling is expected in late 2014. Reliable population reports began increasing in Washington in 2002 due in part to the recovery of wolf populations in Idaho, Montana, and Wyoming. Estimates from 2012 showed that the wolf population in Washington increased by 31 percent over 2011 estimates and included 51 wolves in 9 known packs (Becker et al. 2013).

Humans are the largest cause of death in most areas of North America, with illegal killing and lethal control to reduce livestock depredation being the main sources (Murray et al. 2010; Smith et al. 2010). Illegal killing has been documented in Washington. As top-level predators, wolves influence the abundance and behavior of their prey and other predators, which in turn can affect vegetation patterns, occurrence of other wildlife, and other ecological processes (e.g., Hebblewhite and Smith 2010). There is no designated critical habitat for the Gray Wolf in the proposed action area (Figure 3.2-4).

Distribution. Wolves were formerly common throughout most of Washington, but declined rapidly from being aggressively killed during the expansion of ranching and farming between 1850 and 1900. They were eliminated as a breeding species from the state by the 1930s. However, as stated previously under *Status, Population Trends, and Threats,* reports have indicated that wolf populations have been increasing in Washington since 2002 (Washington State Department of Fish and Wildlife 2011).

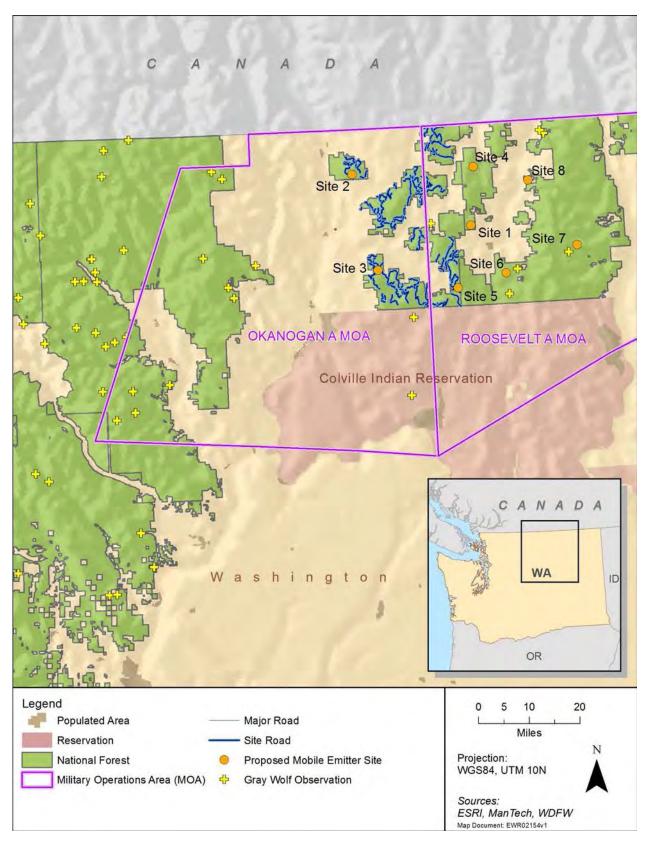


Figure 3.2-4: Gray Wolf Observations in the Proposed Action Area

Habitat. Wolves are habitat generalists and can occupy almost any habitat where adequate prey is available and human-caused mortality is limited (Washington State Department of Fish and Wildlife 2011). Common wolf habitats include conifer forests, mixed forests, grasslands, shrubland, and hardwood forests. In the northwest, dens were most commonly located within 31 mi. (50 km) of the northern tree line, which resulted in maximum availability of caribou during the denning and pup rearing period (NatureServe 2013).

Occurrence in the Study Area. In 2008, wolves and wolf pups began to naturally return to northeastern Washington from packs in British Columbia. Wolves are likely to occur in the northeastern portion of the project area, especially in the Okanogan MOA (Washington State Department of Fish and Wildlife 2013). However, the proposed locations of the mobile emitters would be located within the range of the Rocky Mountain DPS (the population segment east of Highway 97 in eastern Washington) which has been delisted.

3.2.3.4 Birds

This section addresses birds that could occur in the Olympic Peninsula portion and the north-central and northeastern Washington portion of the project area. A general description of each portion of the project area is presented, followed by a species description, habitat, and brief life history of threatened or endangered species within that portion of the Study Area.

3.2.3.4.1 Olympic Peninsula

Mixed forests provide excellent habitat for perching birds. The vegetation in the Olympic Peninsula is dominated by 60–100-year-old Douglas fir trees, and some firs may be well above 150 years old. A number of neotropical migratory birds breed primarily in conifer forest and winter south of Washington. These migratory birds include olive-sided flycatchers (*Contopus cooperi*), Cassin's vireo (*Vireo cassinii*), Townsend's warbler (*Dendroica townsendii*), and the western tanager (*Piranga ludoviciana*). Those birds that are more likely to breed in broadleaf forests include black-headed grosbeak (*Pheucticus melanocephalus*), black-throated gray warblers (*Dendroica nigrescens*), and the warbling vireo (*Vireo gilvus*). Species that may breed in either forested habitat include rufous hummingbirds (*Selasphorus rufus*), Pacific-slope flycatchers (*Empidomax difficilis*), Swainson's thrush (*Catharus ustulatus*), house wrens (*Troglodytes aedon*), orange-crowned warblers (*Vermivora celata*), and the Wilson's warbler (*Wilsonia pusilla*) (U.S. Department of the Navy 2010). Herons and egrets also occur within the Olympic peninsula portion of the study area. Birds of prey that occur in the area include numerous hawk species, bald eagles (*Haliaeetus leucocephalus*), ospreys (*Pandion haliaetus*), peregrine (*Falco peregrinus*), and other falcons (*Falco sp.*).

The Regional Forester's Sensitive Species List for the Olympic National Forest includes the common loon (*Gavia immer*), American peregrine falcon (*Falco peregrines anatum*), the bald eagle, and the harlequin duck (*Histrionicus histrionicus*). Birds that are also Management Indicator species are the bald eagle, northern spotted owl (*Strix occidentalis caurina*), pileated woodpecker (*Dryocopus pileatus*), and various other woodpecker species (Hamer Environmental 2006). The Regional Forester's Sensitive Species List of species and indicator species are listed in Appendix A. Three federally listed species are found in the Olympic Peninsula portion of the project area: the threatened northern spotted owl (*Strix occidentalis caurina*), the threatened marbled murrelet (*Brachyramphus marmoratus*), and the snowy plover (*Charadrius nivosus*). However, the snowy plover is discounted from further analysis because activities near Pacific Beach will be localized to the fixed emitter site, and the emitter is directional and will not be pointed at the beach, but rather into the air. Because snowy plovers stay close to the beach while foraging and typically fly at low altitudes, they are not expected to overlap with the electromagnetic

beam from the fixed emitter. Subsequently, the activities near the beach containing snowy plover habitat will not impact biological resources on the beach. A description, along with the habitat and brief life history of these threatened species, excluding the snowy plover, is included below.

Northern Spotted Owl

General Description. The northern spotted owl is a medium-sized, dark brown owl with a barred tail, white spots on the head and breast, and dark brown eyes surrounded by prominent facial disks. Males and females have similar plumage, but females typically weigh 10–20 percent more than males. The spotted owl is a relatively long-lived bird; produces few, but large, young; invests significantly in parental care; experiences later or delayed maturity; and exhibits high adult survivorship. Spotted owls do not typically reach sexual maturity until after 2 years of age, and when they pair, they are monogamous. Adult females lay an average of two eggs per clutch with a range of one to four eggs. Spotted owl pairs do not typically nest every year, nor are nesting pairs successful every year. Spotted owls are mostly nocturnal, but they may forage opportunistically during the day (Oregon Fish and Wildlife Service 2012).

Status, Population Trends, and Threats. The northern spotted owl was listed in 1990 (55 FR 26114) as threatened throughout its range primarily due to loss and adverse modification of suitable habitat as a result of timber harvesting, habitat changes that are exacerbated by catastrophic events such as fire, volcanic eruption, disease, and wind storms. Recent reviews have more specifically identified competition with the barred owl (*Strix varia*) (U.S. Fish and Wildlife Service 2011c), and fire in the relatively dry east Cascades and Klamath provinces of California and Oregon (where other northern subspecies occur) as greater threats than previously considered. New potential threats of unknown magnitude to the subspecies include West Nile virus and the sudden oak death tree disease (U.S. Fish and Wildlife Service 2011c). Populations of the northern spotted owl are declining over time. This trend is most evident in Washington (Anthony et al. 2004).

Distribution. The distribution of the northern subspecies (there are also California and Mexican subspecies with distributions outside the study area) of the northern spotted owl includes southwestern British Columbia, western Washington and Oregon, and northwestern California. The range of the northern spotted owl is divided into 12 provinces from Canada to northern California and from the Pacific Coast to the eastern Cascades. Over half of the nesting/roosting habitat occurs in the central (core) portions of the owl's range, within the Klamath Mountain provinces of Oregon and California (27 percent) and the western Cascades of Oregon (26 percent) (Davis et al. 2011).

Habitat. Northern spotted owls generally inhabit older forested habitats that are characterized by dense canopy closure because they contain the structural characteristics required for nesting, roosting, and foraging. Although they are known to nest and roost and feed in a wide variety of habitats, northern spotted owls prefer a multi-layered, multi-species canopy with moderate to high canopy closure. Typically, forests do not attain these characteristics until they are at least 150–200 years old (Oregon Fish and Wildlife Office 2012). Northern spotted owl critical habitat in the Olympic Peninsula is shown in Figure 3.2-5.

Occurrence in the Study Area. Northern spotted owls are particularly rare in the Cascade Mountains of northern Washington, and the Coast Ranges of southwest Washington and northwest Oregon. However, a large and virtually isolated population persists on the Olympic Peninsula. This population of northern spotted owl may be found throughout the Olympic Peninsula portion of the project area (Oregon Fish and Wildlife Office 2012).

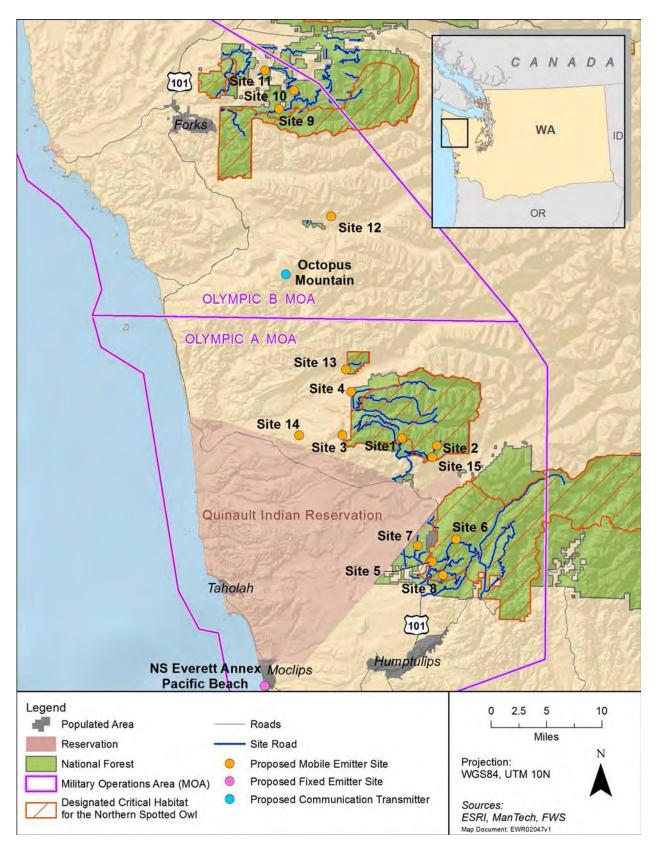


Figure 3.2-5: Northern Spotted Owl Critical Habitat in the Olympic Peninsula

Marbled Murrelet

General Description. The marbled murrelet is a small alcid with sooty brown to brownish-black upper parts, rusty margins on the back feathers, and reddish scapulars (Carter and Stein 1995). During the breeding season it has dark brown to blackish upperparts and a white belly and throat that are greatly mottled. During the winter the upperparts become gray, dark marks form on the sides of the breast and a white ring develops around the eye. Males and females are similar in appearance and size. Juveniles are similar to the adult winter plumage, but with dusky mottling on the under-parts (NatureServe 2013).

Status, Population Trends, and Threats. The marbled murrelet is listed as threatened under ESA (57 FR 45328), and has designated critical habitat in the Olympic Peninsula portion of the project area (61 FR 26256). Marbled murrelet populations have experienced significant population declines in the Pacific Northwest, primarily because of the removal of essential habitat by logging and coastal development (Wahl et al. 2005). Fisheries, especially gill-net fisheries, and oil spills have also contributed to population declines. The marbled murrelet population in the Olympic Peninsula is a part of the Conservation Zone 2 of 6 that are designated for the bird. In Conservation Zones 1 through 5 (northern California through Washington), there are an estimated 17,700 birds in the population, with the lowest average density among the five zones located on the outer coast of Washington (U.S. Fish and Wildlife Service 2009).

Distribution. The marbled murrelet occurs only in the north Pacific ranging from the Aleutian archipelago across southern Alaska and south as far as Santa Cruz County in central California (U.S. Department of the Navy 2006). Critical habitat areas are found on lands beneath the Olympic MOA, and may be near mobile emitters. However, because mobile emitters are only found on disturbed roads, and will operate from cleared sites, and because marbled murrelets prefer heavy canopy areas (Figure 3.2-6) (U.S. Fish and Wildlife 2009).

Habitat. Marbled murrelets spend most of their lives in the marine environment where they forage in near-shore areas and consume a diversity of prey species, including small fish and invertebrates. Aside from the oceanic portion of their lives, they come inland to nest. In their terrestrial environment, the presence of platforms (large branches or deformities) used for nesting in trees is the most important characteristic of their nesting habitat. Nesting occurs from the Aleutian Islands south through British Columbia, Washington, and Oregon, and into central California (U.S. Fish and Wildlife Service 2011d). The species' wintering range is poorly documented, but includes most of the marine areas used in the breeding season (Nelson 1997). Marbled murrelet critical habitat in the Olympic Peninsula is shown in Figure 3.2-6.

Occurrence in the Study Area. Marbled murrelets spend the majority of their lives on the ocean, but come inland to nest. They generally nest in old-growth forests, characterized by large trees, multiple canopy layers, and moderate to high canopy closure. These forests are located close enough to the marine environment for the birds to fly to and from nest sites. Nests have been found inland from the coast up to a distance of 50 mi. in Washington State. With many of the emitter sites in the Olympic Peninsula project area within 50 mi. of the Washington coastline, it is possible that nesting habitat overlaps with the Olympic Peninsula portion of the project area. However, mapping done by the Washington Department of Fish and Wildlife indicates that marbled murrelet nesting habitat may occur approximately 3,280.8 ft. (1,000 m) away from the fixed emitter site at Building 104 at NS Everett Annex Pacific Beach (Figure 3.2-6) (Washington Department of Fish and Wildlife emitters driving on logging or paved roads in the action area (Raphael et al. 2011), and murrelets are unlikely to create nests near these sites because these

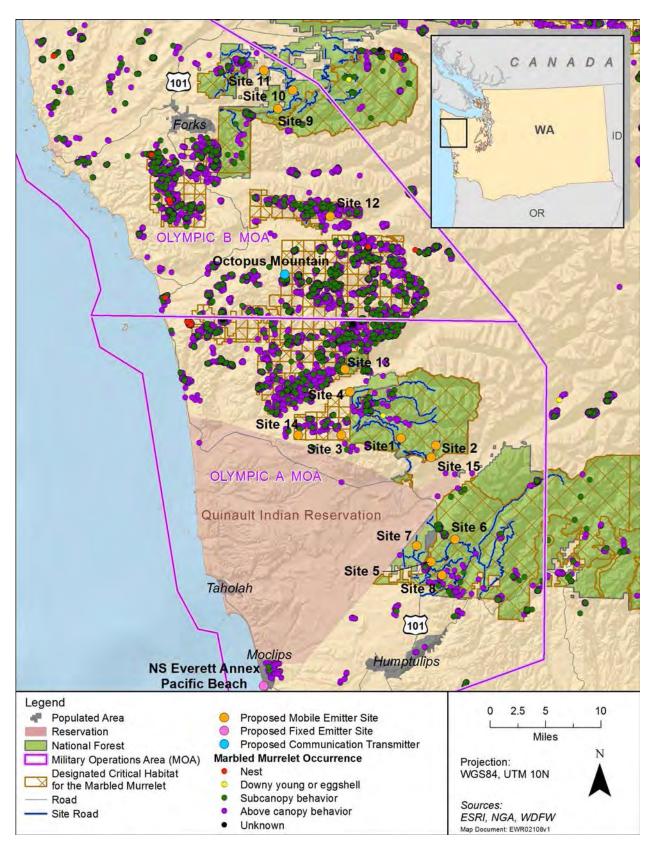


Figure 3.2-6: Marbled Murrelet Critical Habitat and Nesting Habitat in the Olympic Peninsula

areas are cleared and murrelets prefer heavy canopy areas for nesting.

3.2.3.4.2 North-Central to Northeastern Washington

The extensive shrublands of northeastern Washington provide excellent habitat for perching birds. The vegetation is dominated by 60–100-year-old Douglas fir trees. A number of neotropical migratory birds breed primarily in conifer forest, and winter to the south. These migratory birds include olive-sided flycatcher (*Contopus cooperi*), Cassin's vireo (*Vireo cassinii*), Townsend's warbler (*Dendroica townsendii*), and western tanager (*Piranga ludoviciana*). Those that are more likely to breed in broadleaf forests include black-headed grosbeak (*Pheucticus melanocephalus*), black-throated gray warbler (*Dendroica nigrescens*), and warbling vireo (*Vireo gilvus*). Species that may breed in either forested habitat include rufous hummingbird (*Selasphorus rufus*), Pacific-slope flycatcher (*Empidomax difficilis*), Swainson's thrush (*Catharus ustulatus*), house wren (*Troglodytes aedon*), orange-crowned warbler (*Vermivora celata*), and Wilson's warbler (*Wilsonia pusilla*) (U.S. Department of the Navy 2010).

The Regional Forester's List of Sensitive Species in this region includes the American Peregrine Falcon (Falco peregrinus anatum), the bald eagle (Haliaeetus leucocephalus), the common loon (Gavia immer), the gray flycatcher (*Empidonax wrightii*), the great gray owl (*Strix nebulosa*), the harlequin duck (Histrionicus histrionicus), the Pacific fisher (Martes pennant pacifica), the sandhill crane (Grus canadensis), the sharp-tailed grouse (Tympanuchus phasianellus), and the white-headed woodpecker (Picoides albolarvatus). Management Indicator species in this region include the barred owl (Strix varia varia), the pileated woodpecker (Dryocopus pileatus), the three-toed woodpecker (Piocoides tridactylus), other primary cavity excavators, and the ruffed grouse (Bonasa umbellus). The Regional Forester's Sensitive Species List of species and indicator species are listed in Appendix A. One federally listed species is found in the northeastern portion of the project area, the threatened northern spotted owl (Strix occidentalis caurina). Northern spotted owls inhabit older forested habitats that contain the structural characteristics they require for nesting, roosting, and foraging; those characteristics are multilayered, multi-species canopies with moderate-to high-canopy closure. Critical habitat areas for the northern spotted owl are located in and adjacent to the southwest corner of the Okanogan MOA (Figure 3.2-7) (U.S. Department of the Navy 2010). However, the closest critical habitat area is well over 45 miles from the nearest proposed operating site (Site 3).

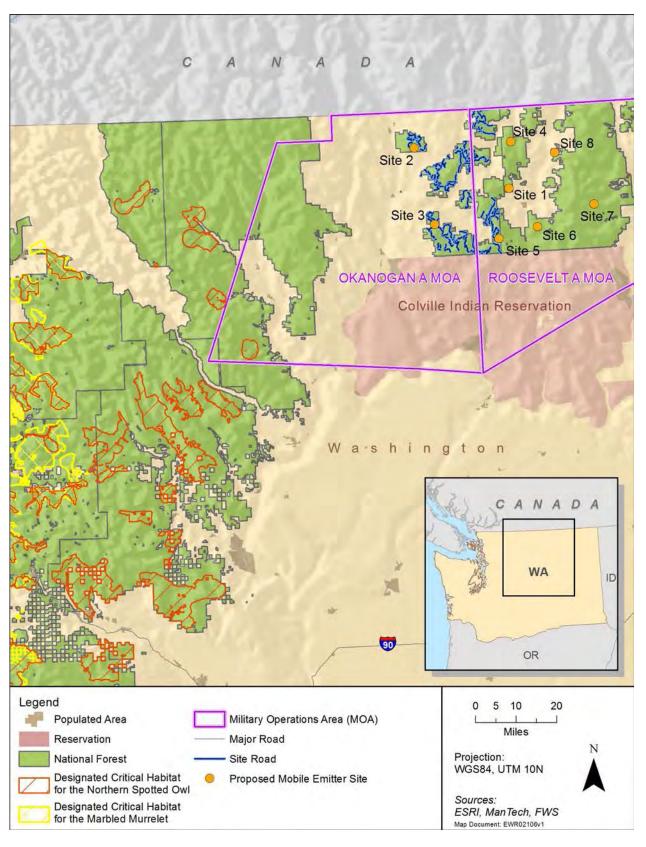


Figure 3.2-7: Northern Spotted Owl and Marbled Murrelet Critical Habitat In and Around the Okanogan A MOA

3.2.4 ENVIRONMENTAL CONSEQUENCES

The significance of potential impacts on biological resources are determined on the basis of the importance (i.e., legal, ecological, or scientific) of the resource; the portion of the resource that would be affected relative to its occurrence in the region; the sensitivity of the resource to existing and proposed activities; and the duration of ecological ramifications. Impacts on biological resources are significant if species or habitats of concern are adversely affected over relatively large areas or disturbances adversely affect the population or distribution of a species of concern.

This section analyzes the potential for impacts on biological resources from actions associated with the No Action Alternative, Alternative 1, and Alternative 2. Elements of Alternatives that could have impacts on biological resources include:

- Noise. Noise from vehicle travel, generators/operation of emitters, and temporary demolition/construction (during the renovation of Building 104 and the construction of the MRES tower), may disturb wildlife.
- **Electromagnetic Radiation.** The electromagnetic field created from the operation of the EW emitters during training activities may disturb wildlife that use electromagnetic fields for movement and orientation.

3.2.4.1 Determination of Significance

The impact analysis for biological resources considers effects of the Proposed Action on individual biological resources and populations. The analysis first looked at how individuals would respond to a stressor or combination of stressors and whether the response would affect the fitness of an individual. Fitness refers to changes in an individual's growth, survival, annual reproductive success, or lifetime reproductive success. If individual fitness is not affected, then no impacts to populations would be expected. The potential for impacts to occur at the population level depends on several things including whether individual fitness has been reduced, the number of individuals affected, the size of the affected population, and numerous life history and ecological factors.

The significance of impacts to wildlife is considered in the context of populations. A population is broadly defined as a group of biological resources (vegetation or wildlife) of one species that interbreed and live in the same place at the same time. The geographic scale used to define a particular wildlife population is influenced by species-specific life history characteristics such migratory and breeding behavior, as well as ecological factors such as habitat availability and barriers to migration or dispersal. These species-specific characteristics and ecological factors are discussed in more detail in Section 3.2.3 (Affected Environment). In particular, impacts to special status wildlife species were considered because populations of these species have declined historically or are currently declining on a regional or national level.

Impacts to wildlife are determined significant if the fitness of individual animals were affected directly or indirectly to the extent that populations would decline or become unstable. For an outcome to be biologically significant to a population, it must have a measurable impact on the population and/or its habitat which could reasonably be expected to affect its stability, and as a result influence a population's viability. The scientific limitations associated with predicting the responses of individuals and populations to stressors create a relatively high degree of uncertainty. Accordingly, a conservative approach was used in making significance determinations when the level of uncertainty was considered high.

3.2.4.2 No Action Alternative

Under the No Action Alternative, very limited EW training, without the enhanced capability of fixed and mobile emitters, would continue to be conducted in the NWTRC and intermediate level EW training for certification would continue to occur at the Mountain Home Air Force Base approximately 400 nm southeast of NASWI. Therefore, no significant impacts would occur as a result of implementation of the No Action Alternative. Pursuant to the ESA, the No Action Alternative will have no effect on ESA-listed species that may occur in the Study Area.

3.2.4.3 Alternative 1

All activities under Alternative 1 occur within the Olympic Peninsula portion of the project area. The activities would occur as described under Section 2.1.1.4 and Section 2.2.3.2. As discussed in the Affected Environment section, the ESA-listed bird species that may occur in this portion of the project area are the northern spotted owl, and the marbled murrelet. Critical habitat has been designated for both species, and the Proposed Action overlaps with this critical habitat (Figure 3.2-5 and Figure 3.2-6). The two stressors that could impact the birds are noise and electromagnetic radiation.

3.2.4.3.1 Noise

Vehicle Noise

Under Alternative 1, and in accordance with the concept of operations as described in Section 2.1.1.4, vehicle noise would only occur on established public roads and forestry roads. Although pass-by noise from individual vehicles would be audible in the immediate vicinity of these roads, the contribution of the intermittent transits to the overall noise environment would be no more than incremental, as they are typically only in operation twice a day, and only impact a fixed location for a brief period.

Generator/Emitter Noise

Under Alternative 1, the fixed emitter and each mobile emitter could be in use for up to 9 hours per day (Table 2.1-1). Noise from generators emanates from stationary positions, and as such, biological resources with ranges that overlap with mobile emitter operational sites would experience steady noise during the period of operation.

Fixed Emitter Generator Noise. The generator at Building 104 at NS Everett Annex Pacific Beach would only be used in the event of a power outage, as the emitter will receive its power from the building itself. The specifications of the backup generator at Building 104 state that it shall not generate acoustical noise that exceeds 80 decibels, A-weighted (dBA) at a distance 6 ft. from the unit as dictated by the Kohler October 1992 Generator Division Report #K239DT-167. Subsequently, the sound level of this generator at or greater than 500 ft. (152.4 m) would be between 38 and 44 dBA. This contribution to the overall noise level would be low. Additionally, considering the predicted low frequency of utilization of this generator (back-up utilization only), the fixed nature of the generator on Building 104, and that Building 104 is already in a disturbed habitat with the area physically separated from adjacent habitat by existing development and the town of Pacific Beach, biological resources would not be impacted by this stationary generator's noise.

Mobile Emitter Generator Noise. In order to power the mobile emitters, 10 kilowatt (kW) generators, which are housed within the mobile emitter units, will be used and operated in accordance with the discussion in Section 2.1.1.3. The generators selected to power the mobile emitters have specifications that state they meet National Park Service sound level requirements (60 dBA at 50 ft.) for National Park use. The generators will be encased in steel and have mufflers on the exhaust, both of which offer an

increased level of sound attenuation and are both being utilized to create a corresponding drop in noise levels to approximately 42 dBA at 50 ft. Additional attenuation may occur due to the dense vegetation in the immediate vicinity of some of the training sites where the emitters would be operating from. Studies have shown that a break in the line of sight between the noise source and the receptor can result in a 5 dB reduction. Dense vegetation can reduce noise levels by as much as 5 dB for every 100 ft. (30.5 m) of vegetation, up to a maximum reduction of 10 dB over 200 ft. (60.9 m) (U.S. Department of Transportation 1995). Subsequently, with muffling and attenuation factors, the sound level of this generator at 50 ft. (15.3 m) is estimated at or near ambient noise levels and the sound level at 100 ft. (30.5 m) is estimated to be below the expected ambient noise level (the Olympic National Forest programmatic biological assessment uses an estimated ambient level of 40 dBA for undisturbed forested areas [U.S. Department of the Interior 2003]).

Temporary Demolition/Construction Noise

Under Alternative 1, renovations would be completed on Building 104 at NS Everett Annex Pacific Beach to accommodate the fixed emitter and work stations (see Figure 1-4). Renovation activities (demolition and construction) would be a temporary source of daytime sound. All renovation would be completed utilizing typical construction equipment (typical sound levels presented in Table 3.3-2). Since the sound-generating events from renovation activities would be intermittent, the contribution of renovation to the overall noise environment would be low. Increased noise levels from construction may cause wildlife to leave the area; however, because the potential disturbance is intermittent and will not continue once the demolition/construction effort is complete, any biological resources that utilize the area would likely return. The number of biological resources in the Building 104 region of the project area impacted by sound from renovation activities under Alternative 1 is expected to be low, and only in areas immediately adjacent to the renovation activities. The area immediately adjacent to the proposed location of the Building 104 renovations is within a fenced area (similar to a fenced residential area), which physically separates the renovation zone from adjacent vegetation. With this area cordoned off by fencing, it is unlikely that mammals would be able to approach the renovation site at distances close enough to evoke responses. The fenced area has no available nesting habitat, and adjacent nesting habitat occurs in areas where received sound levels would not be in excess of ambient noise conditions.

As indicated in Table 3.3-2, at distances of 500 ft. (152.4 m), the majority of expected noise levels from renovation equipment are between 55 and 65 dB. The fenced off area (and thus lack of available habitat) ends at a distance of approximately 200 ft. (61 m) from the renovation zone.

Vegetation, Invertebrates, Amphibians, Reptiles, and Other Non-Listed Birds and Mammals

These disturbances from vehicle noise, generator/emitter noise, and temporary renovation noise are expected to be minimal, short term, and recoverable based on: (1) relatively low intensity of the impacts, (2) localized nature of the impacts on pre-disturbed areas, (3) infrequent nature of the impacts due to the spread-out nature of the sites, and (4) the brief duration of the activities. For these reasons, long-term consequences to individual vegetation, invertebrates, amphibians, reptiles, and other non-listed birds and mammals or their populations are not expected to result from proposed training activities. The Proposed Action will have no direct or indirect changes that would have a considerable impact on habitat.

ESA-Listed Birds

Marbled murrelets and Northern spotted owls in the project area may be temporarily disturbed by noise associated with the Proposed Action. While owls and murrelets may be disturbed by a wide variety of human activities, the USFWS has anticipated that harassment (or "take") would occur when the species

exhibit behavior that suggests that the safety or survival of the species is at risk, or that a reproductive effort is potentially lost or compromised (U.S. Fish and Wildlife Service 2006). These behaviors could include species flushing from the nest during incubation, brooding, or fledging, all of which could lead to egg failure or reduced juvenile survival. Abandonment of the nest during a feeding or delaying a feeding could also lead to reduced survival of the juvenile. Recent biological opinions for forest management activities in the Olympic National Forest have noted that these behaviors are likely to occur when (1) aircraft noise exceeds 92 dBA Sound Exposure Level (SEL) at a nest site, or aircraft approach within a distance of 110 yards (yd.), whichever is greater; and (2) ground-based activity occurs during the nesting season within 100 m (110 yd.) of a nest site (U.S. Fish and Wildlife Service 2013).

Parris and Schneider (2008) indicated that high traffic noise and traffic volume were responsible for decreases in the presence of some avian species in roadside habitats. It is unlikely that a single transit by a mobile emitter would evoke anything other than a short-term behavioral response. Further, a single transit by a mobile emitter on an established road would not generate noise levels that meet or exceed the criteria established by USFWS as those that could put the safety or survival of an avian species at risk. Short-term and negligible impacts to wildlife may result from proposed training activities within the Study Area (vehicle noise, generator/emitter noise, and temporary construction noise). Furthermore, due to the location of proposed activities in an area already subjected to recurring noise disturbances, implementation of Alternative 1 would not result in significant impacts to marbled murrelets or northern spotted owls. Pursuant to the ESA, vehicle noise, generator/emitter noise, and temporary renovation noise associated with activities proposed under Alternative 1 may affect, but are not likely to adversely affect the critical habitat of the marbled murrelet and the northern spotted owl.

ESA-Listed Mammals

Mammals that are ESA-Listed should not be present in the Study Area under Alternative 1. Therefore, noise associated with the activities proposed under Alternative 1 will have no effect on ESA-listed mammals.

3.2.4.3.2 Electromagnetic Radiation

Under Alternative 1, the fixed emitter and each mobile emitter could be in use for up to 9 hours per day (Table 2.1-1). As presented in Chapter 1, emitters would be energized in accordance with the training scenario. The emitter may be energized for short periods of time throughout the training activity or continuously throughout the entire time the aircraft is airborne, depending upon the training scenario. Electromagnetic radiation is a form of environmental disturbance that may impact wildlife in various ways depending on type of radiation, duration of exposure, and the species of the receiving animal. Effects on birds may include reduced nesting success (Fernie and Reynolds 2005, Balmori 2009) and various behavioral and physiological responses to electromagnetic fields (Fernie et al. 2000, Fernie and Bird 2001), such as disruption of normal sleep-wake cycles through interference with pineal gland and hormonal imbalance. Salford et al. (2003) and Marks et al. (1995) report various effects on mammals from electromagnetic exposure, including changes in alarm and aversion behavior, deterioration of health, reproductive problems, and changes in normal sleep wake patterns. Nishimura et al. (2010) reported response in lizards to low-frequency electromagnetic fields. Experiments and field observations in these studies were based on continual and long-duration exposure. However, as standard practice, should an individual/individuals or animals persist in the area while a training event is occurring, the mobile emitter crews will cease the training (de-energize the emitter and stow for travel), and if need be, relocate to another pre-selected training site.

Two types of mobile emitters will be used under Alternative 1. The first operates between 6 and 8 GHz with an approximate peak transmit power of 100 kW. The second operates between 4 and 8 GHz with an approximate peak transmit power of 3 kW. At these operational settings, it is not expected that wildlife, notably birds, would be impacted by the radiated energy. Bruderer et al. (1999) investigated flight patterns of birds crossing the beam of a 9 GHz tracking radar, which had an approximate peak transmit power of 150 kW. Bruderer tracked individual birds using a constant radar source, tracking while switching the radar source on and off, and tracking while turning on a light source that was pointed at the flying bird. The study shows that the beam of a strong searchlight influenced the flight behavior of migrating birds, whereas the beam of an X-band tracking radar did not. Additionally, opportunistic observations on other mammals and fowl, such as rabbits and chickens, in close proximity to the tracking radar indicated no behavioral responses to the radar emissions.

Vegetation, Invertebrates, Amphibians, Reptiles, and Other Non-Listed Birds and Mammals

The effects of this radiation on vegetation, invertebrates, amphibians, reptiles, and non-listed birds and mammals can be expected to be minor for the following reasons: (1) the source of electromagnetic radiation discussed in this EA does not expose wildlife species to constant radiation; in other words, no area of the project area is continuously saturated with electromagnetic fields because six of the emitters are mobile, and the stationary emitter is not constantly running; (2) beams of electromagnetic radiation (e.g., from EW training) may expose birds in flight to increased levels of radiation; however, the birds in flight would be moving through the area and potentially out of the area of the main beam, once again keeping them from continuous or long-duration exposure (especially since non-soaring birds have relatively quick airspeeds); and (3) the beam pattern emitted is directional, which minimizes the area exposed to radiation. Electromagnetic radiation may have an impact on vegetation, invertebrates, amphibians, reptiles, and non-listed birds and mammals under Alternative 1; however, it is unlikely that vegetation, invertebrates, amphibians, reptiles, and non-listed birds and mammals under second mammals would be constantly exposed to electromagnetic radiation, and therefore negative effects are less likely to occur.

ESA-Listed Birds

The impact from electromagnetic radiation is expected to be minimal, short term, and recoverable based on: (1) the source of electromagnetic radiation discussed in this EA does not expose wildlife species to constant radiation; in other words, no area of the project area is continuously saturated with electromagnetic fields because six of the emitters are mobile, and the stationary emitter is not constantly running; (2) beams of electromagnetic radiation (e.g., from EW training) may expose birds in flight to increased levels of radiation; however, the birds in flight would be moving through the area and potentially out of the area of the main beam, once again keeping them from continuous or long-duration exposure (especially since non-soaring birds have relatively quick airspeeds); and (3) the beam pattern emitted is directional, which minimizes the area exposed to radiation. For these reasons, long-term consequences to individual marbled murrelets and northern spotted owls or populations are not expected to result from proposed training activities. The proposed action does not cause direct or indirect changes that would have a considerable impact on the critical habitat in the Study Area. Therefore, electromagnetic radiation from training activities may affect but is not likely to adversely affect the marbled murrelet or northern spotted owl or their critical habitat.

ESA-Listed Mammals

ESA-Listed mammals should not be present in the Study Area under Alternative 1. Therefore, the electromagnetic radiation from the proposed action under Alternative 1 will have no effect on ESA-listed mammals.

3.2.4.4 Alternative 2

Under Alternative 2, all of the activities proposed under Alternative 1 would occur. Additionally, Alternative 2 proposes the use of three additional mobile emitters in the Roosevelt and Okanogan MOAs. The same activities that are proposed in the Olympic MOA would occur in the Okanogan and Roosevelt MOAs as described in Chapter 2. As presented in the Affected Environment section, the ESA-listed mammal and bird species that may occur in this portion of the project area are the grizzly bear, Canada lynx, woodland caribou, gray wolf, northern spotted owl, and marbled murrelet.

3.2.4.4.1 Noise

Vehicle Noise

Under Alternative 2, six mobile emitters (utility truck modified with emitter enclosure) would be available to be driven to separate locations within the Olympic, Okanogan, and/or Roosevelt MOAs. Three of the mobile emitters would be located within the Olympic Peninsula, while the other three would be located in the Okanogan and Roosevelt MOAs. The vehicles would operate as described under Alternative 1.

Generator/Emitter Noise

Under Alternative 2, the fixed emitter and each mobile emitter could be in use for up to 9 hours per day (Table 2.1-2). Noise from generators emanates from stationary positions, and biological resources with ranges that overlap with mobile emitter operational sites would experience steady noise during the period of operation. At Building 104, impacts from generator noise will be the same as described in Alternative 1.

Similar to Alternative 1, generator noise associated with mobile emitters are the main source of sound during operations, and may be audible in the immediate vicinity of the emitter. At distances at or greater than 100 ft. (15.3 m), their contribution to an elevated overall noise level would be low and should not have a significant effect on biological resources. The noises from generators emanate from nonrandom positions, and biological resources with home ranges that do not overlap with mobile emitter roads will experience very different noise intensities depending on their exact ranges.

Temporary Demolition/Construction Noise

Under Alternative 2, the same renovations as described for Alternative 1 would be done on Building 104 at NS Everett Annex Pacific Beach to accommodate the fixed emitter, MEWTS, and work stations (see Figure 1-4), and the communications transmitter at Octopus Mountain would be installed and operated. No additional renovation activities are proposed under Alternative 2.

Vegetation, Invertebrates, Amphibians, Reptiles, and Other Non-Listed Birds and Mammals

Under Alternative 2, the disturbances from vehicle noise, generator/emitter noise, and temporary construction noise are expected to be minimal, short term, and recoverable based on: (1) relatively low intensity of the impacts, (2) localized nature of the impacts on pre-disturbed areas, (3) infrequent nature of the impacts due to the spread-out nature of the sites, and (4) the brief duration of the activities. For these reasons, long-term consequences to individual vegetation, invertebrates, amphibians, reptiles, and other non-listed birds and mammals or their populations are not expected to result from proposed training activities. The proposed action will have no direct or indirect changes that would have a considerable impact on habitat.

ESA-Listed Birds

As described for Alternative 1, despite the addition of some new training locations, impacts are expected to be minimal, short term, and recoverable based on the: (1) short-term behavioral response; (2) localized nature of the impacts on roads that already emanate noise; (3) infrequent nature of the impacts due to the spread-out nature of the sites; and (4) the brief duration of the activities, as the generators will only be on while the vehicle has stopped and is at a site. No additional impacts are expected beyond those described in the Alternative 1. Pursuant to the ESA, vehicle noise, generator/emitter noise, and temporary construction noise associated with activities proposed under Alternative 2 may affect, but are not likely to adversely affect, marbled murrelets or northern spotted owls in the Study Area. The activities would have no effect on the critical habitat of the marbled murrelet and the northern spotted owl.

ESA-Listed Mammals

Grizzly Bear. Studies have shown that grizzly bears may avoid areas of human activity (Archibald et al. 1987). However, recent studies have shown that bears do not necessarily avoid roadways, unless the traffic volume or associated noise is elevated (McCown et al. 2009; Phillips et al. 2010; Northrup et al. 2012). A single transit by a mobile emitter on forestry roads is not expected to reach levels that would cause avoidance of the area by bears. Grizzly bears in the immediate vicinity of mobile emitter sites may vacate the area due to generator noise (Archibald et al. 1987). If grizzly bears are present prior to the arrival of a mobile emitter, it is likely that they will relocate prior to any activation of the emitter, which would reduce any potential acoustic impact. Under Alternative 2, vehicle noise and generator noise from mobile emitters may affect, but are not likely to adversely affect grizzly bears.

Canada Lynx. The habitat surrounding the mobile emitter sites is unlikely to be suitable to support populations of Canada lynx, although individual lynx could potentially move through the area while dispersing. Any potential occurrences of lynx within the study area would be a rare transitory movement by individual lynx, at most. Additionally, lynx occur in areas where deep snow is present during much of the year. No snow plowing of roads will occur under the proposed action, and any area inaccessible due to snow would not be used, further reducing the probability that lynx would occur near emitters. Given the low probability of lynx occurrence in the area, under Alternative 2, vehicle noise and generator noise from mobile emitters may affect, but are not likely to adversely affect Canada lynx.

<u>Other ESA-Listed Species</u>. As indicated in the species descriptions, woodland caribou and gray wolves (individuals or populations) are not anticipated to overlap with the proposed emitter locations. Given this lack of overlap, under Alternative 2, vehicle noise and generator noise from mobile emitters would have no effect on woodland caribou and gray wolves. There would be no impact to the critical habitat of the woodland caribou as the study area does not overlap with either designated habitat.

3.2.4.4.2 Electromagnetic Field

Under Alternative 2, the Navy would have a total of six mobile emitters. There would be three for the activities in the Olympic MOAs as described in Alternative 1 and three for activities in the Okanogan and Roosevelt MOAs. On average, the fixed and mobile emitters would provide service for 19 events a day, totaling about 72 hours of operation per day (Table 2.1-2). In order to power the mobile emitters, 10 kW generators will be used, which are housed within the mobile emitter unit. Emitters would be energized in accordance with the training scenario. The emitter may be energized for short periods of time throughout the training activity or continuously throughout the entire time the aircraft is airborne, depending upon the training scenario. Should an individual/individuals or animals remain in the area while a training event is occurring, the mobile emitter crews will cease the training (de-energize the

emitter and stow for travel), and if need be, relocate to another pre-selected training site.

Vegetation, Invertebrates, Amphibians, Reptiles, and Other Non-Listed Birds and Mammals

The effects of this radiation on vegetation, invertebrates, amphibians, reptiles, and non-listed birds and mammals can be expected to be minor for the same reasons as stated under Alternative 1. Electromagnetic radiation may have an impact on vegetation, invertebrates, amphibians, reptiles, and non-listed birds and mammals under Alternative 2; however, it is unlikely that vegetation, invertebrates, amphibians, reptiles, and non-listed birds and mammals would be constantly exposed to electromagnetic radiation, and therefore negative effects are less likely to occur.

ESA-Listed Birds

The impact from electromagnetic radiation is expected to be minimal, short term, and recoverable based on: (1) the source of electromagnetic radiation discussed in this EA does not expose wildlife species to constant radiation; (2) beams of electromagnetic radiation may expose birds in flight to increased levels of radiation; however, the birds in flight would be moving through the area and potentially out of the area of the main beam, once again keeping them from continuous or long-duration exposure; and (3) the beam pattern emitted is directional, which minimizes the area exposed to radiation. For these reasons, long-term consequences to individual marbled murrelets and northern spotted owls, or populations are not expected to result from proposed training activities. The proposed action in the Training Study Area will have no direct or indirect changes that would have no effect on the critical habitat in the Study Area. Therefore, the activities would have no effect on the critical habitat of the marbled murrelet and the northern spotted owl in the Olympic Peninsula, and will have no effect when they are conducted in the north-central and northeastern portion of the Study Area. Under Alternative 2, electromagnetic radiation from mobile emitters may affect but is not likely to adversely affect the marbled murrelet and the northern spotted owl.

ESA-Listed Mammals

The impact from electromagnetic radiation is expected to be minimal, short term, and recoverable based on: (1) the source of electromagnetic radiation discussed in this EA does not expose mammal species to constant radiation; (2) beams of electromagnetic radiation is directed at the sky where mammals will not normally occur; (3) the beam pattern emitted is directional, which minimizes the area exposed to radiation. Under Alternative 2, electromagnetic radiation from mobile emitters may affect but is not likely to adversely affect grizzly bears and Canada lynx. As indicated in the species descriptions, woodland caribou and gray wolves (individuals or populations) are not anticipated to overlap with the proposed emitter locations. Given this lack of overlap, under Alternative 2, electromagnetic radiation from woodland caribou and gray wolves. There would be no impact to the critical habitat of the Canada lynx or woodland caribou, as the Study Area and proposed sites do not overlap with either designated habitat.

3.2.4.5 Summary of Effects

Table 3.2-2 summarizes the determination of effect on ESA-listed species in the Study Area.

Species/		Navy Effect Determination		
Species/ Critical Habitat	Status	No Action Alternative	Alternative 1	Alternative 2
Birds				
Northern Spotted			May affect not likely to adversely affect/	May affect not likely to adversely affect/
Owl/Critical Habitat	Endangered	No effect	May affect not likely to adversely affect Critical Habitat	May affect not likely to adversely affect Critical Habitat
Marbled			May affect not likely to adversely affect/	May affect not likely to adversely affect/
Murrelet/Critical Habitat	Endangered	No effect	May affect not likely to adversely affect Critical Habitat	May affect not likely to adversely affect Critical Habitat
Mammals				
Grizzly Bear	Endangered	No effect	No effect	May affect not likely to adversely affect
Gray Wolf	Endangered	No effect	No effect	No effect
Woodland Caribou	Endangered	No effect	No effect	No effect
Canada Lynx	Endangered	No effect	No effect	May affect not likely to adversely affect

Table 3.2-2: Summary of Effect Determinations for ESA-listed Species

TABLE OF CONTENTS

3.3 Noise	3.3-1
3.3.1 INTRODUCTION TO SOUND	3.3-1
3.3.1.1 Sound Intensity	3.3-1
3.3.1.2 Sound Metrics	3.3-2
3.3.1.3 Time-Averaged Sound Levels	
3.3.1.4 Ambient Sound Guidance Documents	3.3-2
3.3.2 AFFECTED ENVIRONMENT	3.3-3
3.3.2.1 Olympic Peninsula	3.3-3
3.3.2.2 North-Central to Northeastern Washington	
3.3.2.3 Current Requirements and Management Practices	3.3-4
3.3.3 Environmental Consequences	3.3-4
3.3.3.1 Determination of Significance	3.3-4
3.3.3.2 No Action Alternative	3.3-4
3.3.3.3 Alternative 1	3.3-5
3.3.3.4 Alternative 2	3.3-7

LIST OF TABLES

TABLE 3.3-1: SOUND LEVELS OF SELECTED SOUND SOURCES AND ENVIRONMENTS	3.3-1
TABLE 3.3-2: TYPICAL CONSTRUCTION NOISE LEVELS	3.3-5

LIST OF FIGURES

There are no figures in this section.

This Page Intentionally Left Blank

3.3 NOISE

3.3.1 INTRODUCTION TO SOUND

This section addresses potential impacts on the human terrestrial environment in the vicinity of the Pacific Northwest EW range in Washington from sound generated by activities identified in the alternatives, including the Proposed Action. Potential impacts of sound on terrestrial biological resources are addressed in Section 3.2 (Biological Resources).

3.3.1.1 Sound Intensity

Sound intensity is expressed in decibels (dB), a logarithmic scale that compares the power of an acoustical signal to a reference power level. A sound level of zero dBs is defined as the threshold of human hearing. The human ear is not equally sensitive to all sound frequencies within the frequency range of human hearing; it cannot detect lower frequencies as well as it can detect higher frequencies. Thus, the "raw" sound intensity measured by mechanical devices is selectively weighted—or filtered—to simulate the non-linear response of the human ear. The A-weighting network is designed to duplicate the sensitivity of the human ear, and heavily discounts sound energy at low frequencies and at very high frequencies. These adjusted sound levels are termed "A-weighted" sound levels, denoted as dB(A) or simply dBA. The quietest environmental conditions yield sound levels of about 20 dBA. Typical night-time sound levels in quiet residential areas have a sound level of about 35–45 dBA. Normal speech has a sound level of about 60 dBA at a distance of about 1 m. A freight train passing by at about 15 m (49.2 ft.) yields a sound level of about 85 dBA. The human pain threshold is about 120 dBA (Table 3.3-1).

Source	Sound Level (dBA)	Human Perception of Loudness (relative to 70 dBA)
Military Jet Takeoff with afterburner at 50 ft. (15.2 m) Civil Defense Siren	130	Above Threshold of Pain
Commercial Jet Takeoff at 200 ft. (61 m)	120	Threshold of Pain 32 times as loud
Pile Driver at 50 ft. (15.2 m)	110	16 times as loud
Ambulance Siren at 100 ft. (30.5 m) Power Lawn Mower at 3 ft. (0.9 m)	100	Very Loud 8 times as loud
Motorcycle at 25 ft. (7.6 m) Propeller Plane at 1,000 ft. (304.8 m)	90	4 times as loud
Garbage Disposal at 3 ft. (0.9 m) Passenger car, 65 mph at 25 ft. (7.6 m)	80	2 times as loud
Vacuum Cleaner at 3 ft. (0.9 m) Living Room Stereo at 15 ft. (4.6 m)	70	Moderately Loud (Reference Loudness)
Normal Conversation at 5 ft. (1.5 m)	60	1/2 as loud
Light Traffic at 100 ft. (30.5 m)	50	1/4 as loud
Distant Bird Calls	40	Quiet 1/8 as loud
Soft Whisper at 5 ft. (1.5 m)	30	1/16 as loud
	0	Threshold of Hearing

Table 3.3-1: Sound Levels of Selected	Sound Sources and Environments
---------------------------------------	--------------------------------

Notes: dBA = decibels, A-weighted; ft. = feet; m = meter(s)

Source: Federal Interagency Committee on Noise 1992; U.S. Army 2005

3.3.1.2 Sound Metrics

Transient sound is defined as an "event having a beginning and an end where the sound temporarily rises above the background and then fades into it" (U.S. Army 2005). These types of sounds, measured in terms of Sound Exposure Level (SEL), are associated with vehicles driving by, aircraft overflights, or impulse noise. The SEL is based on two characteristics of transient sound, duration and intensity, where a long duration, low-intensity event can be as annoying as a high-intensity, shorter event. The SEL is the total acoustic energy in an event normalized to 1 second (U.S. Army 2005). This number represents all of the acoustic energy for the event in a 1-second period.

A continually varying sound level over a given period can be described as a single "equivalent" sound level (L_{eq}) that contains an amount of sound energy equal to that of the actual sound level. Thus, the L_{eq} is a measure of the average acoustic energy over a stated period. Equivalent sound levels can represent any length of time, but typically are associated with some meaningful period, such as an 8-hour L_{eq} for an office, or a 1-hour L_{eq} for a classroom lecture (U.S. Army 2005). The L_{eq} is averaged over a 1-, 8-, or 24-hour period. The L_{eq} is used to describe continuous sound sources and may be obtained by averaging sound levels over a selected period. This level is the estimation of the continuous sound level that would be equivalent to the fluctuating sound signal under consideration (U.S. Department of the Navy 1978). A L_{eq} that is a 24-hour average can also be termed the Day-Night Average Sound Level (DNL), with a caveat. The DNL is the average noise level over a 24-hour period. However, the noise between the hours of 10 p.m. and 7 a.m. is artificially increased by 10 dB. This noise is weighted to take into account the decrease in community background noise of 10 dB during this period.

3.3.1.3 Time-Averaged Sound Levels

Ambient sound standards regulate ambient sound levels through time-averaged sound level (L_{eq}) limits. Sound standards for land use compatibility established by DoD and civilian jurisdictions are expressed in terms of the DNL. Based on numerous sociological surveys and recommendations of federal interagency councils, the most common benchmark for assessing environmental sound impacts is a DNL of 65 dBA (Schomer 2005; Federal Interagency Committee on Noise 1992). Sound levels up to 65 dBA, DNL are considered to be compatible with land uses such as residences, transient lodging, and medical facilities. Appropriate sound mitigation is recommended for new development in areas where the DNL exceeds 65 dBA. A substantial increase in the number or intensity of intrusive sound events on nearby public or private land would indicate a substantial increase in distraction and interference with sound-sensitive activities.

3.3.1.4 Ambient Sound Guidance Documents

- Chief of Naval Operations Environmental Readiness Program Manual (M-5090.1) contains guidance for considering sound. Chapter 10 (Environmental Planning Under the National Environmental Policy Act and Executive Order 12114) and Chapter 11 (Environmental Readiness in the Acquisition Process) contain guidance for sound control and abatement of Navy shore activities.
- Planning in the Noise Environment (U.S. Department of the Navy 1978) provides compatibility criteria for various land uses.
- The U.S. Army Public Health Command (formerly Center for Health Promotion and Preventive Medicine [known as CHPPM]) has also developed DoD guidance for military operational noise, including Operational Noise Manual: An Orientation for Department of Defense Facilities (U.S. Army 2005).
- 49 U.S.C. 44715 (The Noise Control Act of 1972)

3.3.2 AFFECTED ENVIRONMENT

3.3.2.1 Olympic Peninsula

3.3.2.1.1 Sensitive Receptors

Noise-sensitive areas are those areas where noise interferes with normal activities associated with its use. Normally, noise-sensitive areas include residential, educational, health, religious structures and sites, parks, recreational areas (including areas with wilderness characteristics), wildlife refuges, and cultural and historical sites. In the context of facilities and equipment, noise-sensitive areas may include such sites in the immediate vicinity of operations, pursuant to the Noise Control Act of 1972. Users of designated recreational areas are considered sensitive receptors.

Sensitive receptors underlying the Olympic MOA are limited to populated areas near NS Everett Annex, Pacific Beach. Recreational users of USFS and WSDNR lands would also be considered sensitive receptors.

Lands directly north, east, and south of the Annex at Pacific Beach are private lands. Notable sensitive receptors include private residences approximately 492 ft. (150 m) from Building 104, which are the closest residences east of 1st Street North in Pacific Beach. Other sensitive receptors include the Pacific Beach Elementary School, which is approximately 2,000 ft. (610 m) to the southeast of Building 104.

3.3.2.1.2 Ambient Noise Conditions

The existing noise levels in the project area are influenced by traffic on Highway 101 and local roads, adjacent transmission lines, local industries, and other noise-generating activities. Ambient sounds near Building 104 within the coastal portion of the range are generated by natural sources, such as wind and surf; however, the primary sources of noise include transportation activities, to include traffic on Highway 109, and waterfront operations.

Ambient sound levels would likely vary by location for forested areas where mobile emitters would be deployed. Washington Department of Transportation (WSDOT) noise analyses on the San Juan Islands identified an ambient level of about 35 dBA, with regular noise intrusions from traffic and aircraft overflights ranging from 45 to 72 dBA (Washington Department of Transportation 1994; as cited in Washington Department of Transportation 2013). A study on the Mt. Baker-Snoqualmie National Forest listed forested ambient levels between 52 and 60 dBA (U.S. Forest Service 1996, as cited in Washington Department of Transportation 2013). The Olympic National Forest programmatic biological assessment uses an estimated ambient level of 40 dBA for undisturbed forested areas (U.S. Department of the Interior 2003).

3.3.2.2 North-Central to Northeastern Washington

3.3.2.2.1 Sensitive Receptors

As indicated above in Section 3.3.2.1.1, noise-sensitive areas are those areas where noise interferes with normal activities associated with its use. In the context of facilities and equipment, noise sensitive areas may include such sites in the immediate vicinity of operations, pursuant to the Noise Control Act of 1972. Potential areas where mobile emitters would be deployed are displayed in Figure 1-3. The closest populated areas to these sites include Oroville (approximately 3 mi. [4.8 km] away from potential sites along roads near Site 2) and North Omak and Inchelium, both over 5 mi. (8 km) away from proposed areas of use. Recreational users of USFS lands would also be considered sensitive receptors.

3.3.2.2.2 Ambient Noise Conditions

Similar to the Olympic Peninsula, ambient conditions would likely vary by location. Given the mountainous forest terrain surrounding the proposed locations, it would be expected that ambient noise is between 30 and 50 dbA, based on noise analyses presented for the Olympic Peninsula. The only contribution to ambient conditions would be occasional usage of USFS roads in the immediate vicinity of the proposed emitter locations, the National Scenic Trailhead Parking Area, and transportation noise along State Routes 20, 21, and 97 below the Okanogan and Roosevelt MOAs.

3.3.2.3 Current Requirements and Management Practices

Activities within the Pacific Northwest EW Range comply with numerous established acoustic control procedures to ensure that neither participants nor non-participants engage in activities that would endanger life or property. As stated in Chief of Naval Operations Environmental Readiness Program Manual (M-5090.1), noise control and abatement programs are developed to minimize noise impacts whenever practicable through implementation of operational alternatives that do not degrade mission requirements.

3.3.3 ENVIRONMENTAL CONSEQUENCES

Concerns over sound include hearing loss, non-auditory health effects, annoyance, speech interference, and sleep interference. Vehicular operation, construction and renovation activities, and operations do not generate sound at intensities that could contribute to hearing loss in off-site public areas. However, potential effects would be conversation interruption, sleep interference, distraction, and annoyance. Based on numerous sociological surveys, and recommendations of federal interagency councils, the most common benchmark for assessing environmental sound impacts is a DNL of 65 dB for A-weighted sound (Schomer 2005; Federal Interagency Committee on Noise 1992). When subjected to sound levels of 65 dBA DNL, approximately 12 percent of exposed individuals would be "highly annoyed." A sound level of 75 dBA DNL is a threshold above which effects other than annoyance can occur.

3.3.3.1 Determination of Significance

The primary factor considered in determining the significance of potential noise impacts includes the extent or degree to which implementation of the Proposed Action would affect the baseline noise environment. The alternatives were examined to determine if they would produce one or more of the following effects:

- A long-term increase in the average hourly ambient sound level at any sensitive receptor of five or more dB, which would indicate a substantial degradation in the noise environment.
- A substantial increase in the number or intensity of intrusive sound events on nearby public or private lands, which would indicate a substantial increase in distraction and interference with noise-sensitive activities.

3.3.3.2 No Action Alternative

Under the No Action Alternative, very limited EW training, without the enhanced capability of fixed and mobile emitters, would continue to be conducted in the NWTRC and intermediate level EW training for certification would continue to occur at the Mountain Home Air Force Base approximately 400 nm southeast of NASWI. Consequently, baseline noise conditions would remain unchanged. Therefore, no significant impacts would occur as a result of implementation of the No Action Alternative.

3.3.3.3 Alternative 1

Under Alternative 1, existing NASWI facilities would be modified, and the fixed emitter site at NS Everett Annex Pacific Beach, the communications transmitter at Octopus Mountain, and the mobile emitter sites in the Olympic MOA would all be emplaced and operated as described in Sections 2.1.1.1, 2.1.1.2, 2.1.1.3, and 2.1.1.4 respectively.

3.3.3.3.1 Vehicle Noise

Under Alternative 1, and in accordance with the concept of operations as described in Section 2.1.1.4, vehicle noise would only occur on established public roads and forestry roads. Although pass-by noise from individual cars would be audible in the immediate vicinity of these roads, the contribution of the intermittent transits from the mobile emitters to the overall noise environment would be no more than incremental and would not be considered a substantive source of sound.

Vehicle activities on Highway 101 and 109 would be insufficient to noticeably affect ambient sound levels in the areas surrounding them. Increases in vehicle traffic on other local roads, being limited to a few minutes each occurrence, would likewise have no substantial effect on ambient community sound levels. Thus, Pacific Northwest EW Range-related traffic noise would not significantly affect the acoustic environment under Alternative 1.

3.3.3.3.2 Temporary Demolition/Construction Noise

Under Alternative 1, renovations would be completed on Building 104 at NS Everett Annex Pacific Beach as described in Section 2.1.1.2. Typical noise levels of commonly used renovation equipment are presented in Table 3.3-2.

Equipment	Typical Noise Level (dBA) 50 ft. (15.2 m) from source	Typical Noise Level (dBA) 500 ft. (152.4 m) from source	Approximate Noise Level (dBA) 0.5 mi. (804.6 m) from source
Air Compressor	81	61	47
Backhoe	80	60	46
Compactor	82	62	48
Concrete Mixer	85	65	51
Dozer	85	65	51
Excavator	81	61	47
Generator	81	61	47
Grader	85	65	51
Impact Wrench	85	65	51
Jack Hammer	88	68	54
Loader	85	65	51
Paver	89	69	55
Pneumatic Tools	85	65	51
Roller	74	54	40
Saw	76	56	42
Scraper	89	69	55

Equipment	Typical Noise Level (dBA) 50 ft. (15.2 m) from source	Typical Noise Level (dBA) 500 ft. (152.4 m) from source	Approximate Noise Level (dBA) 0.5 mi. (804.6 m) from source
Shovel	82	62	48
Torch/Welder	83	63	49
Truck	88	68	54

Notes: dBA = decibels, A-weighted; ft. = feet; m = meters; mi. = miles

Source: U.S. Department of Transportation; Federal Highway Administration 2006

The construction equipment would be used to perform demolition and renovation at Building 104 and is approximately 492 ft. (150 m) from the closest residences east of 1st Street North in Pacific Beach. Other sensitive receptors include the Pacific Beach Elementary School, which is approximately 2,000 ft. (610 m) to the southeast of Building 104. Renovation activities (demolition and construction) would be a temporary source of local daytime sound. All renovation would be completed utilizing typical construction equipment. Given the distance from all construction locations to adjacent sensitive receptors, noise levels from construction activities would be audible above typical background noise levels at some sensitive receptors. However, since the noise-generating events from renovation activities would be intermittent, the contribution of noise from renovation activities to the hourly sound levels (L_{eq}) is anticipated to be low (and thus, their contribution to the DNL). Sound levels up to 65 dBA DNL are considered to be compatible with land uses such as residences, transient lodging, and medical facilities. The number of sensitive receptors impacted from sound as a result of construction activities under Alternative 1 is expected to be low, only on an intermittent basis, and only in areas immediately adjacent to the construction activities. Therefore, construction and demolition noise would not significantly affect the acoustic environment under Alternative 1.

3.3.3.3.3 Operations Noise

Under Alternative 1, the fixed emitter and each mobile emitter could be in use for up to 9 hours per day (Table 2.1-1). Noise from the generators used to power the emitters would emanate from stationary positions, and as such would create a steady noise during the periods of operation.

Fixed Emitter Generator Noise. It is important to note that the generator at Building 104 at NS Everett Annex Pacific Beach would only be used in the event of a power outage, as the emitter will receive its power from the building itself. The specifications of the backup generator at Building 104 state that it shall not generate acoustical noise that exceeds 80 dBA at a distance 6 ft. from the unit, as dictated by the Kohler October 1992 Generator Division Report #K239DT-167. Subsequently, the sound level of this generator at 500 ft. (152.4 m) (the approximate distance to a sensitive receptor, a private residence) is estimated to be between 38 and 44 dBA, which is well below the land compatibility guideline of 65 dBA DNL.

Vehicle-mounted (Mobile) Emitter Generator Noise. In order to power the mobile emitters, 10 kW generators will be used. These generators are housed within the mobile emitter unit and operated in accordance with the discussion in Section 2.1.1.4. The generators selected to power the mobile emitters have specifications that state they meet National Park Service sound level requirements (60 dBA at 50 ft.) for National Park use. Subsequently, the sound level of these generators at 500 ft. (152.4 m) is estimated to be between 36 and 42 dBA. The generators will be encased in steel and have mufflers on

the exhaust, both of which offer an increased level of sound attenuation and are both being utilized to create a corresponding drop in noise levels to approximately 42 dBA at 50 ft. Additional attenuation may occur due to the dense vegetation that is in the immediate vicinity of some of the training sites where the mobile emitters would be operating. Studies have shown that a break in the line of sight between the noise source and the receptor can result in a 5 dB reduction. Dense vegetation can reduce noise levels by as much as 5 dB for every 100 ft. (30.5 m) of vegetation, up to a maximum reduction of 10 dB over 200 ft. (60.9 m) (U.S. Department of Transportation 1995). Subsequently, with muffling and attenuation factors, the sound level of this generator at 50 ft. (15.3 m) is estimated at or near ambient noise levels and the sound level at 100 ft. (30.5 m) is estimated to be below the expected ambient noise level (the Olympic National Forest programmatic biological assessment uses an estimated ambient level of 40 dBA for undisturbed forested areas [U.S. Department of the Interior 2003]).

Sound impacts to community noise levels from training activities under Alternative 1 are negligible in areas outside the immediate vicinity (< 500 ft. [< 152.4 m]) of construction and operations. The areas surrounding mobile emitter sites are USFS and WSDNR lands and, thus, very few members of the public would be exposed to sound from mobile emitter sites. Therefore, no significant impacts on the acoustic environment would occur under Alternative 1 as a result of operations noise.

3.3.3.4 Alternative 2

Under Alternative 2, all activities proposed under Alternative 1 would occur. In addition, Alternative 2 proposes the utilization of up to three additional mobile emitters on USFS land under the Roosevelt and Okanogan MOAs as discussed in Section 2.1.1.5.

3.3.3.4.1 Vehicle Noise

Under Alternative 2, all of the vehicular activities covered under Alternative 1 would occur. In addition, mobile emitters would operate in the Roosevelt and Okanogan MOAs as described in Section 2.1.1.5. Similar to Alternative 1, vehicle noise would only occur on established public roads and forestry roads. Additionally, pass-by noise from individual cars would be audible in the immediate vicinity of these roads, but the contribution of the intermittent transits by the mobile emitters to the overall noise environment would be no more than incremental and would not be considered a substantial source of sound.

Vehicle activities on Highways 101 and 109 and State Roads 20, 21, and 97 would be insufficient to noticeably affect ambient sound levels in the areas surrounding them. Increases in vehicle traffic on other local roads, being limited to a few minutes each occurrence, would likewise have no substantial effect on ambient community sound levels. Therefore, Pacific Northwest EW Range-related traffic noise would not significantly impact the acoustic environment under Alternative 2.

3.3.3.4.2 Temporary Demolition/Construction Noise

Under Alternative 2, the same renovations would occur as under Alternative 1. There are no additional construction activities under Alternative 2. Therefore, the conclusions for Alternative 1 are the same for Alternative 2, and renovation noise would not significantly affect the acoustic environment under Alternative 2.

3.3.3.4.3 Operations Noise

Under Alternative 2, all of the activities covered under Alternative 1 would occur. In addition, up to three mobile emitters would operate in the Okanogan and Roosevelt MOAs as described in Section 2.1.1.5. In general, however, the three mobile emitters would not be utilized concurrently.

Similar to Alternative 1, generator noise associated with fixed and mobile emitters are the main source of sound during operations. Under Alternative 2, the same generators described in Alternative 1 would be used to power both the fixed and mobile emitters. Additionally, the generator parameters and conditions of use remain the same as described under Alternative 1. Therefore, the conclusions under Alternative 1 are the same for Alternative 2, and operations noise would not significantly affect the acoustic environment under Alternative 2.

Sound impacts to community noise levels from training activities under Alternative 2 are negligible in areas outside the immediate vicinity (< 500 ft. [< 152.4 m]) of construction and operations. The areas surrounding mobile emitter sites are USFS lands and, thus, very few members of the public are exposed to sound from mobile emitter sites. Therefore, no significant impacts on the acoustic environment would occur under Alternative 2.

TABLE OF CONTENTS

3.4 AIR QUALITY	3.4-1
3.4.1 AFFECTED ENVIRONMENT	3.4-1
3.4.1.1 Regulatory Requirements	3.4-1
3.4.1.2 Determination of Significance	3.4-2
3.4.1.3 Regional and Local Air Quality	3.4-3
3.4.1.4 Climate Change	3.4-3
3.4.1.5 Current Requirements and Management Practices	3.4-5
3.4.2 Environmental Consequences	3.4-5
3.4.2.1 No Action Alternative	3.4-5
3.4.2.2 Alternative 1	3.4-5
3.4.2.3 Alternative 2	3.4-6

LIST OF TABLES

TABLE 3.4-1: ANNUAL BASELINE (2011) CRITERIA AND PRECURSOR AIR POLLUTANT EMISSIONS FOR THE OLYMPIC PENINSULA AND			
NORTH-CENTRAL WASHINGTON INTRASTATE AIR QUALITY CONTROL REGION 191	3.4-3		
TABLE 3.4-2: ANNUAL CRITERIA AND PRECURSOR AIR POLLUTANT EMISSIONS UNDER ALTERNATIVE 1	3.4-5		
TABLE 3.4-3: ANNUAL CRITERIA AND PRECURSOR AIR POLLUTANT EMISSIONS UNDER ALTERNATIVE 2	3.4-6		

LIST OF FIGURES

This Page Intentionally Left Blank

3.4 AIR QUALITY

3.4.1 AFFECTED ENVIRONMENT

The Olympic Peninsula and north-central Washington portions of the proposed Pacific Northwest EW Range include the following Washington counties: Clallam, Ferry, Grays Harbor, Jefferson, Okanogan, Pend Oreille, and Stevens. Therefore, all of these counties are considered the Study Area or region of influence for the air quality analysis. Clallam, Gray's Harbor, and Jefferson counties are under the regulations of the Olympic Region Clean Air Agency; Okanogan is under the Department of Ecology-Central Regional Office; and Ferry, Pend Oreille, and Stevens counties are under the Department of Ecology-Eastern Regional Office. The following section provides the regulatory framework for air quality and contains general information and definitions of terms commonly used in this section.

3.4.1.1 Regulatory Requirements

The U.S. Environmental Protection Agency (USEPA), through the CAA of 1970 and its 1977 and 1990 amendments (42 U.S.C. §7401, et seq.), is responsible for setting limits on certain air pollutants. This includes setting limits on air pollutants coming from sources like chemical plants, utilities, and steel mills. The purposes of the CAA are to classify air basins according to their attainment status under the National Ambient Air Quality Standards (NAAQS) (40 C.F.R. §50), to develop schedules and strategies to meet the NAAQS, and to regulate emissions of criteria pollutants and air toxics to protect the public health and welfare. Individual state, local, and tribal governments are the lead agencies in carrying out the CAA to enforce air pollution limits set by the USEPA. This is accomplished through State Implementation Plans (SIPs) that outline how each state will control air pollution under the CAA. A SIP is a collection of the regulations, programs, and policies that a state will use to clean up polluted areas. Individual states or tribes may have stronger air pollution laws, but they may not have weaker pollution limits than those set by the USEPA. The USEPA must approve state, tribal, and local agency plans for reducing air pollution. If a plan does not meet the necessary requirements, the USEPA can issue sanctions against the state and, if necessary, take over enforcing the CAA in that area. However, while state and local agencies are responsible for all CAA requirements, tribes may develop and implement only those parts of the CAA that are appropriate for their lands.

In the State of Washington, some counties have an established air pollution control authority, which bears the name of the county within which it is located. For counties without an air pollution control agency, the Washington Department of Ecology and its regional offices implement and enforce air quality regulations.

Criteria pollutants are carbon monoxide (CO), sulfur dioxide (SO₂), nitrogen dioxide (NO₂), ozone (O₃), suspended particulate matter less than or equal to 10 micrometer (μ m) in diameter (PM₁₀), fine particulate matter less than or equal to 2.5 μ m in diameter (PM_{2.5}), and lead (Pb). Air basins that exceed a NAAQS are designated as "nonattainment" for that pollutant, while air basins that are in compliance with a NAAQS are in "attainment" for that pollutant. Nonattainment areas are required by the USEPA to develop and execute a State Implementation Plan that describes actions that will lead the state into compliance with all federal air quality standards. Areas that have achieved attainment may be designated as "maintenance areas," which are subject to maintenance plans showing how the area will continue to meet federal air quality standards. Non-criteria air pollutants that can affect human health are categorized as hazardous air pollutants under Section 112 of the Clean Air Act. The USEPA has identified 188 hazardous air pollutants, such as benzene, perchloroethylene, and methylene chloride. Hazardous air pollutants are examined individually where there is a source of these pollutants.

Section 176 (c)(1) of the CAA, commonly known as the General Conformity Rule (conformity), requires federal agencies to ensure that their actions conform to applicable implementation plans for achieving and maintaining NAAQS for criteria pollutants. To ensure conformity, a federal action must not contribute to new violations of ambient air quality standards, increase the frequency or severity of existing violations, or delay timely state or regional attainment of standards. A conformity review must be completed for every federal action that generates air emissions in nonattainment or maintenance (former non-attainment) areas. The General Conformity Rule does not apply to the Proposed Action because the Study Area is not within a nonattainment or maintenance area.

Air pollutants are classified as either primary or secondary pollutants. Primary air pollutants are those emitted directly into the atmosphere, such as CO, SO₂, Pb, and particulate matter. Secondary air pollutants, such as O₃, are those formed through atmospheric chemical reactions. Such reactions usually involve primary air pollutants and normal constituents of the atmosphere. Sunlight and meteorological conditions, such as temperature and humidity, also can affect atmospheric chemistry. Air pollutants such as organic gases and particulate matter are a combination of primary and secondary pollutants. PM₁₀ and PM_{2.5} are generated as primary pollutants by various mechanical processes (e.g., abrasion, erosion, mixing, or atomization) or combustion processes. PM₁₀ and PM_{2.5} also can be formed as secondary pollutants, however, through chemical reactions or by the condensation of gaseous pollutants into fine aerosols.

Compounds that react to form secondary air pollutants, such as O_3 , are called pollutant precursors. Precursors for O_3 fall into two broad groups of chemicals: nitrogen oxides (NO_x) and organic compounds. NO_x consists of nitric oxide and NO_2 . Organic compound precursors of O_3 are routinely described by a number of different terms, including volatile organic compounds, reactive organic compounds, and reactive organic gases. The latter term, reactive organic gases, is used in this document to refer to organic compound precursors of O_3 .

Air pollutant emissions refer to the amount (weight or volume) of one or more specific compounds emitted into the atmosphere by a source. Most air pollutant emissions are expressed as a rate (e.g., pounds per hour, pounds per day, or tons per year). Typical measurement units for emission rates on a source activity basis include pounds per thousand gallons of fuel burned, pounds per ton of material processed, and grams per vehicle-mile of travel.

Ambient air quality is determined by the atmospheric concentrations of specific air pollutants at a particular time and location. The ambient air pollutant concentrations measured at a particular location are determined by the pollutant emissions rate, local meteorology, and atmospheric chemistry. Wind speed and direction and precipitation patterns affect the dispersal, dilution, and removal of air pollutant emissions. Ambient air quality data are generally reported as a mass per unit volume (e.g., micrograms per cubic meter of air) or as a volume fraction (e.g., parts per million by volume).

3.4.1.2 Determination of Significance

The impact analysis for air quality considered possible changes in ambient air quality that could result from the Proposed Action. Such changes could arise from air pollutant emissions associated with the proposed construction and the use of the mobile emitters (e.g., combustion emissions from vehicles, generators, and construction equipment). Factors used in determining if impacts to air quality would be significant include whether emissions from the alternatives would be expected to change the NAAQS attainment status in the air quality regions within the Study Area and whether emissions would exceed

allowable Prevention of Significant Deterioration (PSD) increments. All regions within the Study Area are currently in attainment.

3.4.1.3 Regional and Local Air Quality

The Washington Department of Ecology monitors criteria air pollutants through a network of air quality monitoring sites throughout the state, known as the Washington Air Quality Advisor. Based upon data collected from these monitoring sites, the USEPA prepares annual summaries of local air quality that identify those areas that exceed NAAQS for one or more air pollutants. Geographic areas that have not consistently met the NAAQS are designated as nonattainment areas. Maintenance areas are geographic areas that had a history of nonattainment, but are now consistently meeting NAAQS and have a maintenance plan.

The Olympic Peninsula and the north-central Washington portions of the Study Area generally have good air quality, as indicated by the lack of nonattainment areas in the region. The Olympic Peninsula and the north-central Washington portions of the Study Area are not located in a nonattainment or maintenance area. Currently, only one area in Washington (Tacoma-Pierce County) is designated as a nonattainment area for particulate matter (Department of Ecology State of Washington 2013). The most recent air emissions inventory data that are available for the Olympic peninsula and north-central Washington portions of the Study Area are from 2008 (Table 3.4-1).

Table 3.4-1: Annual Baseline (2011) Criteria and Precursor Air Pollutant Emissions for the Olympic Peninsula and North-central Washington Intrastate Air Quality Control Region 191

Coographia Area	Criteria and Precursor Air Pollutant Emissions in Tons/Year					
Geographic Area	СО	NOx	HC ³	SOx	PM ₁₀	PM _{2.5}
Olympic Peninsula ¹	104,993	14,531	21,059	6,108	10,457	7,928
North-Central Washington ²	74,828	5,601	16,299	324	14,597	5,346

¹Includes Clallam, Jefferson, and Grays Harbor counties

² Includes Okanogan, Ferry, Stevens, and Pend Oreille counties

³ Presented as volatile organic compounds in U.S. Environmental Protection Agency 2008

Notes: CO = carbon monoxide, NO_x = nitrogen oxides, HC = total hydrocarbons, SO_x = sulfur oxides, PM_{10} = suspended particulate matter less than or equal to 10 micrometers in diameter, $PM_{2.5}$ = fine particulate matter less than or equal to 2.5 micrometers in diameter

Source: U.S. Environmental Protection Agency 2014

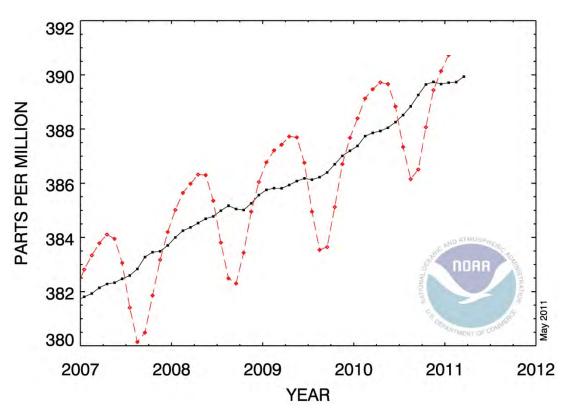
3.4.1.4 Climate Change

Global warming is the increase in the average temperature of the Earth's near-surface air and oceans since the mid-20th century. Global surface temperatures have increased by an average of about 1.3 degrees Fahrenheit during the last century (Solomon et al. 2007). Climate change has been attributed to many factors, including increasing atmospheric concentrations of carbon dioxide (CO₂), NO₂, methane, and other greenhouse gases. Figure 3.4-1 illustrates the global increase in CO₂ concentration over the past 5 years (Department of Commerce 2011). Most of the observed temperature increase since the mid-20th century is correlated with increasing amounts of greenhouse gases emitted by human activities, such as combustion of fossil fuels and deforestation (Solomon et al. 2007).

The greenhouse gas effect is the process by which certain gases in the atmosphere allow long-wave radiation in, but also keep short-wave (infrared) radiation from escaping, which then warms the planet's lower atmosphere and surface. Greenhouse gases are transparent to long-wave radiation from the sun; this radiation passes through the atmosphere without being absorbed or reflected, and warms the

earth's surface. Greenhouse gases trap short-wave radiation emitted by the earth's surface, however, preventing it from dissipating into space and causing it to re-radiate down to the surface of the earth. The existence of the greenhouse effect is not disputed. The issues and interrelationship between these issues that are not clearly defined include how the strength of the greenhouse effect changes with different concentrations of greenhouse gases, the relationships among natural sources and sinks of greenhouse gases, human sources of greenhouse gases, and atmospheric concentrations of greenhouse gases. Climate processes are understood at a general level and more research is needed before impacts may be clearly defined.

 CO_2 is the major greenhouse gas emitted by human activities, primarily from the combustion of fossil fuels such as coal, oil, and natural gas. Atmospheric concentrations of CO_2 have increased by 36 percent since the mid-1700s (U.S. Environmental Protection Agency 2010). This level is much higher than at any time during the last 650,000 years (Canadell et al. 2007). Less direct geological evidence indicates that CO_2 values this high were last seen about 20 million years ago (Pearson and Palmer 2000). The burning of fossil fuel has produced about 75 percent of the increase in CO_2 from human activity over the past 20 years. The potential effects of proposed greenhouse gas emissions are by nature global and may result in cumulative impacts, as individual sources of greenhouse gas emissions are not large enough to have any noticeable effect on climate change. Therefore, the impact of proposed greenhouse gas emissions to climate change is discussed in the context of cumulative impacts in Chapter 4 (Cumulative Impacts).



Notes: The dashed red line with diamond symbols represents the monthly mean values, centered on the middle of each month. The black line with the square symbols represents the same, after correction for the average seasonal cycle. Source: Department of Commerce 2011

Figure 3.4-1: Recent Carbon Dioxide Global Trend

3.4.1.5 Current Requirements and Management Practices

Equipment used by military units in the Study Area, including generators and vehicles, are properly maintained in accordance with applicable Navy requirements. Operating equipment meets federal and state emission standards, where applicable.

3.4.2 ENVIRONMENTAL CONSEQUENCES

3.4.2.1 No Action Alternative

Under the No Action Alternative, very limited EW training, without the enhanced capability of fixed and mobile emitters, would continue to be conducted in the NWTRC, and intermediate level EW training for certification would continue to occur at the Mountain Home Air Force Base approximately 400 nm southeast of NASWI. Consequently, baseline air quality conditions would remain unchanged. Therefore, no significant impacts would occur as a result of implementation of the No Action Alternative.

3.4.2.2 Alternative 1

Criteria Pollutants

Total emissions were estimated from proposed construction activities and EW training activities associated with the fixed and mobile emitters. Table 3.4-2 lists estimated annual criteria and precursor air pollutant emissions under Alternative 1.

All criteria and precursor pollutant emissions would increase under Alternative 1 compared to the No Action Alternative. The increases would be attributable to the construction activities and the increased ground vehicle and generator use associated with the mobile emitters. While the General Conformity Rule is not applicable to the Proposed Action, the *de minimis* levels established in 40 C.F.R. §93.153(b) for nonattainment or maintenance areas serve as a good benchmark for evaluating the magnitude of the emissions increase associated with Alternative 1. As shown in Table 3.4-2, estimated emissions would not be considered regionally significant as they would be approximately 0.00026 percent of the regional emissions. Therefore, no significant impacts to air quality would occur under Alternative 1.

Emissions Source	Criteria and Precursor Air Pollutant Emissions in Tons/Year				
Emissions Source	СО	NOx	НС	SOx	PM ₁₀
Alternative 1	-	-	-	-	
Construction Activities	0.18	0.14	0.01	0.0003	0.007
Mobile Emitters	0.92	3.26	0.08	0.21	0.23
Alternative 1 Total =	1.1	3.4	0.09	0.21	0.23
Summary and Comparison					
De minimis levels	100	100	100	100	100
Alternative 1 emissions as a percentage of the Olympic Air Basin baseline	0.00001%	0.0002%	0.000004%	0.00003%	0.00002%

Table 3.4-2: Annual Criteria and	Precursor Air Pollutant	t Emissions under Alternative 1

Notes: CO = carbon monoxide, $NO_x = nitrogen oxides$, HC = total hydrocarbons, $SO_x = sulfur oxides$, $PM_{10} = suspended particulate matter less than or equal to 10 micrometers in diameter$

3.4.2.3 Alternative 2

Criteria Pollutants

Alternative 2 would include emissions associated with the use of mobile emitters in north-central Washington, in addition to the construction of fixed and mobile emitters proposed under Alternative 1. Under Alternative 2, the additional mobile emitters in North-Central Washington (Central and Eastern Air Basin) would result in a slight increase in emissions compared to Alternative 1; however, emissions for construction and mobile emitter activities in the Olympic Air Basin would remain the same as Alternative 1.

As shown in Table 3.4-3, emission estimates for Alternative 2 do not exceeds *de minimis* levels. As discussed for Alternative 1, annual criteria and precursor air pollutant emissions from project activities would be less than the corresponding federal PSD increments. In addition, estimated emissions would not be considered regionally significant as they would be approximately 0.0031 percent of the regional emissions. Therefore, no significant impacts to air quality would occur under Alternative 2.

Emissions Source	Criteria and Precursor Air Pollutant Emissions in Tons/Year				
Emissions Source	СО	NOx	НС	SOx	PM ₁₀
Alternative 2					
Construction Activities	0.18	0.14	0.01	0.0003	0.007
Mobile Emitters	1.85	6.52	0.17	0.43	0.46
Alternative 2 Total =	2.03	6.66	0.18	0.43	0.46
Summary and Comparison					
De minimis levels	100	100	100	100	100
Alternative 2 emissions as a percentage of the Olympic Air Basin baseline	0.000019%	0.0004%	0.000008%	0.00007%	0.00005%
Alternative 2 emissions as a percentage of the Central and Eastern Air Basin baseline	0.00002%	0.00118%	0.000011%	0.00132%	0.00003%

Table 3.4-3: Annual Criteria and Precursor Air Pollutant Emissions under Alternative 2

Notes: CO = carbon monoxide, $NO_x = nitrogen oxides$, HC = total hydrocarbons, $SO_x = sulfur oxides$, $PM_{10} = suspended particulate matter less than or equal to 10 micrometers in diameter$

TABLE OF CONTENTS

3.5	VISUAL RESOURCES	3.5-1
3.5.1	DEFINITION OF RESOURCE	3.5-1
3.5.2	AFFECTED ENVIRONMENT	3.5-1
3.5.3	ENVIRONMENTAL CONSEQUENCES	3.5-3
3.5.3	.1 Approach to Analysis	3.5-3
3.5.3	.2 No Action Alternative	3.5-3
3.5.3	3.3 Alternative 1	3.5-3
3.5.3	.4 Alternative 2	3.5-7

LIST OF TABLES

There are no tables in this section.

LIST OF FIGURES

FIGURE 3.5-1: EXAMPLE OF A FIXED EMITTER	3.5-2
FIGURE 3.5-2: NAVAL STATION EVERETT ANNEX PACIFIC BEACH	3.5-2
FIGURE 3.5-3: VISUAL SENSITIVE RECEPTORS – AREA 1 AND AREA 2	3.5-4
FIGURE 3.5-4: OVERHEAD PERSPECTIVE OF VIEWSHED FROM AREA 1	3.5-5
FIGURE 3.5-5: CORRESPONDING PANORAMIC GROUND-LEVEL VIEWSHED FROM AREA 1 WITH PROPOSED FIXED EMITTER SUPER	IMPOSED
	3.5-5
FIGURE 3.5-6: OVERHEAD PERSPECTIVE OF VIEWSHED FROM AREA 2	3.5-6
FIGURE 3.5-7: CORRESPONDING PANORAMIC GROUND-LEVEL VIEWSHED FROM AREA 2 WITH PROPOSED FIXED EMITTER SUPER	IMPOSED
	3.5-6

This Page Intentionally Left Blank

3.5 VISUAL RESOURCES

3.5.1 DEFINITION OF RESOURCE

Visual resources are the natural and manmade features that give a particular environment its aesthetic qualities. In undeveloped areas, landforms, water surfaces, and vegetation are the primary components that characterize the landscape. In developed areas, the natural landscape is more likely to provide a background for more obvious manmade features. Manmade elements (such as buildings, fences, piers, and wharves) may dominate the landscape or be relatively unnoticeable. The size, form, material, and function of buildings, structures, roadways, and infrastructure generally define the visual character of the built environment. These features form the overall impression of an area or its landscape character that an observer perceives. Attributes used to describe the visual resource value of an area include landscape character, perceived aesthetic value, and uniqueness.

For the visual resources analysis, due to the construction of the fixed emitter tower, the only potential sensitive visual receptors are located adjacent to NS Everett Annex Pacific Beach. Proposed activities at Octopus Mountain, areas underlying the Olympic MOA and W-237 in the Olympic Peninsula, and areas underlying the Okanogan and Roosevelt MOAs would not result in a change to the visual character of these areas. At Octopus Mountain, a communications transmitter would be installed and operated on an existing tower; therefore, no significant change to the visual environment would occur. For EW operations underlying the MOAs, proposed activities would be conducted using mobile emitter trucks away from population centers and any sensitive viewsheds or receptors. The mobile emitter trucks would be temporarily parked at one of the 15 pre-selected training sites during training activities (using existing and cleared pull outs or turnarounds); therefore, there would be no permanent change to the visual character of these areas.

3.5.2 AFFECTED ENVIRONMENT

The applicable component of the Proposed Action, with regard to visual resources, consists of the installation and operation of a fixed emitter tower and the renovation of Building 104 at NS Everett Annex Pacific Beach as described in Section 2.1.1.2. The fixed emitter tower would be constructed on the south side of Building 104. Figure 3.5-1 illustrates a representative picture of a fixed emitter tower (at another location) and emitter specifications. The fixed emitter would be approximately 66 ft. in height and 40 ft. at its widest point.

The NS Everett Annex Pacific Beach is Navy-owned land located on approximately 34 acres along the coastal bluff in Grays Harbor County with views of the ocean to the west (Figure 3.5-2). The Annex property is generally flat and is about 100 ft. above mean seal level (msl) at the northern boundary of the property, sloping to approximately 30 ft. (msl) at the southern boundary of the property. It is comprised of military operations buildings and the Pacific Beach Resort and Recreation Center. In the past, the military operations buildings were used for communications with Fleet assets but are currently not in use. As part of the Proposed Action, these buildings would be used in support of EW training and testing activities. The resort includes a hotel, cottages, and RV and camp sites specifically for use by military service members as part of the Morale, Welfare, and Recreation program.

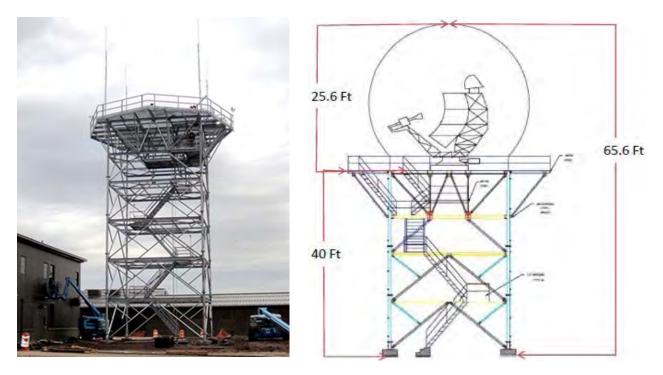


Figure 3.5-1: Example of a Fixed Emitter



Figure 3.5-2: Naval Station Everett Annex Pacific Beach

As shown in Figure 3.5-2, the area to the north of the annex is rural residential with large stands of coniferous trees. A residential neighborhood is located to the south of the annex. Areas to the east, beyond 1st Street, consist of rural and forested areas with some scattered residential homes. Part of the Annex property extends east of 1st Street and consists of beach cottages that are part of the resort. To the west of the annex is the Pacific Ocean and beach area. NS Everett Annex Pacific Beach's visual character is very similar to the surrounding area because of its density of buildings, types of buildings (mostly cottages), and consistent vegetation and tree lines. The most prevalent view of NS Everett Annex Pacific Beach from the surrounding area is from the east, looking west towards the beach area. Rural residential areas to the north, east, and south adjacent to the annex have views of the cottages, conference center, camping grounds, and base buildings. They may have some views of the Pacific Ocean to the west. The view of the cottages, resort hotel, and other military base buildings are fairly prominent depending on the viewer's distance and surrounding vegetation.

3.5.3 ENVIRONMENTAL CONSEQUENCES

3.5.3.1 Approach to Analysis

The evaluation of impacts on visual resources considers the degree of visible change that a proposed action may cause, taking into account the value and sensitivity of the visual environment. An impact on the visual character would occur if the proposed action results in changes to the landscape that substantially degrade an existing viewshed or alter the character of the viewshed by adding anomalous structures, or results in changes in character of the existing visual environment that are incompatible with the visual setting of adjacent areas.

3.5.3.2 No Action Alternative

Under the No Action Alternative, very limited EW training, without the enhanced capability of fixed and mobile emitters, would continue to be conducted in the NWTRC and intermediate-level EW training for certification would continue to occur at the Mountain Home Air Force Base approximately 400 nm southeast of NASWI. Consequently, baseline visual conditions would remain unchanged. Therefore, no significant impacts to visual resources would occur as a result of implementation of the No Action Alternative.

3.5.3.3 Alternative 1

Under Alternative 1, existing NASWI facilities would be modified, and the fixed emitter tower at NS Everett Annex Pacific Beach, the communications transmitter at Octopus Mountain, and the mobile emitter sites in the Olympic MOA would all be emplaced and operated as described in Sections 2.1.1.1, 2.1.1.2, 2.1.1.3, and 2.1.1.4.

Under Alternative 1, renovations to Building 104 and construction and operation of the fixed emitter tower at NS Everett Annex Pacific Beach would occur. The fixed emitter tower would be constructed near Building 104. As previously detailed in Figure 3.5-1, the tower would be approximately 66 ft. in height, about 49 ft. higher than Building 104 (Building 104 is 17 ft. high). The most sensitive views from the surrounding area are those from a residential property directly east of Building 104, across 1st Street (Area 1) and from a residential area located to the southeast of Building 104, east of 1st Street (Area 2) (Figure 3.5-3). For Area 1, there are no ocean or beach views from the property. Area 2 has ocean and beach views; however, these views are to the south of where the fixed emitter tower would be constructed. Figure 3.5-3 depicts a representative view of the proposed location of the fixed emitter tower from the properties of the identified visual sensitive receptors at Areas 1 and 2.

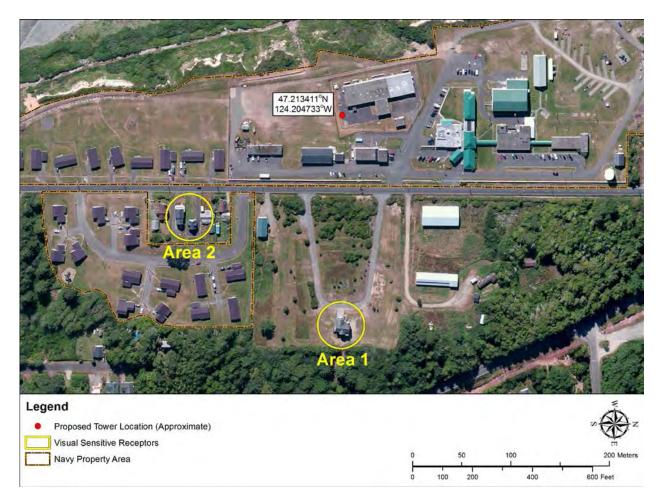


Figure 3.5-3: Visual Sensitive Receptors – Area 1 and Area 2

The location of the fixed emitter tower would not substantially degrade the existing viewshed or alter the character of the viewshed for Area 1 or Area 2 because views would be limited to forested areas, the Pacific Beach Resort and Recreation Center (and associated facilities), and military buildings. The fixed emitter tower would not substantially degrade the existing viewshed of the residential property (Area 1) located to the east of Building 104 because there are no existing views to the ocean (Figure 3.5-4 and Figure 3.5-5). Views of the ocean and beach from the residential properties (Area 2) would not be affected by construction of the fixed emitter tower because of its location to the northwest of their viewshed (Figure 3.5-6 and Figure 3.5-7). Views from Area 1 and Area 2 are compatible with the existing visual setting that consists of forested areas, power lines, buildings associated with NS Everett Annex Pacific Beach, and commercial-type buildings to the north of Area 1 and Area 2. Furthermore, the fixed emitter tower would blend in with the existing skyline and would not be lit at night. Therefore, no significant impacts to visual impacts would occur as a result of implementation of Alternative 1.



Figure 3.5-4: Overhead Perspective of Viewshed from Area 1



Figure 3.5-5: Corresponding Panoramic Ground-level Viewshed from Area 1 with Proposed Fixed Emitter Superimposed

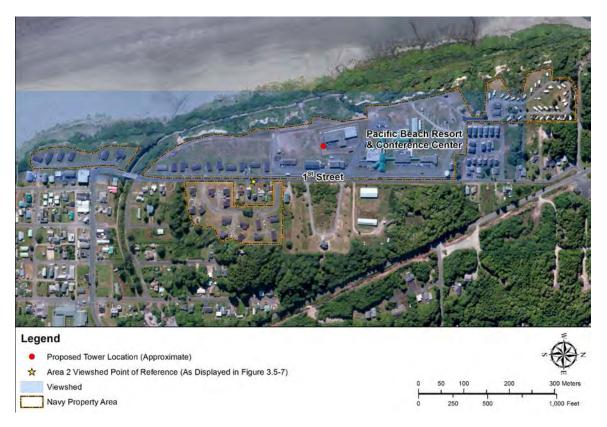


Figure 3.5-6: Overhead Perspective of Viewshed from Area 2



Figure 3.5-7: Corresponding Panoramic Ground-level Viewshed from Area 2 with Proposed Fixed Emitter Superimposed

3.5.3.4 Alternative 2

Alternative 2 would include all the components identified under Alternative 1, as well as include the operation of the mobile emitters in the Okanogan and Roosevelt MOAs. With regard to visual resources, there is no difference between Alternative 1 and Alternative 2, as the difference between the two alternatives is that under Alternative 2, additional proposed EW activities would be occurring in a different geographic area of the Pacific Northwest. Proposed renovations to Building 104 and the construction and operation of the fixed emitter tower at NS Everett Annex Pacific Beach would occur under Alternative 2, as described under Alternative 1. Therefore, impacts to visual resources under Alternative 2 would be the same as those described under Alternative 1, and no significant impacts to visual resources would occur as a result of implementation of Alternative 2.

TABLE OF CONTENTS

4 CUMULATIVE IMPACTS4-1
4.0 INTRODUCTION
4.2 OTHER ACTIONS ANALYZED IN THE STUDY AREA
4.2.1 OTHER MILITARY ACTIONS
4.2.1.1 P-8A Poseidon Multi-Mission Aircraft4-2
4.2.1.2 Environmental Assessment for Replacement of EA-6B Aircraft with EA-18G Aircraft at Naval Air Station Whidbey Island, Washington4-2
4.2.1.3 Environmental Assessment for the Expeditionary Transition of EA-6B Prowler Squadrons to EA- 18G Growler at Naval Air Station Whidbey Island, Oak Harbor, WA4-2
4.2.1.4 EA-18G Growler Airfield Operations at Naval Air Station Whidbey Island, Washington
Environmental Impact Statement4-3
4.2.1.5 Northwest Training Range Complex Environmental Impact Statement/Overseas Environmental Impact Statement
4.2.1.6 Northwest Training and Testing Environmental Impact Statement/Overseas Environmental
Impact Statement4-3
4.2.2 OTHER ENVIRONMENTAL CONSIDERATIONS
4.2.2.1 Okanogan County All-Terrain Vehicles Policy4-3
4.2.2.2 South End Motorized Recreation Management Project4-4
4.2.2.3 National Forests Management Plans4-4
4.2.2.4 Climate Change and Greenhouse Gas Emissions4-4
4.3 SUMMARY OF CUMULATIVE IMPACTS4-5

LIST OF TABLES

There are no tables in this section.

LIST OF FIGURES

There are no figures in this section.

4 CUMULATIVE IMPACTS

4.0 INTRODUCTION

The assessment of cumulative impacts (or cumulative effects¹) in the Study Area follows the objectives of the NEPA of 1969, CEQ regulations, and CEQ guidance. Council on Environmental Quality regulations (40 C.F.R. Parts 1500-1508) provide the implementing procedures for NEPA as

... the impact on the environment which results from the incremental impact of the action when added to the other past, present, and reasonably foreseeable future actions regardless of what agency (federal or non-federal) or person undertakes such other actions. Cumulative impacts can result from individually minor but collectively significant actions taking place over a period of time. (40 C.F.R. §1508.7)

While a single project may have minor impacts, overall impacts may be collectively significant when the project is considered together with other projects on a regional scale.² The CEQ provides guidance on cumulative impacts analysis in *Considering Cumulative Effects Under the National Environmental Policy Act* (Council on Environmental Quality 1997) and identifies cumulative effects as those environmental effects resulting "from spatial and temporal crowding of environmental perturbations."

This EA examines cumulative effects as a result of the operation of an EW Range, including renovations to Building 104 at NS Everett Annex Pacific Beach under Alternative 1, and the additional use of an EW Range in North-central Washington under Alternative 2. The scope and nature of activities associated with the Proposed Action would not change from existing activities (as defined in the NWTRC EIS/OEIS); no additional cumulative analysis is required beyond what is presented in this chapter.

4.1 APPROACH TO ANALYSIS

The cumulative impacts analysis in this EA focused on impacts that are "truly meaningful," in accordance with CEQ guidance (Council on Environmental Quality 1997). The level of analysis for each resource was commensurate with the intensity of the impacts. Variable geographic boundaries were used for analyses of cumulative impacts, depending on the resource being evaluated. The current impacts of past and present actions and the potential impacts of reasonably foreseeable future actions were analyzed, to the extent they may be additive to impacts of the Proposed Action. The cumulative impacts analysis was not limited by a specific timeframe; however, this EA dismissed from further analysis the actions and environmental considerations that were considered not reasonably foreseeable. Section 4.2 presents the other actions analyzed for cumulative impacts. Section 4.3 summarizes those effects and makes a determination of the level of significance.

4.2 OTHER ACTIONS ANALYZED IN THE STUDY AREA

Various types of reasonably foreseeable future actions relevant to the Proposed Action have the potential to affect the resources identified in Chapter 3. Descriptions of the other actions and environmental considerations carried forward for analysis are provided in the following sections.

¹ CEQ regulations consider the terms "cumulative impacts" and "cumulative effects" as synonymous (40 C.F.R. § 1508.8[b]); the terms are used interchangeably.

² A cumulative impact is the additive effect of all projects in the geographic area.

4.2.1 OTHER MILITARY ACTIONS

4.2.1.1 P-8A Poseidon Multi-Mission Aircraft

The Navy decided in 2008 to provide facilities and functions to support home basing 12 P-8A Poseidon Multi-Mission Maritime Aircraft squadrons and one FRS into the U.S. Navy Fleet. The P-8A Poseidon will replace the current maritime patrol aircraft, the P-3C Orion, at existing maritime patrol homebases. The action will result in the homebasing of four fleet squadrons (24 aircraft) at NASWI, Washington. The introduction of the Poseidon squadrons in the U.S. Navy Fleet began in 2012 and is to be completed by 2019 (U.S. Department of the Navy 2008). In November 2012, a Notice of Intent (NOI) was published (77 FR 68113) for a Supplemental EIS to the 2008 decision, which addressed a two-basing alternative. This Supplemental EIS was completed in April 2014. The Record of Decision, dated 3 June 2014, documented the Navy's decision to implement Alternative 1 of the Final Supplemental EIS. Alternative 1 includes the home basing of six fleet squadrons at NASWI. This Alternative includes a permanent rotating squadron detachment at Marine Corps Base Hawaii, Kaneohe Bay, Hawaii with periodic squadron detachments to Naval Base Coronado, California.

4.2.1.2 Environmental Assessment for Replacement of EA-6B Aircraft with EA-18G Aircraft at Naval Air Station Whidbey Island, Washington

This document analyzed the environmental consequences of transitioning the Electronic Attack squadrons at NASWI from the older EA-6B Prowler aircraft to the newer EA-18G Growler aircraft. The EA for the transition to the EA-18G Growler also analyzed an increase of one additional aircraft assigned to each Electronic Attack squadron. EA-6B squadrons have four aircraft each, while EA-18G squadrons have five aircraft each. This document also included the disestablishment of the Expeditionary Electronic Attack squadrons by 2012. At the time, the Navy anticipated an overall decrease in the number of both carrier deployable and Expeditionary Electronic Attack aircraft and personnel at NASWI. This EA was completed in January 2005.

4.2.1.3 Environmental Assessment for the Expeditionary Transition of EA-6B Prowler Squadrons to EA-18G Growler at Naval Air Station Whidbey Island, Oak Harbor, WA.

Commander Electronic Attack Wing, Pacific, based at NASWI, Washington, provides EW support to both Pacific and Atlantic Fleets (U.S. Department of the Navy 2012). In 2010 the Wing began a transition, by individual squadron, from the EA-6B Prowler to the EA-18G Growler aircraft. There are a total of 14 EA-6B/EA-18G squadrons based at NASWI (three of which are expeditionary squadrons), including the Fleet Replacement squadron. Each fleet squadron consists of either 4 EA-6B Prowlers or 5 EA-18G Growlers and approximately 180 support personnel. The Fleet Replacement Squadron, which provides initial and refresher training to Navy Growler aircrew, consists of 17 EA-18G aircraft. All Whidbey Electronic Attack squadrons are expected to transition to the EA-18G by 2016. The Wing's mission is to support U.S. Naval Air Forces and the Unified Command Structure by providing combat-ready Tactical Electronic Attack squadrons which are fully trained, properly manned, interoperable, well-maintained, and supported. The Wing provides Tactical Electronic Warfare leadership and expertise worldwide. Note that the proposed action in this document reversed the decision to disestablish the Expeditionary Electronic Attack squadrons that was proposed in the "Environmental Assessment for Replacement of EA-6B Aircraft with EA-18G Aircraft at Naval Air Station Whidbey Island, Washington" mentioned above. A FONSI for this document was signed on 30 October 2012.

4.2.1.4 EA-18G Growler Airfield Operations at Naval Air Station Whidbey Island, Washington Environmental Impact Statement

In September 2013, a NOI was published in the Federal Register (78 FR 54635) announcing the Navy's decision to prepare an EIS for EA-18G Growler airfield operations at NASWI, Washington. The EIS builds upon analyses previously completed in 2005 and 2012 and assesses the noise environment as well as specific airfield operations at NASWI. Additionally, the EIS evaluates the potential environmental effects associated with ongoing and future Growler operations at NASWI's Ault Field and Outlying Landing Field (OLF) Coupeville. The EA mission-related Navy functions have been performed almost exclusively at NASWI since 1970, and the need for the ongoing use of Ault Field and OLF Coupeville will continue. As such, the EIS evaluates the proposed introduction of two additional Expeditionary Electronic Attack squadrons and the addition of aircraft to the training squadron. The purpose of the proposed action is to continue to support the Navy's Electronic Attack aircraft capabilities at NASWI, maintain Electronic Attack squadron operational readiness to support national defense requirements, and to sustain and continue to support all other aircraft missions at NASWI.

4.2.1.5 Northwest Training Range Complex Environmental Impact Statement/Overseas Environmental Impact Statement

The NWTRC EIS/OEIS did not involve extensive changes to the facilities, activities, or training capacities of the area; instead the action resulted in focused but critical enhancements and increases in training that was necessary to ensure the NWTRC supports the Navy training and readiness objectives. The naval activities discussed in the NWTRC EIS/OEIS would continue into the reasonably foreseeable future at levels similar to those already assessed. As necessary, the activities implemented from the NWTRC EIS/OEIS will be reviewed and permits updated through the subsequent Northwest Training and Testing (NWTT) EIS/OEIS action described below.

4.2.1.6 Northwest Training and Testing Environmental Impact Statement/Overseas Environmental Impact Statement

The NOI to prepare the NWTT EIS/OEIS was published in February 2012 (77 FR 11497). The NWTT EIS addresses adjustments to training and testing activities previously analyzed in the NWTRC EIS/OEIS and other environmental documents from current levels to levels needed to support Navy requirements in 2015, and to accommodate evolving mission requirements associated with force structure changes. However, most of the training and testing activities analyzed in the NWTT EIS/OEIS have been evaluated in previous environmental documents. The public draft of the EIS/OEIS was released on 24 January 2014. The continued training supported by the installation of the EW range that is covered in this EA is being addressed in the NWTT EIS/OEIS. Because training levels would continue at present levels with regard to the Proposed Action, the net effect on cumulative impacts should be negligible.

4.2.2 OTHER ENVIRONMENTAL CONSIDERATIONS

The analysis of cumulative impacts included other environmental considerations as well as a review of federal, State, and local projects. This EA analyzed cumulative impacts that focused only on the relevant actions that currently affect, or reasonably could affect, the resources in the Study Area. Past and present actions are considered part of the affected environment.

4.2.2.1 Okanogan County All-Terrain Vehicles Policy

Okanogan County has proposed allowing all-terrain vehicles to use 597 additional miles of county roads, both paved and unpaved, with speed limits up to 35 miles per hour. There are already 336 miles of county roads open to all-terrain vehicle riders. In June 2014, environmental groups began appealing the

policy decision with the Okanogan County commissioners asking for an environmental impact statement or to revise the proposal to eliminate paved roads, roads that lead to public lands, and roads with only short sections open to all-terrain riders.

4.2.2.2 South End Motorized Recreation Management Project

In May 2014, the Colville National Forest published A Finding of No Significant Impact to implement Alternative 3 of the Environmental Assessment which includes Forest Plan Amendment #33. Alternative 3 will improve the system of designated routes for motor vehicle use, manage dispersed camping sites, and rehabilitate resource damage linked to motor vehicle use.

4.2.2.3 National Forests Management Plans

As required by the National Forest Management Act of 1976, each national forest administrative unit has its own land and resource management plan. The plans are intended to be strategic and programmatic in nature. They are intended to have a 15-year life and amendments are utilized to accommodate changes in the landscape and advances in knowledge, science, and technology.

The Colville National Forest land and resource management plan was published in 1988 and has benefited from amendments and supplementation by the Northeast Washington Forestry Coalition by creation of timber management, restoration, and wilderness protection plans.

Management of the Olympic National Forest is guided by the 1990 Land and Resource Management Plan as amended by the 1994 Northwest Forest Plan. The plan establishes areas designed to serve as habitat for late-successional and old growth related species including the northern spotted owl; adaptive management areas, and riparian reserves.

The Okanogan National Forest Land and Resource(s) Management Plan was developed in 1989 and is a tool that provides a framework and broad guidance for making management decisions.

4.2.2.4 Climate Change and Greenhouse Gas Emissions

Climate change is a global concern, and greenhouse gas emissions are a concern from a cumulative perspective because individual sources of greenhouse gas emissions are not large enough to have an appreciable impact on climate change. Greenhouse gases trap heat within the surface and the lowest portion of the earth's atmosphere, causing heating at the surface of the earth. Scientific evidence indicates a trend of increasing global temperature over the past century due to increasing greenhouse gas emissions from human activities (Council on Environmental Quality 2010). The Council on Environmental Quality (2010) provided guidance on consideration of the impacts of climate change and greenhouse gas emissions, which states that "if a proposed action would be reasonably anticipated to cause direct emissions of 25,000 metric tons or more of carbon dioxide equivalent greenhouse gas emissions on an annual basis, agencies should consider this an indicator that a quantitative and qualitative assessment may be meaningful to decision makers and the public."

The Navy is committed to improving energy security and environmental stewardship by reducing reliance on fossil fuels. The Navy is actively developing and participating in energy, environmental, and climate change initiatives that will increase use of alternative energy and help conserve the world's resources for future generations. The Navy Climate Change Roadmap (U.S. Department of the Navy 2010b) identifies actions the Environmental Readiness Division is taking to implement EO 13514 (*Federal Leadership in Environmental, Energy, and Economic Performance*) and EO 13423 (*Strengthening Federal Environmental, Energy, and Transportation Management*). The Navy's Task Force Energy is responding

to the Secretary of the Navy's energy goals through energy security initiatives that reduce the Navy's carbon footprint. The 5-year Climate Change Roadmap action items, objectives, and desired impacts are organized to focus on strategies, policies and plans, operations and training, investments, strategic communications and outreach, and environmental assessment and prediction.

4.3 SUMMARY OF CUMULATIVE IMPACTS

In accordance with Council on Environmental Quality guidance (Council on Environmental Quality 2010), the cumulative impacts analysis focused on impacts that are "truly meaningful." The level of analysis for each resource was commensurate with the intensity of the impacts identified in Chapter 3 (Affected Environment and Environmental Consequences). No significant contribution of military activities associated with the Proposed Action to cumulative impacts were identified when added to other past, present, and reasonably foreseeable future actions. The discussions presented in Chapter 3 of this EA indicate that implementation of the Proposed Action, Alternative 1, or Alternative 2 would not significantly impact the resources that have been evaluated (public health and safety, biological resources, noise, air quality, and visual resources). The evaluation of other actions that are reasonably foreseeable in the Study Area, and other environmental considerations, indicated that procedures and processes are implemented to minimize or avoid cumulative impacts. Therefore, the proposed activities under Alternative 1 and Alternative 2 would not result in significant cumulative impacts on the resources evaluated.

TABLE OF CONTENTS

<u>5</u>	OTHER CONSIDERATIONS	<u>5-1</u>
5.1	CONSISTENCY WITH OTHER FEDERAL, STATE, AND LOCAL PLANS, POLICIES, AND REGULATIONS	5-1
	IRREVERSIBLE OR IRRETRIEVABLE COMMITMENT OF RESOURCES	
	RELATIONSHIP BETWEEN LOCAL SHORT-TERM USES OF THE ENVIRONMENT AND MAINTENANCE AND HANCEMENT OF LONG-TERM BIOLOGICAL PRODUCTIVITY	5-4

LIST OF TABLES

BLE 5-1: SUMMARY OF ENVIRONMENTAL COMPLIANCE FOR THE PROPOSED ACTION
--

LIST OF FIGURES

There are no figures in this section.

5 OTHER CONSIDERATIONS

5.1 CONSISTENCY WITH OTHER FEDERAL, STATE, AND LOCAL PLANS, POLICIES, AND REGULATIONS

Based on evaluation with respect to consistency and statutory obligations, the Navy's Proposed Action for the Pacific Northwest EW Range EA does not conflict with the objectives or requirements of federal, state, regional, or local plans, policies, or legal requirements. Table 5-1 summarizes environmental compliance requirements that were considered in preparing this EA.

Plans, Policies, and Controls	Responsible Agency	Status of Compliance
Clean Air Act (CAA) (42 U.S.C. §§ 7401 et seq.) CAA General Conformity Rule (40 C.F.R. § 93[B]) State Implementation Plan (SIP)	United States Environmental Protection Agency (USEPA)/State of Washington	The CAA is the comprehensive federal law that regulates air emissions from stationary and mobile sources. The Proposed Action would not conflict with attainment and maintenance goals established in SIPs. A CAA conformity determination will not be required because emissions attributable to the alternatives including the Proposed Action would be below <i>de minimis</i> thresholds.
Clean Water Act (CWA) (33 U.S.C. 1251 et seq.)	USEPA/State of Washington	The CWA is an act to provide for water pollution control activities in the Public Health Service of the Federal Security Agency and in the Federal Works Agency, and for other purposes. The Act's objective is to restore and maintain the chemical, physical, and biological integrity of the Nation's waters. The Proposed Action would not conflict with goals established in SIPs. No permits are required under the CWA Sections 401, 402, or 404 (b) (1).
Rivers and Harbors Act (33 U.S.C. §§401–426)	U.S. Army Corps of Engineers	No permit is required under the Rivers and Harbors Act as no construction in navigable waterways is proposed.
NEPA of 1969 (42 U.S.C. §§4321, et seq.) Council on Environmental Quality Regulations for Implementing the Procedural Provisions of NEPA (40 C.F.R. §§1500–1508) Navy Procedures for Implementing NEPA (32 C.F.R. §775)	Navy	This EA has been prepared in accordance with NEPA, CEQ regulations, and the Navy's NEPA procedures. The Proposed Action would not result in significant impacts, and thus an EIS is not required.
Endangered Species Act (ESA) (16 U.S.C. §§ 1531 et seq.)	U.S. Fish and Wildlife Service (USFWS)	The ESA established protection over and conservation of threatened and endangered species and the ecosystems upon which they depend. The Navy has determined that the activities associated with the Proposed Action would result in an effect determination of "may affect, not likely to adversely affect" for all ESA-listed species present within the action area. The Navy's effect determinations for listed species within the Action Area have not changed as a result of new information, no take will occur, and previous consultations and concurrences remain in effect. Therefore, the Navy has determined that the project does not meet the ESA triggers for re- initiation criteria set for in 50 CFR 401.16 and is not re- initiating ESA consultation at this time.

Table 5-1: Summary of Environmental Compliance for the Proposed Action

Plans, Policies, and Controls	Responsible Agency	Status of Compliance
Marine Mammal Protection Act (MMPA) (16 U.S.C. §§1361–1407)	National Marine Fisheries Service (NMFS)	The MMPA governs activities with the potential to harm, disturb, or otherwise "harass" marine mammals. The Proposed Action is not expected to result in injury or harassment of any marine mammal as defined by the MMPA.
Migratory Bird Treaty Act (16 U.S.C. §§ 703–712)	USFWS	The Migratory Bird Treaty Act prohibits the taking, killing, or possessing of migratory birds or the parts, nests, or eggs of such birds, unless permitted by regulation. The 2003 National Defense Authorization Act provides that the Armed Forces may take migratory birds incidental to military readiness activities provided that, for those ongoing or proposed activities that the Armed Forces determine may result in a significant adverse effect on a population of a migratory bird species, the Armed Forces confer and cooperate with the Service to develop and implement appropriate conservation measures to minimize or mitigate such significant adverse effects. Implementation of the Proposed Action would cause no significant adverse effect on a population of migratory bird species. The Proposed Action would not have a significant impact on migratory birds and would comply with applicable requirements of the MBTA.
Bald and Golden Eagle Protection Act (16 U.S.C. 668–668d)	USFS	This Act prohibits anyone, without a permit issued by the Secretary of the Interior, from "taking" bald eagles, including their parts, nests, or eggs. Implementation of the Proposed Action would not result in an adverse effect on Bald or Golden Eagles as their protection is defined in the Bald and Golden Eagle Protection Act.
National Historic Preservation Act (36 C.F.R. §800)	Navy/SHPO	The Proposed Action would not result in any negative impacts, change, or alter cultural resources of surrounding areas. In a letter from the SHPO dated October 16, 2012, the extant building of the Navy Facility Pacific Beach has been determined not eligible for inclusion in the National Register of Historic Places due to low integrity. In an additional letter from the SHPO dated May 22, 2014, the SHPO has concurred with the Navy's findings that no historic properties would be affected by the Proposed Action.
Magnuson-Stevens Fishery Conservation and Management Act (16 U.S.C. §§1801–1891)	NMFS	The Proposed Action would have no adverse effect on EFH. Therefore, EFH consultation with the NMFS is not required.
Coastal Zone Management Act (CZMA) (16 U.S.C. 1456, 15 C.F.R. part 930)	NOAA	A federal action is subject to CZMA federal consistency requirements if the action will have any reasonably foreseeable direct or indirect effect on any costal use or resource. The Proposed Action has no such reasonably foreseeable effects.

Plans, Policies, and Controls	Responsible Agency	Status of Compliance
EO 12898, Federal Actions to Address Environmental Justice in Minority Populations and Low- Income Populations (58 FR 7269 [16 February 1994])	Navy	The Proposed Action would not result in any disproportionately high and adverse human health or environmental effects on minority or low-income populations. No significant unavoidable impacts on traditional cultural resources are anticipated to result from the Proposed Action. In the event that previously unrecorded or unevaluated cultural resources are encountered, the Navy would manage these resources in accordance with the NHPA and other federal and State laws, Navy and DoD regulations and instructions, and DoD American Indian Policy.
EO 13045, Protection of Children from Environmental Health Risks and Safety Risks (62 FR 19885 [23 April 1997])	Navy	The Proposed Action would not result in environmental health risks and safety risks that may disproportionately affect children.
EO 13175, Consultation and Coordination with Indian Tribal Governments	Navy/USFS	This order is to establish a regular and meaningful consultation and collaboration with tribal officials in the development of federal policies that have tribal implications, to strengthen the United States government-to-government relationships with Indian tribes, and to reduce the imposition of unfunded mandates upon Indian tribes. The Proposed Action is consistent with the comprehensive national policy for the Consultation and Coordination with Indian Tribal Governments. Tribal notification and coordination occurred during April and May 2014 (See Appendix B). Additionally, Tribal notification of the availability of the Draft EA for review and comment occurred on 31 July 2014 (See Appendix B).

Notes: CEQ = Council on Environmental Quality, C.F.R. = Code of Federal Regulations, DoD = Department of Defense, EA = Environmental Assessment, EIS = Environmental Impact Statement, EO = Executive Order, ESA = Endangered Species Act, MBTA = Migratory Bird Treaty Act, Navy = United States (U.S.) Department of the Navy, NEPA = National Environmental Policy Act, NHPA = National Historic Preservation Act, NOAA = National Oceanic and Atmospheric Administration, SHPO = State Historic Preservation Officer, USFS = United States Forestry Service, USFWS = U.S. Fish and Wildlife Service, U.S.C. = U.S. Code

5.2 IRREVERSIBLE OR IRRETRIEVABLE COMMITMENT OF RESOURCES

NEPA requires that environmental analysis include identification of "any irreversible and irretrievable commitments of resources which would be involved in the Proposed Action should it be implemented." [NEPA Sec. 102 (2)(C)(v), 42 U.S.C. §4332]. Irreversible and irretrievable resource commitments are related to the use of nonrenewable resources and the effects that the uses of these resources have on future generations. Irreversible effects primarily result from the use or destruction of a specific resource (e.g., energy or minerals) that cannot be replaced within a reasonable time frame. Irretrievable resource commitments involve the loss in value of an affected resource that cannot be restored as a result of the action (e.g., the disturbance of a cultural site). For the alternatives, including the Proposed Action, most resource commitments are neither irreversible nor irretrievable. Most impacts are short term and temporary or, if long lasting, are negligible. No habitat associated with threatened or endangered species would be lost as result of implementation of the Proposed Action.

The renovation of Building 104 and the construction of a tower would result in the irretrievable commitment of nonrenewable energy resources, primarily in form of fossil fuels. Implementation of the proposed action would require fuels used by generators and ground vehicles. Therefore, consumption of fuel would temporarily increase and this nonrenewable resource would be considered irreversibly lost. However, the fuel and greenhouse gas emissions savings over the 20-year time span of the special use permit from aircraft not having to make the 800 nm round trip to Mountain Home Air Force Base, as described under the No Action Alternative, would result in a dramatic reduction in total fuel consumption and a corresponding reduction in green house gases.

5.3 RELATIONSHIP BETWEEN LOCAL SHORT-TERM USES OF THE ENVIRONMENT AND MAINTENANCE AND ENHANCEMENT OF LONG-TERM BIOLOGICAL PRODUCTIVITY

NEPA requires an analysis of the relationship between a project's short-term impacts on the environment and of the effects that these impacts may have on the maintenance and enhancement of the long-term productivity of the affected environment. Impacts that narrow the range of beneficial uses of the environment are of particular concern. This refers to the possibility that choosing one development option reduces future flexibility in pursuing other options, or that giving over a parcel of land or other resource to a certain use eliminates the possibility of other uses being performed at the site. The Proposed Action would occur on government-owned lands, either operated by the Navy or the USFS. The nature of activities for the Proposed Action would not differ from current uses of these areas. Therefore, implementation of the Proposed Action would not result in significant impacts on sensitive resources. As a result, it is not anticipated that the Proposed Action would result in any environmental impacts that would permanently narrow the range of beneficial uses of the environment or pose long-term risks to health, safety, or the general welfare of the public.

TABLE OF CONTENTS

6	LIST OF PREPARERS	6-1
6.1	GOVERNMENT PREPARERS	6-1
6.2	CONTRACTOR PREPARERS	6-1

LIST OF TABLES

There are no tables in this section.

LIST OF FIGURES

There are no figures in this section.

6 LIST OF PREPARERS

6.1 GOVERNMENT PREPARERS

John G. Mosher, Commander, U.S. Pacific Fleet Northwest Environmental Program Manager

Gerald T. Sodano, Naval Air Station Whidbey Island COMPACFLT NWTRC Range Complex Sustainment Coordinator

Charles Escola, Naval Facilities Engineering Command, Northwest Environmental Planner and Project Manager

Kimberly Kler, Naval Facilities Engineering Command, Northwest Navy Technical Lead

Tiffany Nabors, Naval Facilities Engineering Command, Northwest Wildlife Biologist

George Hart, Commander, Navy Region Northwest N40 Environmental

Anna Whalen, Naval Facilities Engineering Command, Northwest Environmental Planner

6.2 CONTRACTOR PREPARERS

Laura Egendorf (ManTech International Corporation), Technical Editor B.A., English, Wesleyan University

- Matthew Hahn (ManTech International Corporation), Project Manager/Military Operations Specialist B.A., Business, University of St. Thomas, St. Paul, MN
- Marya Kaminski (ManTech International Corporation), Junior Biologist B.A., Environmental Studies: Biology/Ecology, Washington University in St. Louis
- Neomi Mustain (ManTech International Corporation), Geographic Information Systems Analyst M.S., Earth Sciences, University of California, Santa Cruz B.A., Geography, University of California, Los Angeles
- Jonathon Nicholls (ManTech International Corporation), Military Operations Specialist M.A., Business Management, National University B.S., Applied Mathematics, University of North Dakota
- Karyn Palma (ManTech International Corporation), Technical Editor B.A., Environmental Studies, University of California, Santa Barbara

Heather Turner (ManTech International Corporation), Assistant Project Manager/Biologist M.A.S., Marine Biodiversity and Conservation, Scripps Institution of Oceanography B.S., Environmental Science, University of California, Berkeley

Brian D. Wauer (ManTech International Corporation), Director, Range and Environmental Services/Military Operations Specialist

B.S., Administrative Management, University of Arkansas

B.S., Industrial Management, University of Arkansas

Karen Waller (ManTech International Corporation), Vice President, Environmental, Range and Sustainability Services/Quality Assurance B.S., Public and Environmental Affairs, Indiana University

Lawrence Wolski (ManTech International Corporation), Marine Scientist M.S., Marine Sciences, University of San Diego B.S., Biology, Loyola Marymount University

TABLE OF CONTENTS

<u>7</u> <u>REFERENCES</u>	<u>7-1</u>
ABSTRACT	7-1
EXECUTIVE SUMMARY	7-1
CHAPTER 1: PURPOSE AND NEED	7-1
CHAPTER 2: DESCRIPTION OF PROPOSED ACTION AND ALTERNATIVES	7-1
CHAPTER 3: AFFECTED ENVIRONMENT AND ENVIRONMENTAL CONSEQUENCES	7-2
SECTION 3.0: INTRODUCTION	7-2
SECTION 3.1: PUBLIC HEALTH AND SAFETY	7-2
SECTION 3.2: BIOLOGICAL RESOURCES	
SECTION 3.3: NOISE	7-7
SECTION 3.4: AIR QUALITY	7-8
SECTION 3.5: VISUAL RESOURCES	7-8
CHAPTER 4: CUMULATIVE IMPACTS	7-8
CHAPTER 5: OTHER CONSIDERATIONS	7-9
CHAPTER 6: LIST OF PREPARERS	7-9

LIST OF TABLES

There are no tables in this section.

LIST OF FIGURES

There are no figures in this section.

7 REFERENCES

ABSTRACT

There are no references in this section.

EXECUTIVE SUMMARY

There are no references in this section.

CHAPTER 1: PURPOSE AND NEED

- U.S. Department of Agriculture. (1988). Land and Resource Management Plan, Colville National Forest. U.S. Forest Service. Accessed online on 7/24/2014 at: http://www.fs.usda.gov/main/colville/landmanagement/planning
- U.S. Department of Agriculture. (1989). Okanogan National Forest Land and Resource Management Plan. U.S. Forest Service, Pacific Northwest Region. Accessed online on 7/24/2014 at: http://www.fs.usda.gov/detail/okawen/landmanagement/planning/?cid=STELPRDB5335612
- U.S. Department of Agriculture. (1990). Land and Resource Management Plan, Wenatchee Forest Plan. U.S. Forest Service, Pacific Northwest Region. Accessed online on 7/24/2014 at: http://www.fs.usda.gov/detail/okawen/landmanagement/planning/?cid=STELPRDB5335612
- U.S. Department of Agriculture. (1990). Land and Resource Management Plan for the Olympic National Forest. U.S. Forest Service, Pacific Northwest Region
- U.S. Department of Agriculture. (1994). Standards and Guidelines for Management of Habitat for Late-Succession and Old-Growth Forest-Related Species within the Range of the Northern Spotted Owl. Department of the Interior
- U.S. Department of the Navy. (2005). Environmental Assessment for Replacement of EA-6B Aircraft with EA-18G Aircraft at Naval Air Station Whidbey Island, Washington.
- U.S. Department of the Navy. (2008). Final Environmental Impact Statement for the Introduction of the P-8A Multi-Mission Maritime Aircraft into the U.S. Navy Fleet P-8A multi-mission aircraft.
- U.S. Department of the Navy. (2010). Northwest Training Range Complex Environmental Impact Statement.
- U.S. Department of the Navy. (2012). Environmental Assessment for the Transition of Expeditionary EA-6B Prowler Squadrons to EA-18G Growler at Naval Air Station Whidbey Island, Oak Harbor, Washington.
- U.S. Fish and Wildlife Service. (2010).Biological Opinion for U.S. Pacific Fleet Northwest Training Range Complex in the Northern Pacific Coastal Waters off the States of Washington, Oregon, and California and Activities in Puget Sond and Airspace over the State of Washington, USA.

CHAPTER 2: DESCRIPTION OF PROPOSED ACTION AND ALTERNATIVES

Joint Chiefs of Staff. (2007). Electronic Warfare. Joint Publication 3-13.1.

Joint Chiefs of Staff. (2012). Doctrine Update for JP 3-13.1, Electronic Warfare.

CHAPTER 3: AFFECTED ENVIRONMENT AND ENVIRONMENTAL CONSEQUENCES

SECTION 3.0: INTRODUCTION

There are no references in this section.

SECTION 3.1: PUBLIC HEALTH AND SAFETY

Focke F, Schuermann D, Kuster N, Schär P. (November 2009). DNA fragmentation in human fibroblasts under extremely low frequency electromagnetic field exposure. *Mutation Research* 683 (1–2): 74–83.

Joint Chiefs of Staff. (2012). Electronic Warfare. Joint Publication 3-13.1.

U.S. Census Bureau. (2013, March 11). State & county Quickfacts: Washington, Retrieved March 28, 2013, from http://quickfacts.census.gov.

SECTION 3.2: BIOLOGICAL RESOURCES

- Almack, J.A., W.L. Gaines, R.H. Naney, P.H. Morrison, J.R. Eby, G.F. Wooten, M.C. Snyder, S.H. Fitkin, and E.R. Garcia. (1993). North Cascades grizzly bear ecosystem evaluation: final report. Interagency Grizzly Bear Committee, Denver, CO, USA.
- Archibald, W. R., Ellis, R. and Hamilton, A. N. (1987). Responses of Grizzly Bears to Logging Truck Traffic in the Kimsquit River Valley, British Columbia. Bears: Their Biology and Management, Vol. 7, A Selection of Papers from the Seventh International Conference on Bear Research and Management. Pages 251-257.
- Aubry, K. B., G. M. Koehler, and J. R. Squires. (2000). Ecology of Canada lynx in southern boreal forests. Pages 373-396 in If Ruggiero, K. B. Aubry, S. W. Buskirk, G. M. Koehler, C. J. Krebs, K. S. McKelvey and J. R. Squires, editors. Ecology and conservation of lynx in the United States. University Press of Colorado, Denver, CO.
- Balmori, A. (2009). Electromagnetic pollution from phone masts, effects on wildlife. *Pathophysiology 16*, 191-199.
- Banfield, A.W.F. (1974). The mammals of Canada. Univ. Toronto Press, Toronto, Ont. 438 pp.
- Becker, S. A., P. F. Frame, D. Martorello, and E. Krausz. (2013). Washington gray wolf conservation and management 2012 annual report. Pages WA-1 to WA-16 in U.S. Fish and Wildlife Service Rocky Mountain Wolf Program 2012 Annual Report, U.S. Fish and Wildlife Service, Helena, Montana.
- Berman, Megan. (2013). FWS Proposes Additional Canada Lynx Critical Habitat. The Wildlife Society News. 1 October 2013. http://news.wildlife.org/wpn/fws-proposes-additional-canada-lynxcritical-habitat/
- Blanchard, B.M., and R.R. Knight. (1991). Movements of Yellowstone grizzly bears. Biological Conservation 58: 41-67.

- Bruderer, B., D. Peter and T. Steuri. (1999). Behavior of migrating birds exposed to X-band and a bright light beam. Journal of Experimental Biology 202: 1015-1022.
- Burke Museum of Natural history and Culture. (2013). Mammals of Washington; Grizzly Bear (Ursus arctos). Seattle, WA. http://collections.burkemuseum.org/mamwash/carnivora.php#Grizzly Bear
- Carter, H.R. and J.L. Stein. (1995). Moltand plumages in the annual cycle of the Marbled Murrelet. In: C.J. Ralph, G.L.Hunt, Jr., J.F. Piatt, and M.G. Raphael (eds.), Ecology and conservation of the marbled murrelet in North America: an interagency scientific evaluation. USDA Forest Service, General Technical Report PSW-GTR-000. pp 99-109.
- Conservation Northwest. (2012). Overview: Washington's Gray Wolves. Updated March 2012. Seattle, WA. Kit McGurn. http://www.conservationnw.org/what-we-do/wildlife-habitat/wolf-activismpacket/living-with-wolves-background-info.
- Davis, Raymond J.; Dugger, Katie M.; Mohoric, Shawne; Evers, Louisa; Aney, William C. (2011).
 Northwest Forest Plan—the first 15 years (1994–2008): status and trends of northern spotted owl populations and habitats. Gen. Tech. Rep. PNWGTR-850. Portland, OR: U.S. Department of Agriculture, Forest Service, Pacific Northwest Research Station. 147 p.
- Fernie, K.J., Leonard, N.J., & Bird, D. M. (2000). Behavior of free-ranging and captive American kestrels under electromagnetic fields. *Journal of Toxicology. Environmental Health, Part A.* 597-603.
- Fernie, K.J. & Bird, D.M. (2001). Evidence of oxidative stress in American kestrels exposed to electromagnetic fields. *Environmental Research. A 86*, 198-207.
- Fernie, K.J. & Reynolds, S.J. (2005). The effects of electromagnetic fields from power lines on avian reproductive biology and physiology: a review. *Journal of Toxicology. Environmental Health, Part B.* 127-140.
- Hamer Environmental L.P. (2006). Terrestrial Mollusk Surveys and Species Habitat Assessments for Olympic National Park, Queets Area, DNR Road 010 Project. Olympic National Park. Port Angeles, Washington. Appendix 2.
- Hebblewhite, M. and D. W. Smith. (2010). Wolf community ecology: ecosystem effects of recovering wolves in Banff and Yellowstone national parks. Pages 69-120 *in* M. Musiani, L. Boitani, and P. C. Paquet. The world of wolves: new perspectives on ecology, behavior, and management. University of Calgary Press, Calgary, Alberta.
- Koehler, G. M. and Maletzke, B. T. (n.d.). Lynx in the State of Washington. Washington Department of Fish and Wildlife. Wild Cat News: p. 1-4. www.cougarnet.org. http://www.cougarnet.org/wcn2-1/Washington%20Lynx%5B1%5D.pdf
- Koehler, G. M., B. T. Maletzke, J. A. Von Kienast, K. B. Aubry, R. B. Wielgus, and R. H. Naney. (2008).
 Habitat fragmentation and the persistence of lynx populations in Washington state. Journal of Wildlife Management 72:1518–1524.

- LeFranc, M.N., Jr., M.B. Moss, K.A. Patnode, and W.C. Sugg III, editors. (1987). Grizzly bear compendium. The National Wildlife Federation, Washington, DC, USA.
- Marks, T.A., Ratke, C.C., & English, W. O. (1995). Strain voltage and developmental, reproductive and other toxicology problems in dogs, cats, and cows: a discussion. *Veterinary and Human Toxicology*, *37*, 163-172.
- McCown, J.W., Kubilis, P., Eason, T.H., and Scheick, B.K. (2009). Effect of traffic volume on American black bears in central Florida, USA. Ursus 20(1):39–46.
- Murray, D. L., D. W. Smith, E. E. Bangs, C. Mack, J. K. Oakleaf, J. Fontaine, D. Boyd, M. Jiminez, C. Niemeyer, T. J. Meier, D. Stahler, J. Holyan, and V. J. Asher. (2010). Death from anthropogenic causes is partially compensatory in recovering wolf populations. Biological Conservation 143:2514-2524.
- National Parks Service. (2014). Terrestrial Mammal Species List Olympic National Park. Accessed on 24 July 2014 from <u>http://www.nps.gov/olym/naturescience/mammal-species-list.htm</u>
- NatureServe. (2013). NatureServe Explorer: An online encyclopedia of life [web application]. Version 7.1. NatureServe, Arlington, Virginia. Available http://www.natureserve.org/explorer. (Accessed: March 20, 2013).
- Nelson, S. K. (1997). Marbled Murrelet (Brachyramphus marmoratus). In The Birds of North America, No. 276 (A. Poole and F. Gill, eds.). The Academy of Natural Sciences, Philadelphia, PA, and the American Ornithologists Union, Washington, D.C.
- Nishimura, T., Okano, H., Tada, H., Nishimura, E., Sugimoto, K., Mohri, K., & Fukushima, M. (2010). Lizards respond to an extremely low-frequency electromagnetic field. *Journal of Experimental Biology, 213,* 1985-90.
- North Cascades Grizzly Bear Recovery Team. (2004). Recovery plan for grizzly bears in the North Cascades of British Columbia. B.C. Ministry of Environment.
- Northrup, J. M., Pitt, J., Muhly, T. B., Stenhouse, G. B., Musiani, M., Boyce, M. S. (2012), Vehicle traffic shapes grizzly bear behaviour on a multiple-use landscape. Journal of Applied Ecology, 49: 1159–1167.
- Oregon Fish and Wildlife Office. (2012). Species Fact Sheet Northern spotted owl. Status: Threatened; Critical Habitat: Designated. http://www.fws.gov/oregonfwo/species/data/NorthernSpottedOwl/
- Parris, K. M., and A. Schneider. (2008). Impacts of traffic noise and traffic volume on birds of roadside habitats. Ecology and Society 14(1): 29.
- Phillips, L.M., Mace, R., and Meier, T. (2010). Assessing impacts of traffic on large mammals in Denali National Park and Preserve. Park Science 27 (2), 61-65.
- Raphael, Martin G., Falxa, Gary A., Dugger, Katie M., Galleher, Beth M., Lynch, Deanna, Miller, Sherri L., Nelson, S. Kim, Young, Richard D. (2011). Northwest Forest Plan—the first 15 years (1994–2008):

status and trend of nesting habitat for the marbled murrelet. Gen. Tech. Rep. PNW-GTR-848. Portland, OR: U.S. Department of Agriculture, Forest Service, Pacific Northwest Research Station. 52 p

- Regional Ecosystem Office. (1994). Northwest Forest Plan (NWFP) Standards and Guidelines for Management of Habitat for Late-Successional and Old-Growth Forest Related Species within the Range of the Northern Spotted Owl. Forest Service and Bureau of Land Management Planning Documents within the Range of the Northern Spotted Owl.
- Salford, L.G, Brun, A. E., Eberhardt, J. L., Malmgren, L. & Persson, B. R. (2003). Nerve cell damage in mammalian brain after exposure to microwaves from GSM mobile phone lines. *Environmental Health Perspectives 11*, 881-893.
- Servheen, C. (1999). Status and management of the grizzly bear in the lower 48 United States. Pages 50-54 in C. Servheen, S. Herrero, and B. Peyton, compilers. Bears: Status survey and conservation action plan. IUCN/SSC Bear and Polar Bear Specialist Groups.
- Smith, D. W., E. E. Bangs, J. K. Oakleaf, C. Mack, J. Fontaine, D. Boyd, M. Jimenez, D. H. Pletscher, C. C. Niemeyer, T. J. Meier, D. R. Stahler, J. Holyan, V. J. Asher, and Murray, D. L. (2010). Survival of colonizing wolves in the northern Rocky Mountains of the United States, 1982–2004. Journal of Wildlife Management 74:620-634. Doi: 10.2193/2008-584
- Stinson, D. W. (2001). Washington state recovery plan for the lynx. Washington Department of Fish and Wildlife, Olympia, Washington. 78 pp.
- Thomas, D.C., and D.R. Gray. (2002). Assessment and Update Status Report on the Woodland Caribou *Rangifer tarandus caribou* in Canada. Committee on the Status of Endangered Wildlife in Canada (COSEWIC). Ottawa. 98 pp.
- U.S. Department of Agriculture. (2013). Colville National Forest; Woodland Caribou. United States Forest Service. http://www.fs.usda.gov/detail/colville/learning/nature-science/?cid=fsbdev3_035324
- U.S. Department of the Navy (2006). Marine Resources Assessment for the Gulf of Alaska Operating Area.
- U.S. Department of the Navy. (2010). Northwest Training Range Complex Environmental Impact Statement.
- U.S. Department of Transportation (USDOT). (1995). Highway Traffic Noise Analyses and Abatement: Policy and Guidance. U.S. Department of Transportation, Federal Highway Administration, Office of Environment and Planning, Noise and Air Quality Branch, Washington, D.C.
- U.S. Fish and Wildlife Service. (2005). *Regional Seabird Conservation Plan, Pacific Region*. Portland, OR, U.S. Fish and Wildlife Service, Migratory Birds and Habitat Programs, Pacific Region: 264.
- U.S. Fish and Wildlife Service. (2006). Estimating the effects on auditory and visual disturbance to northern spotted owls and marbled murrelets.

- U.S. Fish and Wildlife Service. (2007). Recovery plan for Hackelia venusta (Showy Stickseed). U.S. Fish and Wildlife Service, Portland, Oregon. xii + 60 pages.
- U.S. Fish and Wildlife Service. (2009). Marbled Murrelet (Brachyramphus marmoratus); 5-Year Review. Washington Fish and Wildlife Office. Lacey, WA.
- U.S. Fish and Wildlife Service. (2011a). Grizzly Bear (Ursus arctos horribilis); 5-Year Review: Summary and Evaluation. Grizzly Bear Recovery Office. Missoula, Montana.
- U.S. Fish and Wildlife Service. (2011b). Endangered and Threatened Wildlife and Plants; Designation of Critical Habitat for the Southern Selkirk Mountains Population of Woodland Caribou (Rangifer tarandus caribou). Department of the Interior. FWS-R1-ES-2011-0096. http://www.defenders.org/publications/proposed_critical_habitat_designation.pdf
- U.S. Fish and Wildlife Service. (2011c). Revised Recovery Plan for the Northern Spotted Owl (Strix occidentalis caurina). U.S. Fish and Wildlife Service, Portland, Oregon. xvi + 258 pp.
- U.S. Fish and Wildlife Service. (2011d). Endangered and Threatened Wildlife and Plants; Revised Critical habitat for the Marbled Murrelet. Federal Register. Volume 76: 193, 61599-61621.
- U.S. Fish and Wildlife Service. (2012). 90-Day Finding on a Petition To Delist the Southern Selkirk Mountains Population of Woodland Caribou: Notice of 90-day petition finding and initiation of status review. 77 FR 75091. December 19, 2012.
- U.S. Fish and Wildlife Service. (2013). Species Profile; Grizzly Bear (Ursus arctos horribilis). Environmental Conservation Online System. http://ecos.fws.gov/speciesProfile/profile/speciesProfile.action?spcode=A001.
- U.S. Forest Service (USFS). (1993). Meadows Area integrated resource analysis. U.S.D.A. For. Serv., Okanogan Nat. For., Tonasket and Winthrop Ranger Districts, U.S. For. Serv., Okanogan, WA.
- Wahl, T. R., Tweit, B., and Mlodinow, S. G., eds. (2005). Birds of Washington. Ore. State Univ. Press, Corvallis.
- Washington Department of Fish and Wildlife. (2011). 2011 Annual Report; Woodland Caribou (Rangifer tarandus caribou). Endangered Species. http://wdfw.wa.gov/conservation/endangered/species/woodland_caribou.pdf
- Washington Department of Fish and Wildlife. (2013). Priority Habitats and Species (PHS) on the Web. Interactive Mapping. http://fortress.wa.gov/dfw/gispublic/prodphsontheweb/viewer.aspx?auth=xlJvFmAC9DSTtGz0P ljiXP7fi7hcYdCA2lLWeXRbpN1kPiSWMVDHEQ==
- Washington Department of Fish and Wildlife. (2013a). Threatened and Endangered Wildlife in Washington: 2012 Annual Report. Listing and Recovery Section, Wildlife Program, Washington Department of Fish and Wildlife, Olympia. 251 pp.

- Washington Department of Fish and Wildlife. (2013b). Wildlife Survey and Data Management Database, Washington Department of Fish & Wildlife, 2013.). Priority Habitats and Species (PHS) on the Web. Interactive Mapping.
- Washington Fish and Wildlife Office. (2013). Listed and proposed endangered and threatened species and critical habitat; candidate species; and species of concern in Grays Harbor County. Prepared by the U.S. Fish and Wildlife Service. Revised April 24, 2013. http://www.fws.gov/wafwo/speciesmap/GraysHarbor042413.pdf
- Washington State Department of Fish and Wildlife. (2011). Gray Wolf (Canis lupus). Endangered Species Annual Report 2011. Pp. 22-24.
- Washington State Department of Fish and Wildlife. (2013). Gray Wolf Conservation and Management; Introduction. http://wdfw.wa.gov/conservation/gray_wolf/.
- Washington State Department of Natural Resources. (2006). Lynx Habitat Management Plan; For DNR-Managed Lands. April 2006.

SECTION 3.3: NOISE

- Federal Interagency Committee on Noise (FICON). (1992). Federal Agency Review of Selected Airport Noise Analysis Issues. August, 1992.
- Schomer, P.D. (2005). Criteria for Assessment of Noise Annoyance. Journal of Noise Control Engineering 53(4), 132-144.
- U.S. Army, Center for Health Promotion and Preventive Medicine. (2005). Operational Noise Manual.
- U.S. Department of the Interior (USDI). (2003) (revised September 2004). Biological Opinion and Letter of Concurrence for Effects to Bald Eagles, Marbled Murrelets, Northern Spotted Owls, Bull Trout, and Designated Critical Habitat for Marbled Murrelets and Northern Spotted Owls from the Olympic National Forest Program of Activities for August 5, 2003, to December 31, 2008. U.S. Department of Interior, Fish and Wildlife Service, Lacey, Washington.
- U.S. Department of the Navy (DoN), Naval Facilities Engineering Command. (1978). Planning in the Noise Environment; P-970.
- U.S. Department of the Navy (DoN). (2011). OPNAVINST 5090.1C. Chapter 20 Noise Prevention Ashore. October 30.
- U.S. Department of Transportation (USDOT). (1995). Highway Traffic Noise Analyses and Abatement: Policy and Guidance. U.S. Department of Transportation, Federal Highway Administration, Office of Environment and Planning, Noise and Air Quality Branch, Washington, D.C.
- U.S. Department of Transportation (USDOT). (2006). Construction Noise Handbook. Retrieved from http://www.fhwa.dot.gov/environment/noise/construction_noise/handbook/ as accessed on 2011, June 1.
- Washington Department of Transportation (WSDOT). (2013). Biological Assessment Preparation for Transportation Projects - Advanced Training Manual - Version 2013.

SECTION 3.4: AIR QUALITY

- Canadell, J. G., Le Que're', C., Raupach, M. R., Field, C. B., Buitenhuis, E. T., Ciais, P., Marlandi, G. (2007). *Contributions to accelerating atmospheric CO*₂ growth from economic activity, carbon intensity, and efficiency of natural sinks. Presented at the Proceeding of the National Academy of Sciences of the United States of America.
- Department of Commerce. (2011). Trends in atmospheric carbon dioxide. Retrieved from http://www.esrl.noaa.gov/gmd/ccgg/trends/index.html as accessed 2011, June 10.
- Department of Ecology State of Washington. (2013). Tacoma-Pierce County Nonattainment Area. Retrieved from http://www.ecy.wa.gov/programs/air/sips/designations/pm_tacoma.htm as accessed on 2013, March 21.
- Department of Ecology State of Washington. Retrieved from http://www.ecy.wa.gov/programs/air/AOP_Permits/AOP_permits.html as accessed on 2014, May 29.
- Pearson, P. N. & Palmer, M. R. (2000). Atmospheric carbon dioxide concentrations over the past 60 million years. *Nature, 406,* 695-699.
- Solomon, S., Qin, D., Manning, M., Chen, Z., Marquis, M., Averyt, K.B., Tignor, M. & Miller, H.L. (eds.). (2007). Climate change 2007: the physical science basis, contribution of Working Group I to the Fourth Assessment Report of the Intergovernmental Panel on Climate Change. Cambridge, United Kingdom and New York, NY: Cambridge University Press.
- U.S. Environmental Protection Agency. (2014). National Emissions Inventory for Clallam, Jefferson, Grays Harbor, Okanogan, Ferry, Stevens, and Pend Oreille Counties, Washington. Retrieved from http://www.epa.gov/ttn/chief/net/2011inventory.html as accessed on 2014, May 23.
- U.S. Environmental Protection Agency. (2010). Atmosphere Changes. Retrieved from http://www.epa.gov/climatechange/science/recentac.html as accessed 2011, June 10.

SECTION 3.5: VISUAL RESOURCES

There are no references in this section.

CHAPTER 4: CUMULATIVE IMPACTS

- Council on Environmental Quality. (1997). Considering cumulative effects under the national environmental policy act. Washington, D.C.: Executive Office of the President.
- Council on Environmental Quality. (2010). Draft NEPA guidance on consideration of the effects of climate change and greenhouse gas emissions. Prepared for heads of federal departments and agencies.
- U.S. Department of the Navy. (2008). Final Environmental Impact Statement for the Introduction of the P-8A Multi-Mission Maritime Aircraft into the U.S. Navy Fleet P-8A multi-mission aircraft.
- U.S. Department of the Navy. (2010a). Northwest Training Range Complex Environmental Impact Statement.

- U.S. Department of the Navy. (2010b). Navy climate change roadmap.
- U.S. Department of the Navy. (2012). Environmental Assessment for the Transition of Expeditionary EA-6B Prowler Squadrons to EA-18G Growler at Naval Air Station Whidbey Island, Oak Harbor, Washington.

CHAPTER 5: OTHER CONSIDERATIONS

There are no references in this chapter.

CHAPTER 6: LIST OF PREPARERS

There are no references in this chapter.

LIST OF SPECIES POTENTIALLY FOUND IN THE STUDY AREA

APPENDIX A

This Page Intentionally Left Blank

Table A-1: List of Species Potentially Found in the Study Area.

Common Name	Species Name	ESA Status	Region 6 Forest Service Status
Birds			
Aleutian Canada goose	Branta canadensis leucopareia	Species of Concern	
American Peregrine Falcon	Falco peregrinus anatum		Sensitive Species
Bald Eagle	Haliaeetus leucocephalus	Species of Concern	Management Indicator Species, Sensitive Species
Barred Owl	Strix varia varia		Management Indicator Species
Black swift	Cypseloides niger	Species of Concern	
Black-Backed Woodpecker	Picoides arcticus		Management Indicator Species
Blue Grouse	Dendragapus obscurus		Species of Interest
Brown pelican	Pelecanus occidentalis	Species of Concern	
Burrowing owl	Athene cunicularia	Species of Concern	
Cassin's auklet	Ptychoramphus aleuticus	Species of Concern	
Columbian sharp-tailed grouse	Tympanuchus phasianellus columbianus	Species of Concern	Sensitive Species
Common Loon	Gavia immer		Sensitive Species
Cooper's Hawk	Accipiter cooperii		Management Indicator Species
Downy Woodpecker	Picoides pubescens		Management Indicator Species
Dusky (Blue) Grouse	Dendragapus obscurus		Management Indicator Species
Gray Flycatcher	Empidonax wrightii		Sensitive Species
Great Blue Heron	Ardea herodias		Management Indicator Species
Great Gray Owl	Strix nebulosa		Sensitive Species
Greater sage grouse	Centrocercus urophasianus	Candidate	
Hairy Woodpecker	Picoides villosus		Management Indicator Species
Harlequin Duck	Histrionicus histrionicus		Sensitive Species
Lewis's Woodpecker	Melanerpes lewis		Management Indicator Species, Sensitive Species
Loggerhead shrike	Lanius Iudovicianus	Species of Concern	
Marbled Murrelet	Brachyramphus marmoratus	Threatened	
Northern Flicker	Colaptes auratus		Management Indicator Species
Northern goshawk	Accipiter gentilis	Species of Concern	
Northern Spotted Owl	Strix occidentalis caurina	Threatened	Management Indicator Species
Olive-sided flycatcher	Contopus cooperi	Species of Concern	
Oregon vesper sparrow	Pooecetes gramineus affinis	Species of Concern	
Peregrine falcon	Falco peregrinus	Species of Concern	
Pileated Woodpecker	Dryocopus pileatus		Management Indicator Species
Ruffed Grouse	Bonasa umbellus		Management Indicator Species
Sandhill Crane	Grus canadensis		Sensitive Species
Sharp-skinned Hawk	Accipiter striatus		Management Indicator Species
Sharp-Tailed Grouse	Tympanuchus phasianellus		Sensitive Species
Short-tailed albatross	Phoebastria albatrus	Endangered	
Spruce Grouse (Franklin's)	Falcipennis canadensis franklinii		Management Indicator Species

Common Name	Species Name	ESA Status	Region 6 Forest Service Status
Birds (continued)			
Streaked horned lark	Eremophila alpestris strigata	Proposed	
Three-Toed Woodpecker	Piocoides tridactylus	•	Management Indicator Species
Tufted puffin	Fratercula cirrhata	Species of Concern	
Western snowy plover	Charadrius alexandrinus nivosus	Listed	
White-Headed Woodpecker	Picoides albolarvatus		Sensitive Species
Williamson's Sapsucker	Sphyrapicus thyroideus		Management Indicator Species
Yellow-Bellied Sapsucker	Sphyrapicus varius		Management Indicator Species
Yellow-billed cuckoo	Coccyzus americanus	Candidate	
Mammals			
American Marten	Martes americana		Management Indicator Species
American Moose	Alces americanus		Management Indicator Species, Sensitive Species
Bighorn Sheep	Ovis canadensis		Species of Interest
Canada Lynx	Lynx canadensis	Threatened	Management Indicator Species
Columbia Black-tailed Deer	Ódocoileus hemionus columbianus		Management Indicator Species
Destruction Island shrew	Sorex trowbridgii destructioni	Species of Concern	
Fisher	Martes pennanti	Candidate	Sensitive Species
Gray Wolf	Canis lupis	Endangered	·
Gray Wolf (Rocky Mountain DPS)	Canis lupis		Sensitive Species
Grizzly Bear	Ursus arctos horribilis		Threatened
Keen's Myotis	Myotis keenii		Sensitive Species
Long-Eared Myotis	Myotis evotis	Species of Concern	
Mountain Goat	Oreamnos americanus		Sensitive Species
Mule Deer	Odocoileus hemionus		Management Indicator Species
North American Beaver	Castor canadensi		Management Indicator Species
North American Wolverine	Gulo gulo luteus	Proposed	Sensitive Species
Northern sea otter	Enhydra lutris kenyoni	Species of Concern	
(Olympic) Mazama pocket gopher	Thomomys mazama ssp. melanops)	Species of Concern	Sensitive Species
Olympic Marmot	Marmota olympus		Sensitive Species
Pacific Townsend's big-eared bat	Corynorhinus townsendii townsendii	Species of Concern	
Pine Marten	Martes americana		Management Indicator Species
Pygmy Shrew	Sorex hoyi		Sensitive Species
Red-tailed Chipmunk	Tamias Ruficaudus		Sensitive Species
Roosevelt Elk	Cervus canadensis roosevelti		Management Indicator Species
Townsend's Big-Eared Bat	Corynorhinus townsendii		Sensitive Species
Western gray squirrel	Sciurus griseus griseus	Species of Concern	Sensitive Species
White-tailed deer	Odocoileus virginianus		Management Indicator Species
Woodland Caribou	Rangifer tarandus	Endangered	

Table A-1: List of Species Potentially Found in the Study Area (continued).

Common Name	Species Name	ESA Status	Region 6 Forest Service Status
Fish			
Bull Trout	Salvelinus confluentus	Threatened	
Coastal cutthroat trout	Oncorhynchus clarki clarki	Species of Concern	
Dolly Varden	Salvelinus malma	Proposed	
Olympic Mudminnow	Novumbra hubbsi		Sensitive Species
Pacific lamprey	Lampetra tridentata	Species of Concern	
Pygmy whitefish	Prosopium coulteri	Species of Concern	
Redband trout	Oncorhynchus mykiss	Species of Concern	
River lamprey	Lampetra ayresi	Species of Concern	Sensitive Species
Umatilla Dace	Rhinichthys umatilla		Sensitive Species
Western brook lamprey	Lampetra richardsoni	Species of Concern	
Westslope cutthroat trout	Oncorhynchus clarki lewisi	Species of Concern	
Reptiles			
Sagebrush lizard	Sceloporus graciosus	Species of Concern	
Amphibians			
Cascades frog	Rana cascadae	Species of Concern	
Columbia torrent salamander	Rhyacotriton kezeri	Species of Concern	
Olympic Torrent Salamander	Rhyacotriton olympicus	Species of Concern	Sensitive Species
Tailed frog	Ascaphus truei	Species of Concern	
Van Dyke's Salamander	Plethodon vandykei	Species of Concern	Sensitive Species
Western toad	Bufo boreas	Species of Concern	
Invertebrates			
Blue-gray tail-dropper	Prophysaon coeruleum		Sensitive Species
Broadwhorl Tightcoil Snail	Pristiloma johnsoni		Sensitive Species
Delicate Emerald	Somatochlora franklini		Sensitive Species
Eastern Tailed Blue	Cupido comyntas		Sensitive Species
Fir Pinwheel	Radiodiscus abietum		Sensitive Species
Giant Columbia spire snail	Fluminicola columbiana	Species of Concern	
Golden Hairstreak	Habrodais grunus		Sensitive Species
Great Basin Fritillary	Speyeria egleis		Sensitive Species
Johnson's Hairstreak	Callophrys johnsoni		Sensitive Species
Keeled Jumping slug	Hemphillia burringtoni		Sensitive Species
Lupine Blue Butterfly	Plebejus lupini spangelatus		Sensitive Species
Lustrous copper	Lycaena cupreus		Sensitive Species
Magnum Mantleslug	Magnipelta mychophaga		Sensitive Species
Makah Copper	Lycaena mariposa charlottensis	Species of Concern	Sensitive Species
Malone jumping slug	Hemphillia dromedarius		Sensitive Species

Table A-1: List of Species Potentially Found in the Study Area (continued).

Table A-1: List of Sp	ecies Potentially	Found in the Stud	y Area (continued).
-----------------------	-------------------	-------------------	----------	-------------

Common Name	Species Name	ESA Status	Region 6 Forest Service Status
Invertebrates (continued)			
Meadow fritillary	Boloria bellona		Sensitive Species
Melissa arctic	Oeneis melissa		Sensitive Species
Newcomb's littorine snail	Algamorda newcombiana	Species of Concern	
Olympic Arctic	Oeneis chryxus valerata	•	Sensitive Species
Oregon silverspot butterfly	Speyeria zerene hippolyta	Listed	
Peck's Skipper	Polites peckius		Sensitive Species
Puget Blue or Blackmore's Blue	Plebejus icariodes blackmorei		Sensitive Species
Puget Oregonian	Cryptomastix devia		Sensitive Species
Rosner's Hairstreak	Callophrys nelsoni rosneri		Sensitive Species
Subartic Bluet	Coenagrion interrogatum		Sensitive Species
Subartic Darner	Aeshna subarctica		Sensitive Species
Tawny-edged Skipper	Polites themistocles		Sensitive Species
Taylor's checkerspot butterfly	Euphydryas editha taylori	Proposed	Sensitive Species
Valley Silverspot	Speyeria zerene bremnerii	Species of Concern	Sensitive Species
Whitehouse Emerald	Somatochlora whitehousei	•	Sensitive Species
Zigzag darner	Aeshna sitchensis		Sensitive Species
Plants	· ·		
Adder's tongue	Ophioglossum pusillum		Sensitive Species
Alpine azalea	Loiseleuria procumbens		Sensitive Species
Arctic aster	Eurybia merita		Sensitive Species
Aster curtus	white-top aster	Species of Concern	
Beaked sedge	Carex rostrata		Sensitive Species
Beaked spike rush	Eleocharis rostellata		Strategic Species
Black snake root	Sanicula marilandica		Sensitive Species
Blackened sedge	Carex atrosquama		Sensitive Species
Blandow's feather moss	Helodium blandowii		Strategic Species
Bluntleaved orchid	Platanthera obtusata		Sensitive Species
Bog clubmoss	Lycopodiella inundata		Sensitive Species
Boreal bog sedge	Carex magellanica ssp. irrigua		Sensitive Species
Bristly sedge	Carex comosa		Sensitive Species
Brook lichen	Dermatocarpon meiophyllizum		Strategic Species
Bulb bearing water hemlock	Cicuta bulbifera		Sensitive Species
Canadian single spike sedge	Carex scirpoidea var. scirpoidea		Sensitive Species
Canadian St. John's-wort	Hypericum majus		Strategic Species
Cardot's pohlia moss	Pohlia cardotii		Strategic Species
Common twinpod	Physaria didymocarpa		Sensitive Species
Cotton's milk vetch	Astragalus australis var. olympicus	Species of Concern	
Cord root sedge	Carex chordorrhiza		Sensitive Species

Table A-1: List of S	pecies Potentially	y Found in the Study	y Area	(continued).
----------------------	--------------------	----------------------	--------	--------------

Common Name	Species Name	ESA Status	Region 6 Forest Service Status
Plants (continued)			
Coyote tobacco	Nicotiana attenuate		Sensitive Species
Creeping snowberry	Gaultheria hispidula		Sensitive Species
Crenulate moonwort	Botrychium crenulatum	Species of Concern	Sensitive Species
Crested shield fern	Dryopteris cristata		Sensitive Species
Demangeon's phylliscum lichen	Phylliscum demangeonii		Strategic Species
Dermatocarpon meiophyllizum lichen	Dermatocarpon meiophyllizum		Sensitive Species
Diverse leaved cinquefoil	Potentilla diversifolia var. perdissecta		Sensitive Species
Dodecatheon austrofrigidum	frigid shootingstar	Species of Concern	
Erect blackened sedge	Carex heteroneura		Sensitive Species
False mountain willow	Salix pseudomonticola		Sensitive Species
Felt lichen	Peltigera lepidophora		Strategic Species
Five leaved cinquefoil	Potentilla rubricaulis		Sensitive Species, Strategic Species
Flat-leaved bladderwort	Utricularia intermedia		Sensitive Species
Footsteps of spring; bear's-foot	Comisulo evetencidos		· ·
sanicle	Sanicula arctopoides	Species of Concern	
Glaucous gentian	Gentiana glauca		Sensitive Species
Glaucous willow	Salix glauca		Sensitive Species
Golden draba	Draba aurea		Sensitive Species
Green keeled cotton grass	Eriophorum viridicarinatum		Sensitive Species
Hair like sedge	Carex capillaries		Sensitive Species
Hoary willow	Salix candida		Sensitive Species
Howellia	Howellia aquatilis		Sensitive Species
Idaho gooseberry	Ribes oxyacanthoides ssp. Irriguum		Sensitive Species
Intermediate sedge	Carex media		Sensitive Species
Kalm's lobelia	Lobelia kalmii		Strategic Species
Kidney leaved violet	Viola renifolia		Sensitive Species
Kidney lichen	Nephroma occultum		Strategic Species
Kotzebue's grass of Parnassus	Parnassia kotzebuei		Sensitive Species
Lance leaved draba	Draba cana		Sensitive Species
Least bladdery milk vetch	Astragalus microcystis		Sensitive Species
Least powderhorn	Cladonia norvegica		Strategic Species
Lesser bladderwort	Utricularia minor		Strategic Species
Long bract frog orchid	Coeloglossum viride		Sensitive Species
Long sepal globe mallow	Iliamna longisepala		Sensitive Species
Long-bract frog orchid	Coeloglossum viride		Sensitive Species
Lowland toothcup	Rotala ramosior		Sensitive Species
Luminous moss	Schistotega pennata		Strategic Species
MacCall's willow	Salix maccalliana		Sensitive Species

Table A-1: List of S	pecies Potential	y Found in the Study	Area	(continued).	
----------------------	------------------	----------------------	------	--------------	--

Common Name	Species Name	ESA Status	Region 6 Forest Service Status
Plants (continued)	· · · · · ·		· ·
Many headed sedge	Carex sychnocephala		Sensitive Species
Marsh muhly	Muhlenbergia glomerata		Sensitive Species
Meadow pussy-toes	Antennaria corymbosa		Sensitive Species
Mexican muhly	Muhlenbergia mexicana var. mexicana		Sensitive Species
Nagoon berry	Rubus acaulis		Sensitive Species
Narrow leaved sedge	Carex stenophylla		Sensitive Species
Narrowleaf skull cap	Scutellaria angustifolia ssp. micrantha		Sensitive Species, Strategic Species
Navel lichen	Umbilicaria vellea		Strategic Species
Nodding saxifrage	Saxifraga cernua		Sensitive Species
Northern golden carpet	Chrysosplenium tetrandrum		Sensitive Species
Nuttall's pussy toes	Antennaria parvifolia		Sensitive Species
Pacific felt lichen	Peltigera pacifica		Sensitive Species
Pale alpine forget me not	Eritrichium nanum var. elongatum		Sensitive Species
Pasque flower	Anemone nuttalliana		Sensitive Species
Poor sedge	Carex magellanica ssp. irrigua		Sensitive Species
Porcupine sedge	Carex hystericina		Sensitive Species
Porter's butterweed	Packera porter		Sensitive Species
Prairie cordgrass	Spartina pectinata		Sensitive Species
Pringle's rim lichen	Lecanora pringlei		Strategic Species
Pulsifer's monkey flower	Mimulus pulsiferae		Sensitive Species
Purple meadowrue	Thalictrum dasycarpum		Sensitive Species
Purple spike rush	Eleocharis atropurpurea		Sensitive Species
Purple water avens	Geum rivale		Sensitive Species
Quill sedge	Carex tenera		Sensitive Species
Rock willow	Salix vestita var. erecta		Sensitive Species
Russet sedge	Carex saxitalis var. major		Sensitive Species
Salish fleabane	Erigeron salishii		Sensitive Species
Sandberg desert parsley	Lomatium sandbergii		Sensitive Species
Scandinavian sedge	Carex media		Sensitive Species
Sierra cliff brake	Pellaea brachyptera		Sensitive Species
Skinny moonwort	Botrychium lineare		Sensitive Species
Skunk polemonium	Polemonium viscosum		Sensitive Species
Slender crazyweed	Oxytropis campestris var. gracilis		Sensitive Species
Slender gentian	Gentianella tenella ssp tenella		Sensitive Species
Small northern bog orchid	Platanthera obtusata		Sensitive Species
Smoky Mountain sedge	Carex proposita		Sensitive Species
Snow cinquefoil	Potentilla nivea		Sensitive Species
Sparse leaved sedge	Carex tenuiflora		Sensitive Species

Common Name	Species Name	ESA Status	Region 6 Forest Service Status
Plants (continued)			
Spiranthes diluvialis	Ute ladies'-tresses	Listed	
Splashzone moss	Scouleria marginata		Sensitive Species
Stalked leaved monkey flower	Mimulus patulus		Sensitive Species
Stalked moonwort	Botrychium pedunculosum		Sensitive Species
Stellar's rockbrake	Cryptogramma stelleri		Sensitive Species
Strict blue-eyed grass	Sisyrinchium montanum		Sensitive Species
Subalpine aster	Eurybia merita		Sensitive Species
Suksdorf's monkey flower	Mimulus suksdorfii		Sensitive Species
Tall agoseris	Agoseris elata		Sensitive Species
Tall bitter fleabane	Trimorpha elata		Sensitive Species
Tall bugbane	Cimicifuga elata	Species of Concern	•
Teacher's sedge	Carex praceptorum		Strategic Species
Tetraphis moss	Tetraphis geniculata		Strategic Species
Toothed wood fern	Dryopteris carthusiana		Strategic Species
Tree like club moss	Lycopodium dendroideum		Sensitive Species
Triangular lobed moonwort	Botrychium ascendens		Sensitive Species
Two spiked moonwort	Botrychium paradoxum		Sensitive Species
Upswept moonwort	Botrychium ascendens		Sensitive Species
Urn lichen	Tholurna dissimilis		Strategic Species
Ute ladies' tresses	Spiranthes diluvialis		Sensitive Species
Valley sedge	Carex vallicola		Sensitive Species
Velvet leaved blueberry	Vaccinium myrtilloides		Sensitive Species
Water avens	Geum rivale		Sensitive Species
Western fine leaf pondweed	Potamogeton filiformis var. occidentalis		Sensitive Species, Strategic Species
Western ladies' tresses	Spiranthes porrifolia		Sensitive Species
Western moonwort	Botrychium hesperium		Sensitive Species
Whitebark pine	Pinus albicaulis		Sensitive Species
Yellow bog sedge	Carex gynocrates		Sensitive Species
Yellow lady's slipper	Cypripedium parviflorum		Sensitive Species
Yellow mountain avens	Dryas drummondii var drummondii		Sensitive Species
Yellow sedge	Carex flava		Sensitive Species
Fungi			
n/a	Clavariadelphus sachalinensis		Sensitive Species
n/a	Cudonia monticola		Sensitive Species
n/a	Gomphus bonarii		Sensitive Species
n/a	Gomphus kaufmanii		Sensitive Species
n/a	Leucogaster citrinus		Sensitive Species

Table A-1: List of Species Potentially Found in the Study Area (continued).

Table A-1: List of Sp	ecies Potentially	y Found in the Study	Area	(continued)	

Common Name	Species Name	ESA Status	Region 6 Forest Service Status
Fungi			- <u>-</u>
n/a	Pseudorhizina californica		Sensitive Species
n/a	Ramaria aurantiisiccescens		Sensitive Species
n/a	Sarcodon fuscoindicus		Sensitive Species
Bivalves			
California floater	Anodonta californiensis	Species of Concern	

Notes: (1) Management Indicator Species, Sensitive Species, Strategic Species, and Species of Interest as identified in Forest Plans for Olympic, Okanogan and Colville National Forests; (2) ESA = Endangered Species Act, n/a = not applicable **APPENDIX B**

REGULATORY COMPLIANCE COMMUNICATIONS

This Page Intentionally Left Blank

TABLE OF CONTENTS

B.1	U.S. DEPT OF AGRICULTURE, FOREST SERVICE, CORRESPONDENCE WITH THE CONFEDERATED TRIBES OF THE	
	COLVILLE RESERVATION	B-1
B.2	U.S. DEPT OF AGRICULTURE, FOREST SERVICE, CORRESPONDENCE WITH THE YAKAMA NATION	B-6
B.3	U.S. DEPT OF AGRICULTURE, FOREST SERVICE, CORRESPONDENCE WITH THE HOH TRIBE	B-11
B.4	U.S. DEPT OF AGRICULTURE, FOREST SERVICE, CORRESPONDENCE WITH THE QUILEUTE TRIBE	B-13
B.5	U.S. DEPT OF AGRICULTURE, FOREST SERVICE, CORRESPONDENCE WITH THE QUINAULT INDIAN NATION	B-15
B.6	NAVY CORRESPONDENCE WITH STATE HISTORIC PRESERVATION OFFICER, DEPARTMENT OF ARCHAEOLOGY AND	
	HISTORIC PRESERVATION	B-17
B.7	STATE OF WASHINGTON, DEPARTMENT OF ARCHAEOLOGY AND HISTORIC PRESERVATION, STATE HISTORIC	
	PRESERVATION OFFICER CORRESPONDENCE WITH NAVY	B-29
B.8	NAVY CORRESPONDENCE WITH THE CONFEDERATED TRIBES OF THE COLVILLE RESERVATION	B-30
В.9	NAVY CORRESPONDENCE WITH THE HOH INDIAN TRIBE	B-32
B.1	0 NAVY CORRESPONDENCE WITH THE MAKAH INDIAN TRIBE OF THE MAKAH RESERVATION	8-34
B.1	1 NAVY CORRESPONDENCE WITH THE QUILEUTE TRIBE OF THE QUILEUTE RESERVATION	B-36
B.1	2 NAVY CORRESPONDENCE WITH THE QUINAULT INDIAN NATION	B-38
B.1	3 NAVY CORRESPONDENCE WITH U.S. FISH AND WILDLIFE SERVICE	B-40

This Page Intentionally Left Blank

APPENDIX B REGULATORY COMPLIANCE COMMUNICATIONS

B.1 U.S. DEPT OF AGRICULTURE, FOREST SERVICE, CORRESPONDENCE WITH THE CONFEDERATED TRIBES OF THE COLVILLE RESERVATION

SD	A United States Department of Agriculture	Forest Service	Okanogan -Wenatchee National Forest Tonasket Ranger District	1 West Winesap Tonasket, WA 98855 (509) 486-2186	_
				le: 1950/2710 te: April 28, 2014	
	Michael Finley Business Council Confederated Trit P.O. Box 150 Nespelem, WA 99	oes of the Colv	ille Reservation		
	Dear Chairperson	Finley,			
	environmental ana Communications s authorizing the De	alysis for three Site, annual rer partment of th ogan and Roose	the Okanogan-Wenatchee Natior projects: replacement of the pow newal of the District's special fore e Navy to operate up to three, ten evelt Military Operation Areas. T	er line to the Tunk Mountain est products program; and aporary mobile emitters	
	East, W.M. The sp emitters are propose The likely location • Mt. Hull bl • Bannon blo	pecial forest pr sed to be parke is for the tempo ock; Township ock; Township	ink Mountain is in Section 8, Tow oducts program is District-wide. d alongside open roads on the eas orary mobile emitters are: 39 North, Range 28 East, in Sect 36 North, Range 29 East, in Secti winship 35 North, Range 31 East,	The temporary mobile t side of the Tonasket District. tions 17 and 21 on 21	
	Proposed Actions	:			
	installed by hand, w no longer safe to cl surface or with min the maintenance tra cable will be ancho capstan winches. A site. Old power pol	vithout a road, imb. The Oka imal burial, wl ill, 1730 feet, o red to solid roc Ill old power li les will be cut o	placement: The original power l over 50 years ago and needs to b nogan County Public Utility Distr here possible, a power line cable. In the upper section of the 2750 fc k. Cable will be pulled using rop ne, metal parts, and glass insulate off at ground level and used to div be reclaimed, re-contoured to the	e replaced since the poles are rict proposes to install on the The cable may be installed in bot line. In rocky areas the retrailers and portable rs will be removed from the ret any run off on the cable	
	covers the entire To Pasayten Wildernes Botanical Areas (DI Tiffany Springs Bot Strategy, PACFISH Conservation Areas	nasket Ranger s and the Distr BA): Roger's I anical Area. A and special for is also prohibi	n Description: The 2014 special District. Gathering of forest pro- ict's four Research Natural Areas ake RNA, Maple Mountain RNA as per current management directi- rest products' policy, gathering w ted. No changes are proposed for ogram annually, to ensure no chan	ducts is prohibited in the (RNA) and Designated , Chewuch RNA, and on in the Inland Native Fish ithin Riparian Habitat the 2014 program. The	
3		Cari	ng for the Land and Serving People	Printed on Recycled Paper	0

affect issuance of permits for special forest products such as firewood. Special forest products includes firewood, boughs, Christmas trees, cones, floral cuttings/greens, huckleberries, mushrooms, post and poles, transplants, and miscellaneous other products that people gather annually. On the Tonasket Ranger District, demand for special forest products is limited primarily to requests for firewood, post and poles, and Christmas trees with infrequent requests for other products. Mushroom permits are usually not requested, unless a large wildland fire has occurred recently.

Usually the collection of special forest products has little or no impact on Forest resources, though the unauthorized activities of illegal firewood cutters remain some of the most serious threats to the Forest environment, including illegal removal of large-diameter snags and illegal road construction. After completion of this environmental analysis process, the Tonasket Ranger District will annually review extraordinary circumstances for any changes which may have occurred and prepare Letters to the File including consultation with other agencies for Threatened and Endangered Species and Heritage Resources.

Mobile Emitters beneath the Okanogan and Roosevelt Military Operation Areas (MOAs):

The purpose of the proposed action is to sustain and enhance the level and type of training; to provide the ability to accommodate growth in future training requirements; to maximize the ability of local aerial military units to achieve their training requirements locally instead of traveling to Idaho, Nevada, or California; and to reduce fossil fuel consumption from transit to and from training sites outside the state of Washington. The mobile emitters, mounted on 1-ton trucks, will emit electromagnetic energy that simulates systems operated by enemy combatants. The emitters would be frequently relocated, challenging the crews in determining the emitter's location. The mobile emitters would be driven to locations within the Tonasket Ranger District each day of training, parked in existing road turnouts or dispersed use areas, and removed from the Forest each night. Flight events would be up to 6 events per day for a 5-day work week. Actual training events last on average 75 - 120 minutes per event. The three vehicles used throughout the Okanogan and Roosevelt MOAs would rarely be used simultaneously. These mobile emitters would be housed and stored at Naval Air Station Whidbey Island.

Planning-

Interdisciplinary studies will be conducted as part of the analysis process for each of these projects. In accordance with the National Historic Preservation Act as amended (NHPA) and its implementing regulation (36 CFR 800), a cultural resource literature review and/or inventory will be conducted in accordance with our 1997 programmatic agreement regarding cultural resource management on National Forests in Washington State for the replacement of the power line at Tunk Mountain, renewal of the special forest products program, and the operation of mobile emitters beneath the Okanogan and Roosevelt MOAs. Included in those studies, a Section 106 report will be prepared for each project. If our research indicates the potential for traditional cultural properties on this project, your Tribal Historic Preservation Officer (THPO) will be contacted.

Comments or Concerns about the Projects:

I recognize that the Confederated Colville Tribes may have special interests or knowledge of traditional cultural uses or properties, or other cultural resources within the properties. If you have any information or concerns regarding cultural properties that could be affected by these projects, please contact Powys Gadd, Forest Archeologist at (509) 664-9394.

If you have any questions or need more information about the projects, please contact Phil Christy at (509) 486-5137 or me at (509) 486-5110. If you would like to meet with me or with other Forest Service project personnel, please contact me at the number above. I would appreciate any comments, concerns, and suggestions 30 days from receipt of this letter.

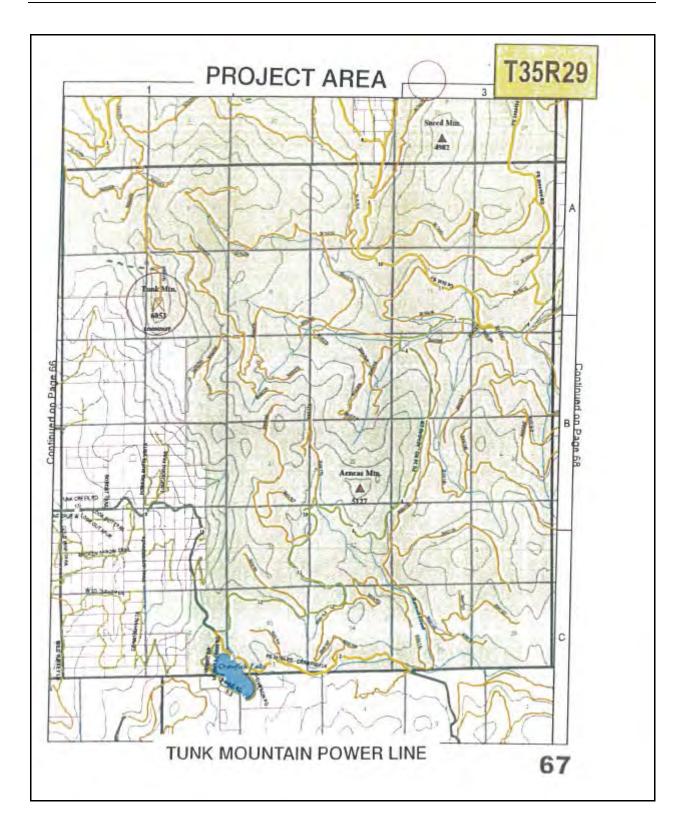
Thank you for your interest in management of the Okanogan-Wenatchee National Forest.

Sincerely,

DALE OLSON Tonasket Ranger

enc: Tunk Mountain maps (2)

cc: Joseph Somday, Natural Resource Committee Chair Guy Moura, THPO Stevey Seymour, Cultural Committee Chair Chasity Watt, IRMP Coordinator Brian Gunn, Drinker, Biddle & Reath, LLP Powys Gadd, Heritage Program Manager, Okanogan-Wenatchee N.F.





B.2 U.S. DEPT OF AGRICULTURE, FOREST SERVICE, CORRESPONDENCE WITH THE YAKAMA NATION

SD.	A United States Department of Agriculture	Forest Service	Okanogan -Wenatchee National Forest Tonasket Ranger District		x West Winesap Tonasket, WA 98855 (509) 486-2186
					1950/2710 April 28, 2014
	Harry Smiskin, C Yakama Nation P.O. Box 151 Toppenish, WA 9				
	Dear Chairman Si	miskin			
	environmental and Communications authorizing the De	alysis for three Site; annual rer epartment of th ogan and Roose	the Okanogan-Wenatchee Natio projects: replacement of the pov newal of the District's special for e Navy to operate up to three, ter evelt Military Operation Areas.	ver rest	line to the Tunk Mountain products program; and prary mobile emitters
	East, W.M. The s emitters are propo The likely location • Mt. Hull bl • Bannon blo	pecial forest pro- sed to be parke is for the tempo ock; Township ock; Township	nk Mountain is in Section 8, To oducts program is District-wide. d alongside open roads on the ea orary mobile emitters are: 39 North, Range 28 East, in Sec 36 North, Range 29 East, in Sec wnship 35 North, Range 31 East,	Th st s	e temporary mobile ide of the Tonasket District ns 17 and 21 21
	Proposed Actions	:			
	installed by hand, v no longer safe to cl surface or with min the maintenance tra cable will be ancho capstan winches. A site. Old power po	without a road, imb. The Okau imal burial, wh iil, 1730 feet, o red to solid roc All old power li- les will be cut of	placement: The original power over 50 years ago and needs to b nogan County Public Utility Dist nere possible, a power line cable in the upper section of the 2750 f k. Cable will be pulled using ro ne, metal parts, and glass insulat off at ground level and used to di be reclaimed, re-contoured to the	trict The oot pe t ors	eplaced since the poles are proposes to install on the he cable may be installed in line. In rocky areas the railers and portable will be removed from the t any run off on the cable
	covers the entire To Pasayten Wildernes Botanical Areas (Di and Tiffany Springs Fish Strategy, PACI Conservation Areas	masket Ranger s and the Distri BA): Roger's L Botanical Are FISH and speci is also prohibi	n Description: The 2014 special District. Gathering of forest pro- ict's four Research Natural Area ake RNA, Maple Mountain RNA a. As per current management d al forest products' policy, gather ted. No changes are proposed fo gram annually, to ensure no char	duc s (R A, C irec ing or th	ts is prohibited in the NA) and Designated Chewuch Mountain RNA, tion in the Inland Native within Riparian Habitat e 2014 program. The
		Cari	ng for the Land and Serving People		Printed on Recycled Paper

affect issuance of permits for special forest products such as firewood. Special forest products includes firewood, boughs, Christmas trees, cones, floral cuttings/greens, huckleberries, mushrooms, post and poles, transplants, and miscellaneous other products that people gather annually. On the Tonasket Ranger District, demand for special forest products is limited primarily to requests for firewood, post and poles, and Christmas trees with infrequent requests for other products. Mushroom permits are usually not requested, unless a large wildland fire has occurred recently.

Usually the collection of special forest products has little or no impact on Forest resources, though the unauthorized activities of illegal firewood cutters remain some of the most serious threats to the Forest environment, including illegal removal of large-diameter snags and illegal road construction. After completion of this environmental analysis process, the Tonasket Ranger District will annually review extraordinary circumstances for any changes which may have occurred and prepare Letters to the File including consultation with other agencies for Threatened and Endangered Species and Heritage Resources.

Mobile Emitters beneath the Okanogan and Roosevelt Military Operation Areas (MOAs):

The purpose of the proposed action is to sustain and enhance the level and type of training; to provide the ability to accommodate growth in future training requirements; to maximize the ability of local aerial military units to achieve their training requirements locally instead of traveling to Idaho, Nevada, or California; and to reduce fossil fuel consumption from transit to and from training sites outside the state of Washington. The mobile emitters, mounted on 1-ton trucks, will emit electromagnetic energy that simulates systems operated by enemy combatants. The emitters would be frequently relocated, challenging the crews in determining the emitter's location. The mobile emitters would be driven to locations within the Tonasket Ranger District each day of training, parked in existing road turnouts or dispersed use areas, and removed from the Forest each night. Flight events would be up to 6 events per day for a 5-day work week. Actual training events last on average 75 - 120 minutes per event. The three vehicles used throughout the Okanogan and Roosevelt MOAs would rarely be used simultaneously. These mobile emitters would be housed and stored at Naval Air Station Whidbey Island.

Planning:

Interdisciplinary studies will be conducted as part of the analysis process for each of these projects. In accordance with the National Historic Preservation Act as amended (NHPA) and its implementing regulation (36 CFR 800), a cultural resource literature review and/or inventory will be conducted in accordance with our 1997 programmatic agreement regarding cultural resource management on National Forests in Washington State for the replacement of the power line at Tunk Mountain, renewal of the special forest products program, and the operation of mobile emitters beneath the Okanogan and Roosevelt MOAs. Included in those studies, a Section 106 report will be prepared for each project. If our research indicates the potential for traditional cultural properties on this project, your Tribal Historic Preservation Officer (THPO) will be contacted.

Comments or Concerns about the Projects:

I recognize that the Yakama Nation may have special interests or knowledge of traditional cultural uses or properties, or other cultural resources within the properties. If you have any information or concerns regarding cultural properties that could be affected by these projects, please contact Powys Gadd, Forest Archeologist at (509) 664-9394.

If you have any questions or need more information about the project, please contact Phil Christy at (509) 486-5137 or me at (509) 486-5110. If you would like to meet with me or with other Forest Service project personnel, please contact me at the number above. I would appreciate any comments, concerns, and suggestions 30 days from receipt of this letter.

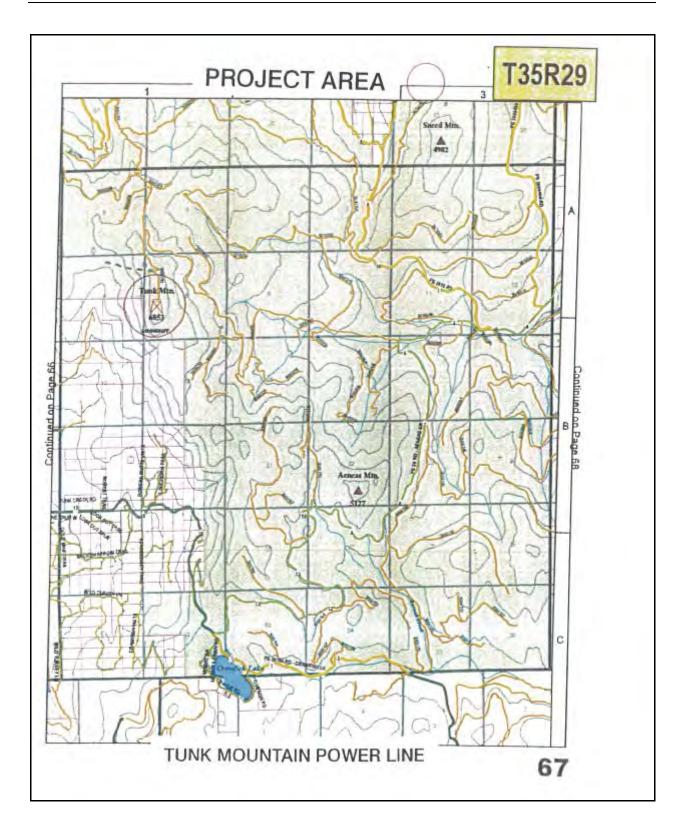
Thank you for your interest in management of the Okanogan-Wenatchee National Forest.


Sincerely,

DALE OLSON Tonasket Ranger

enc: Tunk Mountain maps (2)

cc: Ruth Jim, Cultural Committee Chair, Kate Valdez, THPO, Johnson Meninick, Cultural Program Chair, Lee Carlson, Tribal, Philip Rigdon, Dept. of Natural Resources, Elizabeth Sanchey, Environmental Program Manager Powys Gadd, Heritage Program Manager, Okanogan-Wenatchee N.F.





B.3 U.S. DEPT OF AGRICULTURE, FOREST SERVICE, CORRESPONDENCE WITH THE HOH TRIBE

United States Department of Agriculture	Forest Service	Olympic National Forest	4	acific Ranger District 37 Tillicum Lane Jorks, WA 98331
			File Code: 1 Date: 1	560/1950 May 19, 2014
Maria Lopez, Ch Hoh Tribe PO Box 2196 Forks, WA 9833				
Dear Chairwoma	n López;			
		lational Forest, Pacific R A) prepared by the Navy		is preparing to adopt an ctronic Warfare (EW)
PROPOSED AC	TION			
Olympic Military Electronic Warfa USFS lands (exis	Operations A re Training Sy sting roads) to	area (MOA) at Octopus l ystem (MEWTS) mobile	Mountain and (emitters in the Olympic MOA	Olympic Peninsula on as and Warning Area. The
PURPOSE AND	NEED			
currently being co (NWTRC), to pro- maximize the abi- following identified Northwest EW R and Fleet Squadro training for all us subsurface units; certifications and of training with lo	onducted by N ovide the abili lity of local us ies the EW tra ange: (1) EA- on Personnel to er requirement (3) live training sustainment local unit quality and (7) reduction	Navy assets using the Nor ty to accommodate grow nits to achieve their train ining and needs that will 18G and EA-6B Fleet Re- training requirements; (2 the of the NWTRC, prima- ng, augmented by virtual level training; (5) maxim ity of life; (6) reduction i ition in the use of fossil fu	thwest Training th in future training requirement be met by esta- eplacement Sq) support of ba- arily the locally training; (4) s ization and bal n costs of training	ining requirements, and to ats on local ranges. The ablishment of the Pacific uadron (FRS) personnel sic and intermediate EW v assigned air, surface, and
you to formally c identify any conc	consult on this erns regarding	project to ensure that the	Tribe is affor sed actions. If	share, I would like to invite ded an opportunity to you would like to initiate
		th respect to these areas ensuring that there are r		

June 20, 2014. If you need more time, please notify us as soon as possible. If you have no comments at this time but would like to remain involved, please let us know.

For additional information concerning this decision contact Greg Wahl, Environmental Coordinator, at the Olympic National Forest Supervisor's Office, 1835 Black Lake Blvd. SW, Suite A, Olympia, WA 98512, by phone 360-956-2375, or by email at gtwahl@fs.fed.us.

Sincerely,

/s/ Dean R. Millett DEAN R. MILLETT District Ranger

cc: Steve Allison Hoh NR Director

B.4 U.S. DEPT OF AGRICULTURE, FOREST SERVICE, CORRESPONDENCE WITH THE QUILEUTE TRIBE

United States Department o Agriculture		Olympic National Forest	Pacific Ranger District 437 Tillicum Lane Forks, WA 98331
			File Code: 1560/1950 Date: May 19, 2014
Charles Woo Quileute Trib PO Box 279 La Push, WA			
Dear Chairma	an Woodruff;		
	al Assessment (E.		Ranger District, is preparing to adopt an called the Electronic Warfare (EW)
PROPOSED	ACTION		
Olympic Mili Electronic W USFS lands (enclosed map	itary Operations A arfare Training S existing roads) to shows the project	Area (MOA) at Octopus ystem (MEWTS) mobile facilitate training in the	tion equipment on an existing tower in the Mountain and Operation of Mobile e emitters in the Olympic Peninsula on Olympic MOAs and Warning Area. The n the Pacific Ranger District.
PURPOSE A			
currently bein (NWTRC), to maximize the following ide Northwest EV and Fleet Squ training for al subsurface un certifications of training wi training local training sites	ng conducted by N o provide the abili ability of local un ntifies the EW tra W Range: (1) EA- tadron Personnel Il user requirement its; (3) live traini and sustainment ith local unit quality; and (7) reduct outside the state of	Navy assets using the No ity to accommodate grow nits to achieve their train aining and needs that wil- 18G and EA-6B Fleet R training requirements; (2 ats of the NWTRC, prim ing, augmented by virtua level training; (5) maxim ity of life; (6) reduction ion in the use of fossil fu of Washington.	nhance the level and type of EW training orthwest Training Range Complex with in future training requirements, and to ning requirements on local ranges. The I be met by establishment of the Pacific eplacement Squadron (FRS) personnel 2) support of basic and intermediate EW arily the locally assigned air, surface, and I training; (4) support of unit EW nization and balance of local unit quality in costs of training by conducting more bel consumption from transit to and from
you to formal identify any o	ly consult on this concerns regardin	project to ensure that the	onship that we share, I would like to invite the Tribe is afforded an opportunity to osed actions. If you would like to initiate 22.
that input wo	uld be valuable in	ensuring that there are	that might be affected by the proposal, no adverse effects. Please respond by as soon as possible. If you have no

comments at this time but would like to remain involved, please let us know.

For additional information concerning this decision contact Greg Wahl, Environmental Coordinator, at the Olympic National Forest Supervisor's Office, 1835 Black Lake Blvd. SW, Suite A, Olympia, WA 98512, by phone 360-956-2375, or by email at <u>gtwahl@fs.fed.us</u>

Sincerely,

/s/ Dean R. Millett DEAN R. MILLETT District Ranger

cc: Mel Moon Quileute NR Director Mark Ufkef Quileute Executive Director Cultural Resource Specialist Gregory T Wahl

B.5 U.S. DEPT OF AGRICULTURE, FOREST SERVICE, CORRESPONDENCE WITH THE QUINAULT INDIAN NATION

United States Department of Agriculture	Forest Service	Olympic National Forest		Pacific Ranger District 437 Tillicum Lane Forks, WA 98331
				1560/1950 May 19, 2014
Fawn Sharp, Pres Quinault Indian N PO Box 189 Taholah, WA 985	lation			
Dear President Sh	narp;			
		lational Forest, Pacific R A) prepared by the Navy		t, is preparing to adopt an ectronic Warfare (EW)
PROPOSED ACT	TION			
Electronic Warfar USFS lands (exist enclosed map sho	ting roads) to ws the project		emitters in th Olympic MO	e Olympic Peninsula on As and Warning Area. The
PURPOSE AND	NEED			
currently being co (NWTRC), to pro maximize the abil following identifi Northwest EW Ra and Fleet Squadro training for all us subsurface units; certifications and of training with lo training locally; a training sites outs	onducted by N wide the abili lity of local us es the EW tra ange: (1) EA- on Personnel (3) live traini sustainment l ocal unit quali nd (7) reducti ide the state of	Navy assets using the No ty to accommodate grow nits to achieve their train ining and needs that will 18G and EA-6B Fleet R training requirements; (2 ths of the NWTRC, prim- ng, augmented by virtual level training; (5) maxim ity of life; (6) reduction i ion in the use of fossil fu- of Washington.	thwest Train th in future tr ing requirement be met by es eplacement Sc) support of b arily the local training; (4) ization and b n costs of trai el consumptio	aining requirements, and to ents on local ranges. The tablishment of the Pacific quadron (FRS) personnel asic and intermediate EW ly assigned air, surface, and support of unit EW alance of local unit quality ning by conducting more on from transit to and from
you to formally conditioned to formally conditioned to formal sectors and the sector of the sectors and the se	onsult on this erns regarding	project to ensure that the	e Tribe is affo sed actions. I	share, I would like to invite rded an opportunity to f you would like to initiate
that input would I	oe valuable in		o adverse eff	affected by the proposal, ects. Please respond by ssible. If you have no

comments at this time but would like to remain involved, please let us know.

For additional information concerning this decision contact Greg Wahl, Environmental Coordinator, at the Olympic National Forest Supervisor's Office, 1835 Black Lake Blvd. SW, Suite A, Olympia, WA 98512, by phone 360-956-2375, or by email at gtwahl@fs.fed.us.

Sincerely,

/s/ Dean R. Millett DEAN R. MILLETT District Ranger

cc: Dave Bingaman, QIN NR Director, Justine James Jr., QIN Cultural Resource Specialist, Gregory T Wahl

Enclosure

B.6 NAVY CORRESPONDENCE WITH STATE HISTORIC PRESERVATION OFFICER, DEPARTMENT OF ARCHAEOLOGY AND HISTORIC PRESERVATION

250 MAKALAPA DRIVE PEARL HARBOR, HAWAII 96890-31:	21
A CONTRACTOR OF THE OWNER OWNER OF THE OWNER OWNE	IN REPLY REPER TO: 5090
	Ser N01CE1/0407 April 23, 2014
Allyson Brooks, PhD State Historic Preservation Officer Department of Archaeology & Historic Pre P.O. Box 48343 Olympia, WA 98504-8343	servation
Dear Dr. Brooks:	
SUBJECT: NATIONAL HISTORIC PRESERVATION CONSULTATION FOR PACIFIC NORTH RANGE, WASHINGTON	The second se
The U.S. Navy requests your concurrent determination of eligibility, defining o Effects (APE) and finding of No Historic proposed actions for enhancing electroni proposed action will include the followi following locations (Enclosure 1):	f the Area of Potential Properties Affected by c warfare training. The
A. Naval Station Everett Annex in Pa fixed threat emitter atop a 40-fo paved area at the tower base to s combination of demolition, renova construction to Building 104 to s emitter and house vehicles with m increasing the paved area on the 104 to facilitate vehicle access;	bot tower, increasing the support equipment, some ation and/or new support the threat mobile emitters, and north side of Building
B. Octopus Mountain - installing com on an existing tower; and	mmunications transmitter
C. Olympic, Roosevelt and Okanogan M - using mobile emitters on U.S. M Washington State Department of Na logging roads.	Forest Service (USFS) and
A brief description of each locatio provided below.	n and activity is
Naval Station Everett Annex in Pacific B	leach
The Navy requests your concurrence	with its finding of No

SUBJECT: NATIONAL HISTORIC PRESERVATION ACT SECTION 106 CONSULTATION FOR PACIFIC NORTHWEST ELECTRONIC WARFARE RANGE, WASHINGTON

threat emitter simulator at Naval Station Everett Annex in Pacific Beach (PACBEACH). PACBEACH is located along the coast at the western edge of Washington's Olympic Peninsula (Enclosure 2) in Grays Harbor County, adjacent to the town of Pacific Beach.

The fixed threat emitter will sit on top of a 40-foot tower placed immediately to the southeast of Building 104 (Enclosures 3-71. Construction of this tower would require excavation to install footings for the tower, grading to prepare the area beneath the tower for paving and pouring of a concrete slab to support tower-mounted equipment. This project proposes some combination of demolition, renovation and/or new construction to Building 104 pending architectural and engineering analysis to support the simulator and to develop facilities to support and house up to three mobile threat emitters. To enable the mobile emitters to safely enter and exit Building 104, the north side of the building would require an expanded paved area to accommodate vehicle turning. The fence line on the north side would also be expanded (Enclosure 6). Grading and limited excavation would be required to prepare the area for paving and relocation of the fence line. Geotechnical analysis consisting of Standard Penetration Testing (performed by driving a 2-inch outer-diameter spit-spoon to a depth of 18 inches to collect approximately 10 or more samples) and a single, approximately 40-foot deep geotechnical boring would be conducted within the APE (Enclosure 6). The APE consists of Building 104 and adjoining areas that fall within its view shed.

Extant buildings on PACBEACH have been determined not eligible for inclusion in the National Register of Historic Places (NRHP) with State Historic Preservation Officer (SHPO) concurrence, either individually or collectively as a historic district (DAHP Log No. 100912-11-USN). The area where this project is proposed has been heavily disturbed over the years and has a low probability of containing archaeological material in situ.

However, if archaeological material is encountered during construction, work will immediately stop and the Naval Facility Engineering Command Northwest's archaeologist will be contacted. The archaeologist will assess the material for eligibility for inclusion in the NRMP with consultation with the SHPO and appropriate federally recognized Tribes. If the material is determined not eligible for inclusion in the NRMP, work will be

ż

SUBJECT: NATIONAL HISTORIC PRESERVATION ACT SECTION 106 CONSULTATION FOR PACIFIC NORTHWEST ELECTRONIC WARFARE RANGE, WASHINGTON

permitted to proceed. If it is determined eligible, consultation with the SHPO and appropriate Tribes will determine appropriate mitigation measures to be conducted prior to the restart of work.

Octopus Mountain

The Navy requests your concurrence with its determination that Octopus Mountain tower is not eligible for inclusion in the NRHP and with the finding of No Historic Properties Affected on the proposed placement of a communication transmitter on a this tower. The tower was constructed in 1999 and it is located on WDNR land in a remote area of Jefferson County (lat. 47°44'56.33" N, long. 124°10'41.91" W). The tower has not achieved exceptional importance as required by Criteria G for properties less than 50 years of age. Since there is not an established historic context for the post-Cold War years that can be used for evaluation, this tower is not eligible for inclusion in the NRHP. The APE consists of the existing tower. Proposed action will install a new communications transmitter on this tower. The Navy finds No Historic Properties Affected by the placement of this new transmitter.

Olympic, Roosevelt and Okanogan Military Operations Areas

The Navy requests your concurrence with its finding of No Historic Properties Affected on the proposed use of mobile emitters (Figure 1) on USFS and WDNR logging roads in the Olympic Peninsula beneath the Olympic Military Operations Area (Enclosure 2) and in north-central Washington State beneath the Okanogan and Rocsevelt Military Operations Areas (Enclosure 8). The APE consists of the existing logging roads.



Figure 1 - Conceptual Drawing of Mobile Emitter

3

SUBJECT: NATIONAL HISTORIC PRESERVATION ACT SECTION 106 CONSULTATION FOR PACIFIC NORTHWEST ELECTRONIC WARFARE RANGE, WASHINGTON

For the Olympic Military Operations Area, three mobile emitters would be driven to locations each day of training; rarely would all three mobile emitters be used simultaneously. Over the course of the year, the mobile emitters would be driven out to the sites approximately 260 times. Emitters would be energized for the actual training events, which last on average 75-120 minutes per event. The mobile emitters would be on station only for the duration needed to support the training events. After completion of the training events, the mobile emitters would return to PACBEACH.

For the Roosevelt and Okanogan Military Operations Areas, the same training configuration described above for the Olympic Military Operations Area would be used. Three mobile emitters would be driven to locations each day of training. The mobile emitters used here would be separate vehicles than the ones being used in the Olympic Military Operations Area. These mobile emitters would be stationed at Naval Air Station Whidbey Island, but could be forward deployed to various locations in eastern Washington as necessary to cover operational requirements. All mobile emitters would be deployed on established roads, requiring no new ground disturbing activities. The Navy finds No Historic Properties Affected by the deployment of these mobile emitters.

The Navy respectfully requests concurrence with its determination that Octopus Mountain Tower is not eligible for inclusion in the NRHP, its defining of the APE, and the finding of No Historic Properties Affected by the proposed undertaking. We look forward to receiving your comments within 30 days of receipt of this letter. If you have any questions or wish to discuss this in greater detail, please contact Mr. Ben Keasler at 360-315-1122 or ben.keasler@navy.mil.

Sincerel M.,

By direction

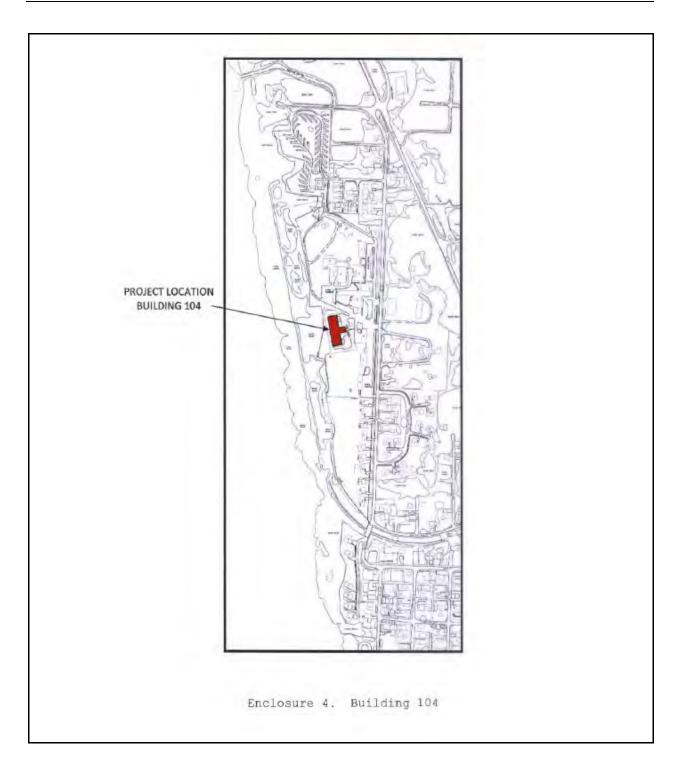
Enclosures: 1. Pacific Northwest Electronic Warfare Range Study Area


4


 Proposed Emitter Sites in the Olympic Military Operations Area Naval Station Everett Annex, Pacific Beach Building 104 Present Condition of Building 104 Proposed Changes to Building 104 Site Building 104 Preliminary Site Plan Proposed Mobile Emitter Sites in the Roosevelt and Okanog Military Operations Areas Copy to: COMNAVREGNW BANGOR, WA (N40/N45) CO Naval Station Everett, WA 		RANGE, WASHINGTON
 Naval Station Everett Annex, Pacific Beach Building 104 Present Condition of Building 104 Proposed Changes to Building 104 Site Building 104 Preliminary Site Plan Proposed Mobile Emitter Sites in the Roosevelt and Okanog Military Operations Areas Copy to: COMNAVREGNW BANGOR, WA (N40/N45) 		
 4. Building 104 5. Present Condition of Building 104 6. Proposed Changes to Building 104 Site 7. Building 104 Preliminary Site Plan 8. Proposed Mobile Emitter Sites in the Roosevelt and Okanog Military Operations Areas Copy to: COMNAVREGNW BANGOR, WA (N40/N45) 		
 6. Proposed Changes to Building 104 Site 7. Building 104 Preliminary Site Plan 8. Proposed Mobile Emitter Sites in the Roosevelt and Okanog Military Operations Areas Copy to: COMNAVREGNW BANGOR, WA (N40/N45) 		
 7. Building 104 Preliminary Site Plan 8. Proposed Mobile Emitter Sites in the Roosevelt and Okanog Military Operations Areas Copy to: COMNAVREGNW BANGOR, WA (N40/N45) 		
8. Proposed Mobile Emitter Sites in the Roosevelt and Okanog Military Operations Areas Copy to: COMNAVREGNW BANGOR, WA (N40/N45)		
Military Operations Areas Copy to: COMNAVREGNW BANGOR, WA (N40/N45)		
COMNAVREGNW BANGOR, WA (N40/N45)		
	COMNAVREG	
5		




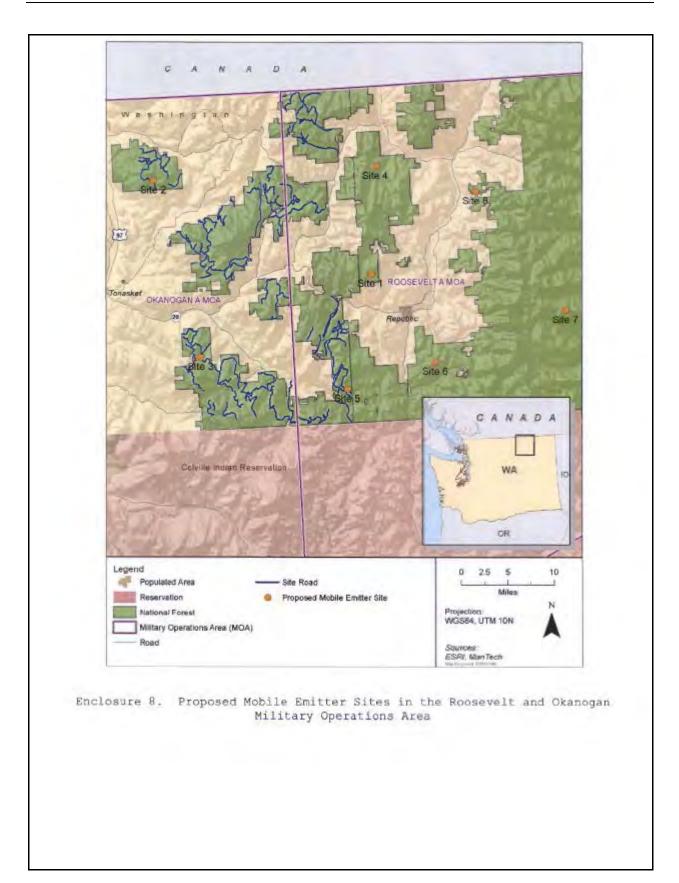








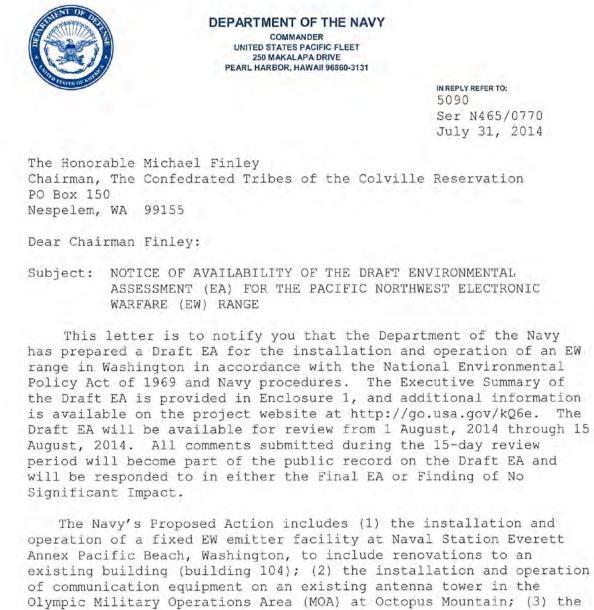




B.7 STATE OF WASHINGTON, DEPARTMENT OF ARCHAEOLOGY AND HISTORIC PRESERVATION, STATE HISTORIC PRESERVATION OFFICER CORRESPONDENCE WITH NAVY

DEPARTMENT OF ARCHAEOLOGY & Allyson Brooks Ph.D., Director State Historic Preservation Officer May 22, 2014 Capt. James Duke Commander US Navy Naval Station Everett 2000 West Marine View Drive Everett, WA 98207 In future correspondence please refer to: 051914-27-USN Log: Property: Improvements to Building 104 Emitter Tower No Historic Properties Affected Re: Dear Capt. Duke: Thank you for contacting the Washington State Department of Archaeology and Historic Preservation (DAHP). The above referenced project at the US Naval Station Everett Annex at Pacific Beach has been reviewed on behalf of the State Historic Preservation Officer under provisions of Section 106 of the National Historic Preservation Act of 1966 (as amended) and 36 CFR Part 800. My review is based upon documentation contained in your communication. We concur that no historic properties will be affected by the current project as proposed. It is my opinion that the installation of a new transmitter on a non-historic tower and the deployment of mobile emitters would not constitute an undertaking as defined in 36CFR800.16. If additional information on the project becomes available, or if any archaeological resources are uncovered during construction, please halt work in the area of discovery and contact the appropriate Native American Tribes and DAHP for further consultation. Thank you for the opportunity to review and comment. Should you have any questions, please contact me. Sincerely, **Russell Holter** Project Compliance Reviewer (360) 586-3533 russell.holter@dahp.wa.gov State of Washington • Department of Archaeology & Historic Preservation P.O. Box 48343 • Olympia, Washington 98504-8343 • (360) 586-3065 www.dahp.wa.gov

B.8 NAVY CORRESPONDENCE WITH THE CONFEDERATED TRIBES OF THE COLVILLE RESERVATION



of communication equipment on an existing antenna tower in the Olympic Military Operations Area (MOA) at Octopus Mountain; (3) the movement and operation of mobile EW emitter vehicles in the Olympic Peninsula on U.S. Forest Service (USFS) and Washington State Department of Natural Resources lands; and (4) the movement and operation of mobile EW emitter vehicles on USFS lands within Okanogan and Roosevelt MOAs in north-central Washington.

The purpose of the Proposed Action is to sustain and enhance the level and type of EW training currently being conducted by assets using the Northwest Training Range Complex, to provide the ability

to accommodate growth in future training requirements, and to maximize the ability of local units to achieve their training requirements on local ranges.

I also seek your input on our preliminary assessment that there would not be a significant affect to tribal rights, resources or Indian lands due to implementation of the Proposed Action. Pursuant to the Navy's policy for government-to-government consultation, please consider whether this proposed action will significantly affect your Tribe's rights or resources, and provide notification within fifteen (15) days of receipt of this letter if you disagree with this determination.

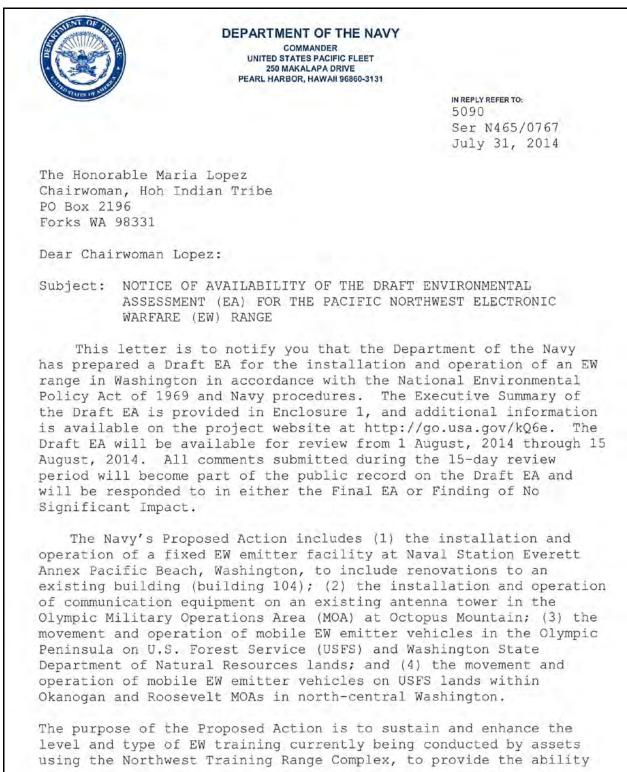
If you have further questions or require additional information regarding this proposed undertaking please contact Mr. Charles Escola, email: charles.escola@navy.mil, or (360)396-0069.

Sincerely,

L. M. FOSTER By direction

Enclosure: 1. Draft Environmental Assessment (EA) for the Electronic Warfare (EW) Range Executive Summary

B.9 NAVY CORRESPONDENCE WITH THE HOH INDIAN TRIBE



to accommodate growth in future training requirements, and to maximize the ability of local units to achieve their training requirements on local ranges.

I also seek your input on our preliminary assessment that there would not be a significant affect to tribal rights, resources or Indian lands due to implementation of the Proposed Action. Pursuant to the Navy's policy for government-to-government consultation, please consider whether this proposed action will significantly affect your Tribe's rights or resources, and provide notification within fifteen (15) days of receipt of this letter if you disagree with this determination.

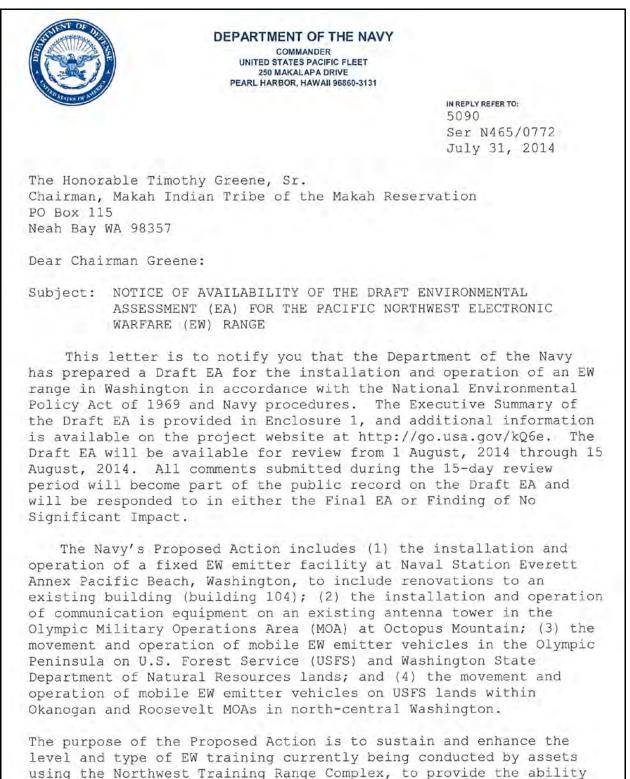
If you have further questions or require additional information regarding this proposed undertaking please contact Mr. Charles Escola, email: charles.escola@navy.mil, or (360)396-0069.

Sincerely,

L. M. FOSTER By direction

Enclosure: 1. Draft Environmental Assessment (EA) for the Electronic Warfare (EW) Range Executive Summary

B.10 NAVY CORRESPONDENCE WITH THE MAKAH INDIAN TRIBE OF THE MAKAH RESERVATION



to accommodate growth in future training requirements, and to maximize the ability of local units to achieve their training requirements on local ranges.

I also seek your input on our preliminary assessment that there would not be a significant affect to tribal rights, resources or Indian lands due to implementation of the Proposed Action. Pursuant to the Navy's policy for government-to-government consultation, please consider whether this proposed action will significantly affect your Tribe's rights or resources, and provide notification within fifteen (15) days of receipt of this letter if you disagree with this determination.

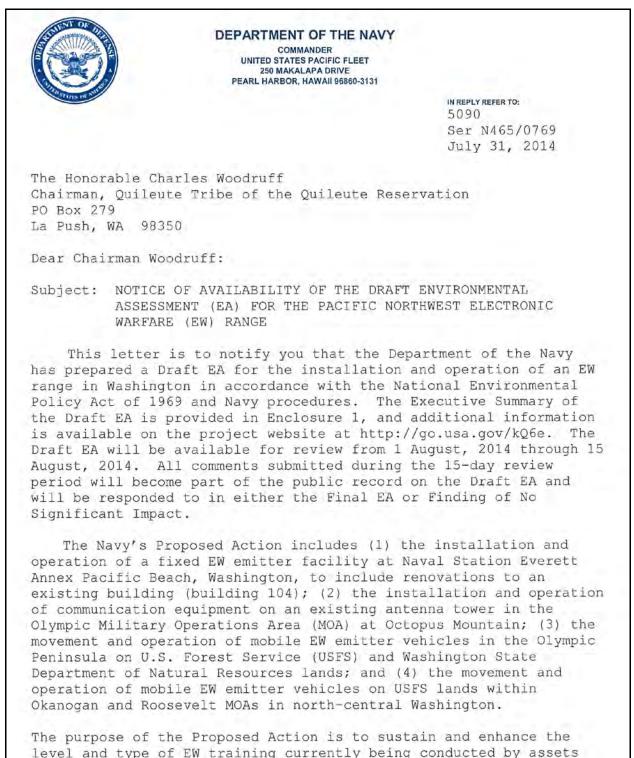
If you have further questions or require additional information regarding this proposed undertaking please contact Mr. Charles Escola, email: charles.escola@navy.mil, or (360)396-0069.

Sincerely,

L. M. FOSTER By direction

Enclosure: 1. Draft Environmental Assessment (EA) for the Electronic Warfare (EW) Range Executive Summary

B.11 NAVY CORRESPONDENCE WITH THE QUILEUTE TRIBE OF THE QUILEUTE RESERVATION



using the Northwest Training Range Complex, to provide the ability

to accommodate growth in future training requirements, and to maximize the ability of local units to achieve their training requirements on local ranges.

I also seek your input on our preliminary assessment that there would not be a significant affect to tribal rights, resources or Indian lands due to implementation of the Proposed Action. Pursuant to the Navy's policy for government-to-government consultation, please consider whether this proposed action will significantly affect your Tribe's rights or resources, and provide notification within fifteen (15) days of receipt of this letter if you disagree with this determination.

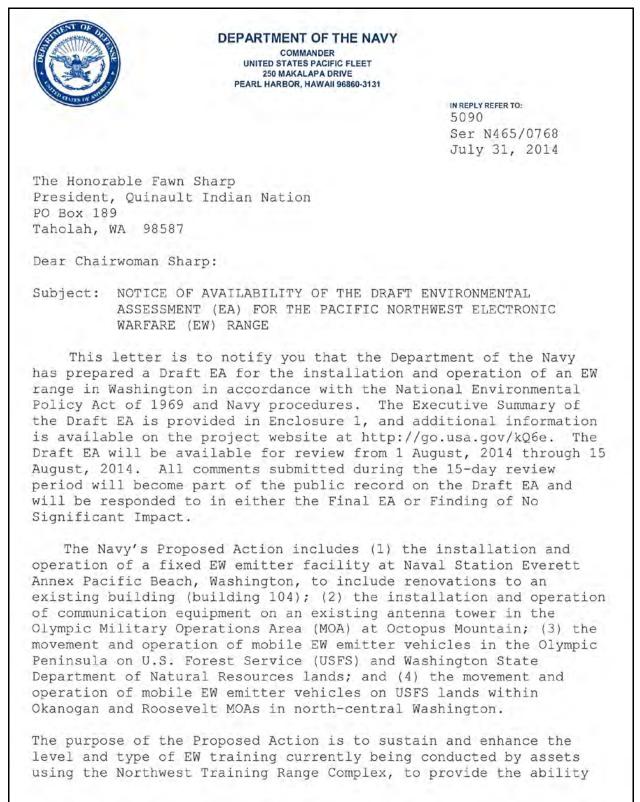
If you have further questions or require additional information regarding this proposed undertaking please contact Mr. Charles Escola, email: charles.escola@navy.mil, or (360)396-0069.

Sincerely,

L. M. FOSTER By direction

Enclosure: 1. Draft Environmental Assessment (EA) for the Electronic Warfare (EW) Range Executive Summary

B.12 NAVY CORRESPONDENCE WITH THE QUINAULT INDIAN NATION



to accommodate growth in future training requirements, and to maximize the ability of local units to achieve their training requirements on local ranges.

I also seek your input on our preliminary assessment that there would not be a significant affect to tribal rights, resources or Indian lands due to implementation of the Proposed Action. Pursuant to the Navy's policy for government-to-government consultation, please consider whether this proposed action will significantly affect your Tribe's rights or resources, and provide notification within fifteen (15) days of receipt of this letter if you disagree with this determination.

If you have further questions or require additional information regarding this proposed undertaking please contact Mr. Charles Escola, email: charles.escola@navy.mil, or (360)396-0069.

Sincerely,

Kan M. Fosty

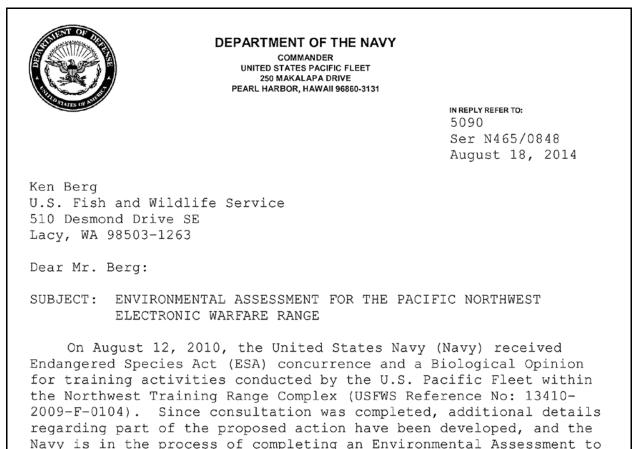
L. M. FOSTER By direction

Enclosure: 1. Draft Environmental Assessment (EA) for the Electronic Warfare (EW) Range Executive Summary

2

address this new information.

B.13 NAVY CORRESPONDENCE WITH U.S. FISH AND WILDLIFE SERVICE



Specifically, the U.S. Pacific Fleet is proposing (1) renovations to an existing building on the Navy's facility located at Pacific Beach, Washington; (2) the installation of communications equipment on an existing antenna tower within the Olympic Military Operations Area (MOA) at Octopus Mountain; (3) the permitted use of Navy vehicles on existing logging roads on U.S. Forest Service (USFS) and Washington State Department of Natural Resources lands within the Olympic MOAs; and (4) the permitted use of Navy vehicles on existing logging roads on USFS lands within Okanogan and Roosevelt MOAs in north-central Washington.

Details regarding these proposals, as well as the analysis of potential affects to federally listed threatened and endangered species, are provided in Enclosure 1. The Navy's effect determinations for listed species within the Action Area have not changed as result of the new information, and no take will occur. Therefore, the Navy has determined that the project does not meet the ESA triggers for re-initiation criteria set forth in 50 CFR 401.16 and is not re-initiating ESA consultation at this time. SUBJECT: ENVIRONMENTAL ASSESSMENT FOR THE PACIFIC NORTHWEST ELECTRONIC WARFARE RANGE

The purpose of this letter is to provide the U.S. Fish and Wildlife Service with additional information for these activities that was not available during the initial ESA consultation.

If you have questions or require additional information regarding this proposed undertaking please contact Mr. Charles Escola, email: charles.escola@navy.mil, or (360)396-0069.

Sincerely,

Kan M. Footy

L. M. FOSTER By direction

Enclosure: 1. Northwest Training Range Complex Consultation History and Proposed Action

Northwest Training Range Complex Consultation History and Proposed Action

The Northwest Training Range Complex (NWTRC) Biological Evaluation (BE) prepared by the Navy in 2008 and the USFWS Biological Opinion (BiOp) prepared in 2010, analyzed a number of Navy training activities including Electronic Warfare (EW) training (referred to as Electronic Combat [EC] in previous documents). The purpose of EW is to deny an enemy the advantage of the electromagnetic spectrum such as communication systems, navigation systems, and defense.

Effective EW training requires sources of electromagnetic energy that simulate systems operated by enemy combatants. These systems typically consist of search or targeting radar systems that transmit energy within identifiable and recognizable frequencies. These frequencies can be simulated by fixed and mobile EW emitter sources.

The 2008 NWRTC BE analyzed the concept of a fixed emitter potentially placed on the Olympic Peninsula to enhance the electronic combat training. The training activities associated with this enhancement feature were also analyzed. Since the issuance of the BiOP, the Navy has identified the proposed location of the fixed emitter. It was also determined that previously unanalyzed components of EW training would be necessary to fully meet the Navy's requirements. Specifically, the Navy proposes the following activities to be conducted at the specified locations:

- Installation and operation of a fixed emitter (Mobile Remote Emitter Simulator [MRES]) at the Naval Station Everett Annex Pacific Beach, Washington (Figure 1), to include renovation of Building 104
- Installation and operation of communication equipment on an existing tower in the Olympic Military Operations Areas (MOA) at Octopus Mountain (Figure 1)
- Operation of Mobile Electronic Warfare Training System (MEWTS) vehicles in the Olympic Peninsula on U.S. Forest Service (USFS) and Washington State Department of Natural Resources (WSDNR) roads to facilitate training in the Olympic MOA and offshore Warning Area (W)-237 (Figure 2)
- Operation of MEWTS mobile emitters on USFS roads to facilitate training within Okanogan and Roosevelt MOAs (Figure 3)

At Naval Station Everett Annex in Pacific Beach (PACBEACH), the Navy proposes the install the fixed emitter previously analyzed during the NWRTC consultation. The emitter would be placed on a 40 foot tower that would be constructed onsite in a previously disturbed area immediately adjacent to Building 104 on the facility. Modifications will also be made to the building in order to provide a garage area for housing the mobile emitters.

To train Navy personnel in locating EW sources, it is important that the EW emitters have some degree of mobility. Mobile emitters consist of a utility truck (Ford F-550 pickup) modified with

an emitter enclosure. In order to power the mobile emitters, 10 kilowatt (kW) generators will be used which are housed within the mobile emitter unit. For the Olympic MOA, three mobile emitters would be driven to the sites each day of training; rarely would all three mobile emitters be used simultaneously. Over the course of the year, the mobile emitters would be driven out to the sites approximately 260 times. Vehicles housing the emitters would park in existing road turn-outs during use. Emitters would only be energized for the actual training events, which last on average 75-120 minutes per event. An average of six events would occur per day for a total of 8-16 hours. The mobile emitters would be on site only for the duration needed to support the training events. After completion of the training events, the mobile emitters would return to PACBEACH.

The Roosevelt and Okanogan MOAs, would use the same training configuration described above for the Olympic MOA. Three mobile emitters would be driven to sites each day of training. The mobile emitters used here would be a separate set of vehicles stationed at Naval Air Station Whidbey Island (NASWI). All mobile emitters would be deployed on established roads during accessible conditions. If road conditions such as snow prevent vehicle access, one of the alternate sites would be used. No snow plowing or road clearing would occur. Vehicles housing the emitters would be parked in existing road turn-outs during operation and return to NASWI upon completion of the training event.

In order to aid in communications during training, a transmitter consisting of an antenna would be installed on an existing communications tower at Octopus Mountain. The tower is located on WDNR land in a remote area of Jefferson County (lat. 47°44'56.33" N, long. 124°10'41.91" W). This project component would have no effect on listed species.

The types of training and training activities associated with electronic warfare will remain the same as those assessed in the NWTRC BE and are not proposed to change. Therefore, the Proposed Action does not propose training activities that differ in scope, nature, or location from those analyzed in the NWTRC BE/USFWS BiOp 2010.

Project Location and Action Area

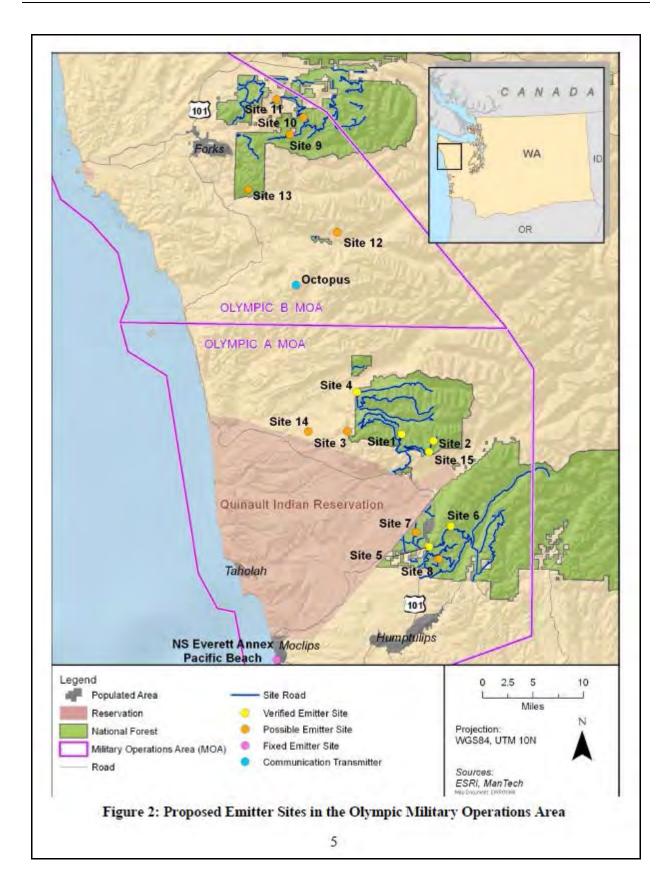
The Pacific Northwest EW range will be located on Navy land and USFS and WDNR logging roads in the Olympic Peninsula and in the north-central portion of Washington State (Figure 1). The Olympic Peninsula sites are beneath the Olympic MOA (Figure 2). The mobile emitter sites would be located on USFS or WDNR land. Additional mobile emitter sites are proposed in the Okanogan and Colville National Forests in north-central Washington State beneath the Okanogan and Roosevelt MOAs (Figure 3).

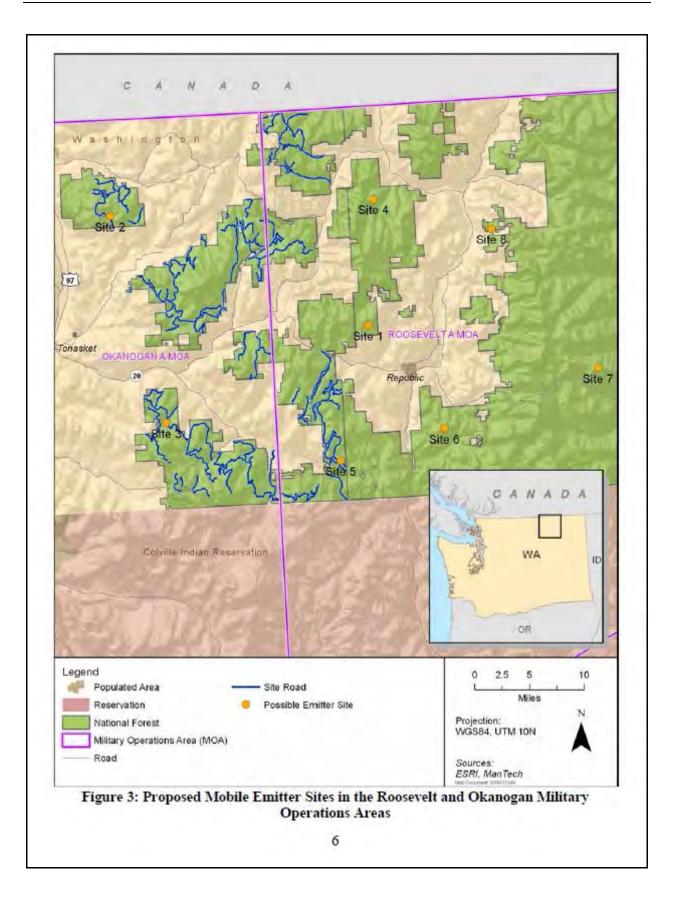
The Proposed Action will occur within the area previously described in the NWTRC BE. The extent of the any potential effects of the action will not exceed the area previously described and defined as the Action Area during the ESA consultation. For the purposes of evaluating whether additional effects would alter the Navy's previous effect determinations for listed species, the analysis presented in this letter examines potential effects to species within specific portions of the previously defined Action Area:

· For the PACBEACH Annex site, projects effects are analyzed

- to the extent of which noise levels are expected to be above ambient during operation of emitter and during construction of the tower and remodeling of Building 104, and
- where electromagnetic radiation exists due to operation of emitters.
- · For each mobile emitter site, potential project effects were analyzed
 - to the extent of which noise levels are expected to be above ambient during operation of the emitters,
 - o to the extent of which visual disturbance to listed species could occur, and
 - where electromagnetic radiation exists due to operation of the emitters.







ESA Listed Species and Critical Habitat

A detailed description of the existing environmental baseline conditions and ESA listed species potentially present in the Action Area can be found in the NWTRC documents. Species potentially present within the proposed EW range include the following:

Northern spotted owl (Strix occidentalis caurina), Marbled murrelet (Brachyramphus marmoratus), Grizzly bear (Ursus horribilis,), Canada lynx (Lynx canadensis),

Additionally, critical habitat has been designated for the marbled murrelets and the spotted owl within the Olympic MOA portion of the Action Area. Mobile emitter sites within the Okanagan and Roosevelt MOAs Action Area are not within designated critical habitat for any species. ESA listed species and their critical habitat designations are shown in the Table 1 below.

Species	Scientific Name	Status	Critical Habitat
Northern spotted owl	Strix occidentalis caurina	Threatened	Designated, Occurs within Olympic Peninsula project sites
Marbled murrelet	Brachyramphus marmoratus	Threatened	Designated, Occurs within Olympic Peninsula project sites
Grizzly bear	Ursus horribilis	Threatened	Not Designated
Canada lynx	Lynx canadensis	Threatened	Not Designated within Action Area

Table 1: Federally Listed Species and Critical Habitat within the Action Area

Northern spotted owl

The distribution of the northern spotted owl (NSO) includes southwestern British Columbia, western Washington and Oregon, and northwestern California. They generally inhabit older forested habitats that are characterized by dense canopy closure because they contain the structural characteristics required for nesting, roosting, and foraging. Although they are known to nest, roost and feed in a wide variety of habitats, northern spotted owls prefer a multi-layered, multi-species canopy with moderate to high canopy closure. Typically, forests do not attain these characteristics until they are at least 150 to 200 years old (Oregon Fish and Wildlife Office 2012). Dispersal habitat that supports movements between larger habitat patches that provide nesting, roosting, and foraging habitats for the NSO is also important. At a minimum, it must consist of stands with adequate tree size and canopy cover to provide protection from avian predators and at least minimal foraging opportunities. The two most important limiting factors affecting spotted owls in Washington are habitat loss as well as competition with barred owls (Courtney et al. 2004).

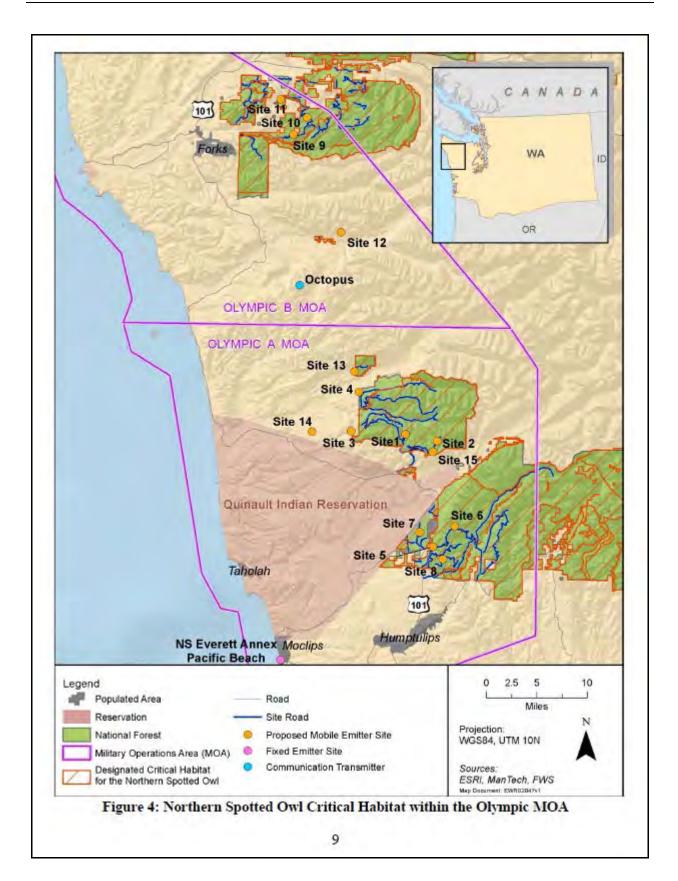
In Washington, the NSO is found throughout much of the Olympic Peninsula, on both slopes of the Cascade Range and, rarely, in remnant patches of mature or structurally complex forest in the Puget Trough and southwestern Washington. According to WDFW (2013a) there were 1,070

territorial sites known to have been occupied by spotted owls in at least one year between 1976 and 2011, however many of these sites are no longer assumed to be occupied. The absolute size of the spotted owl population in Washington is not known, but populations are thought to be declining (WDFW 2013a).

Spotted owls are particularly rare in the Cascade Mountains of northern Washington, and the Coast Ranges of southwest Washington and northwest Oregon. However, a large and virtually isolated population persists on the Olympic Peninsula. This population of northern spotted owl may be found throughout the Olympic Peninsula portion of the project area (Oregon Fish and Wildlife Office 2012). In the Olympic National Forest, there are approximately 259,000 to 285,000 acres of spotted owl habitat (USFWS 2013a). A total of 114 spotted owl activity centers (i.e., sites with pairs or resident single spotted owls) are located within the administrative boundary of the ONF. This, includes 65 sites that were considered historical or vacant and 49 sites that were considered occupied as of 2008 (USFWS 2013a)

NSO Critical Habitat

Critical habitat was designated for the NSO in 1992 (57 FR 1796) which identified the physical and biological habitat features essential to the conservation of the species, or primary constituent elements (PCEs). The PCEs consist of nesting, roosting, foraging, and dispersal habitats. A final rule revising critical habitat was published in December 2012. Critical Habitat within the Olympic MOA is shown in Figure 4. NSO critical habitat has not been designated within the Okanogan and Roosevelt MOA emitter site Action Areas.



Marbled murrelet

The marbled murrelet occurs from the Aleutian archipelago across southern Alaska to Santa Cruz County in central California. Marbled murrelets spend most of their lives in the marine environment foraging on nearshore forage fish such as Pacific herring, northern anchovy, Pacific sand lance, and capelin. Marbled murrelets nest inland in old-growth forests characterized by large trees, multiple canopy layers, and moderate to high canopy closure. These forests are located close enough to the marine environment for the birds to fly to and from nest sites. Murrelet nest trees in Washington occur within 55 mi (88.5 km) of marine waters. The nesting season in Washington is April 1 to September 23 (USFWS 2012).

Marbled murrelet populations have experienced significant population declines in the Pacific Northwest primarily due to nesting habitat loss, habitat fragmentation, and predation (USFWS 2010). Additional potential threats have also been identified, such as gillnet bycatch, abandoned fishing gear, harmful algal blooms, and observed changes in the quality and quantity of the available prey species (USFWS 2010b). Surveys during most of the breeding season suggest that for all of Washington, there was an annual rate of decline in the density of at-sea foraging birds of 4.07% between 2001-2012 (Lance et al. 2013).

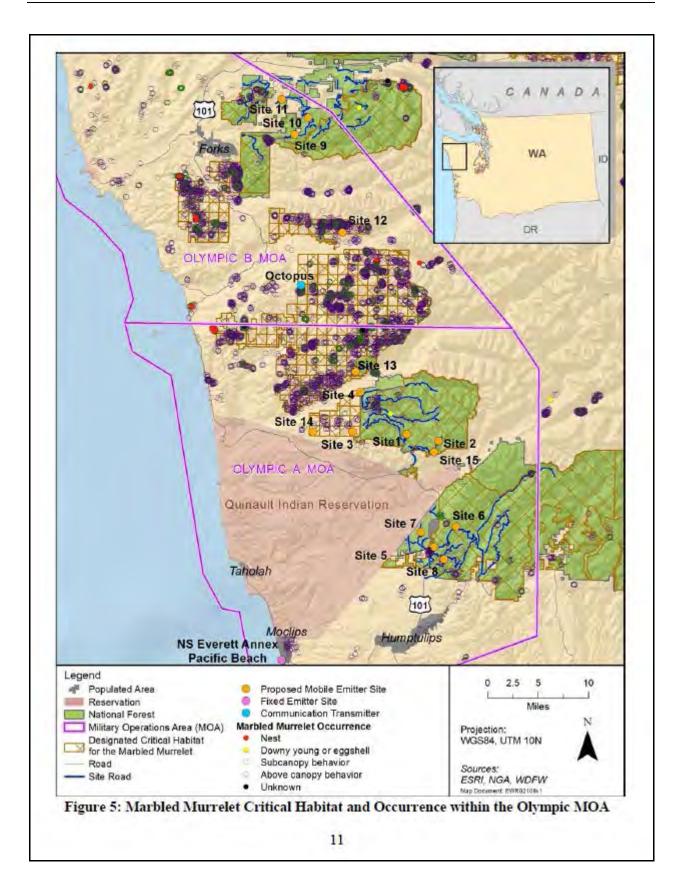
The proposed emitter sites within the Okanogan and Colville national forests are outside the range of the marbled murrelet. Marbled murrelets do, however occur within the Olympic MOA Action Area. Of the 632,400 acres of habitat within the Olympic National Forest, 259,731 acres are estimated to be suitable nesting habitat for the marbled murrelet. Known marbled murrelet occurrence within the Action Area (WDFW 2013b) is shown in in Figure 5.

Marbled Murrelet Critical Habitat

Marbled murrelet critical habitat has been designated within the Olympic peninsula Action Area (Figure 5). No critical habitat occurs within the action area of the Okanogan and Roosevelt MOA emitter sites.

Critical habitat was designated in 1996 (61 FR 26256) and was revised in October 2011 (76 FR 61599). The USFWS determined that the PCEs associated with the terrestrial environment that support nesting, roosting, and other normal behaviors are essential to the conservation of the marbled murrelets. These are identified as (1) individual trees with potential nesting platforms, and (2) forested areas within 0.8 kilometers (0.5 miles) of individual trees with potential nesting platforms that have a canopy height of at least one-half the site-potential tree height (61 FR 26256).

10



Grizzly bear

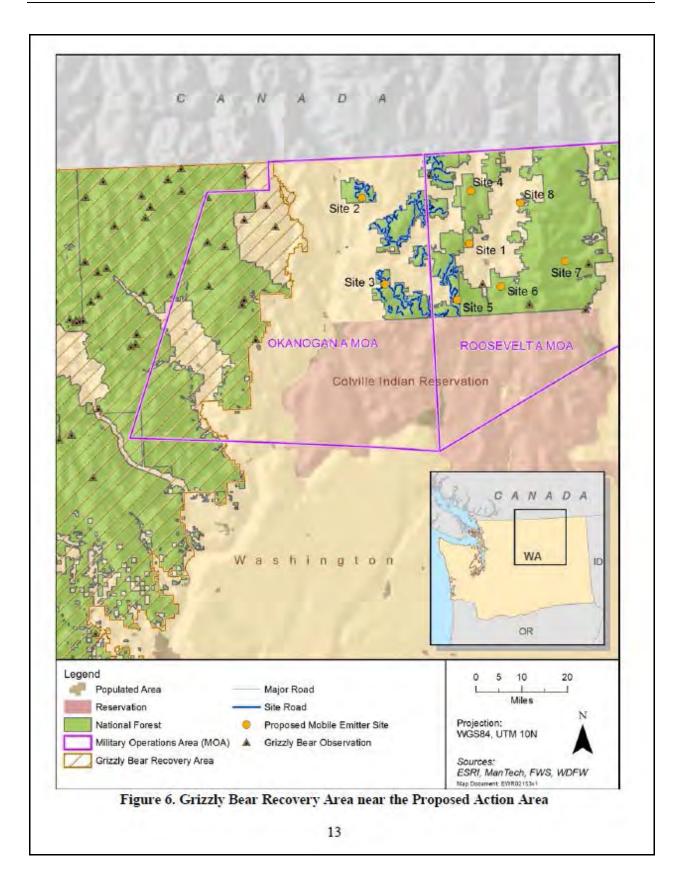
Grizzly bears historically occupied an area extending from central Mexico to the Arctic Ocean and from the Pacific Ocean east to the Mississippi River. Their current range includes Alaska, western and northern Canada, and the northern Rocky Mountains through north-central and northeast Washington, and northern Idaho (USFWS 2007). The range and numbers of grizzlies were reduced to less than 2 percent of their historical levels by the 1930s, approximately 125 years after first contact with European settlers. Of 37 grizzly populations present in 1922, only five remained by 1975 (Servheen 1999). The decreases in historical range, the isolated nature of existing populations, the building of roads and trails in formerly secure grizzly bear habitat, and livestock practices on National Forests contributed to the decline in grizzly bear populations (USFWS 2011).

The grizzly bear occurs in many diverse habitats. Their home ranges exhibit variation among individuals, areas, and seasons. They occur in riverine and riparian habitats, in alpine, conifer, hardwood, and mixed forests; and in grassland, scrubland, and tundra ecosystems. Historically they were found on open prairies, brush lands, and semi-desert areas; however, current populations are found mostly in arctic tundra, alpine tundra, and subalpine mountain forests. Most populations require huge areas of suitable habitat and are common only where food is abundant and concentrated (e.g., salmon runs, caribou calving grounds) (NatureServe 2013). In general, home range sizes of females are less variable than those of males (LeFranc et al. 1987) with females with cubs-of-the-year having the smallest home range sizes (Blanchard and Knight 1991).

Historically, grizzly bears occurred in most of Washington, except on the Olympic Peninsula and the lowlands below the west slope of the Cascades (Almack et al. 1993). Today, grizzly bears in Washington are thought to occur in two populations within the Selkirk Mountains and the North Cascades Ecosystems (WDFW 2013a). Proctor et al. (2012) estimated a population size of 88 grizzly bears in the Selkirk Ecosystem (30 in the U.S., 58 in Canada) using DNAbased population surveys and other data (USFWS 2011). Wakkinen and Kasworm (2004) estimated this population is slowly increasing at a rate of 1.9% annually (95% CI=0.922-1.098).

Almack et al. (1993) concluded that adequate habitat exists in the North Cascades of Washington to support a population of grizzly bears. The population in the North Cascades Ecosystem was estimated to be fewer than 20 animals (USFWS 2011). Romain-Bondi et al. (2004) estimated grizzly bear density in the North Cascades Ecosystem at 0.15 bears/100 km2, with a mean population estimate of 6 bears. The population in adjacent B.C. is estimated to be less than 25 grizzly bears and populations to the east and west of the Cascades in Canada are considered extirpated (North Cascades Grizzly Bear Recovery Team 2004).

No designated grizzly bear critical habitat occurs in the project area. However, there is a recovery area designated near the North-central to northeastern Washington portion of the project area as shown below in Figure 6. Figure 6 also shows observations of the grizzly bears in relation to the mobile emitter sites.



Canada lynx

Canada lynx occur in the northern U.S states and Canada as well as in Alaska. The species is strongly associated with the expansive, continuous boreal forests, cold, snowy winters and a high density of snowshoe hares (*Lepus americanus*), the primary prey of lynx (USFWS 2013b). Threats to the lynx in the conterminous United States population include human alteration of forests, low numbers as a result of past overexploitation, expansion of the range of competitors, and elevated levels of human access into lynx habitat (USFWS 2013b). Lynx occur in small numbers in Okanogan County and occur intermittently in the other northeastern Washington counties (WDFW 2013b). Koehler et al. (2008) used snow-tracking data to develop a model of lynx–habitat relationships that could be used to assess the potential distribution of lynx in Washington. They estimated about 3,800 km2 of suitable habitat, indicating that Washington could support up to 87 lynx, but they believed this was an overestimate because it was based on an area where hare densities were high (WDFW 2013a).

In Washington, lynx are found in high-elevation forests of Okanogan, Chelan, Ferry, Stevens, and Pend Oreille counties. Lynx habitat in Washington generally consists of Engelman spruce, subalpine fir, and lodgepole pine (seral species) stands above approximately 4000 feet in elevation (Koehler 2008). In addition to snowshoe hares, lynx in Washington may prey on a wider diversity of species than northern populations because of lower average hare densities and differences in small mammal communities (Ruediger et al. 2000). In areas characterized by patchy distribution of lynx habitat, lynx may prey opportunistically on other species that occur in adjacent habitats, potentially including white-tailed jackrabbit (*Lepus townsendii*), black-tailed jackrabbit (*Lepus californicus*), sage grouse (*Centrocercus urophasianus*), and Columbian sharp-tailed grouse (*Tympanichus phasianellus*) (Quinn and Parker 1987 and Lewis and Wenger 1998, as cited in USFWS 2013b).

The Lynx Conservation Assessment and Strategy (LCAS) (Ruediger et al. 2000) was developed to provide a consistent and effective approach to conserve Canada lynx on federal lands in the conterminous United States. The USFS, U.S. Bureau of Land Management, and USFWS initiated the Lynx Conservation Strategy Action Plan in spring of 1998. The conservation measures presented in the LCAS have been used as a tool for analyzing effects of planned and on-going projects on lynx and lynx habitat. The LCAS recommended that Lynx Analysis Units (LAUs) be identified for all areas with lynx habitat. LAUs are not intended to depict actual lynx home ranges; rather, it provides an analysis of units at the appropriate scale with which to analyze potential direct and indirect effects of projects or activities on individual lynx and monitor habitat changes (Ruediger et al. 2000). None of the proposed mobile emitter sites occur within the LAUs.

Critical Habitat was designated in 2006 (71 FR 66008) and amended in 2009 (FR 74 8616). An additional amendment was proposed in September 2013 (78 FR 59429), however the proposed revision does not include changes to critical habitat in Washington. Designated critical habitat for the Canada lynx does not overlap with the proposed emitter sites.

ESA Effects Analysis

The Navy has determined that the activities associated with the proposed EW range would result in an effect determination of "may affect, not likely to adversely affect," for all ESA listed species potentially present within the Action Area. The analysis examined elements of the action that could potentially affect ESA species, specifically noise and electromagnetic radiation.

Noise

Federally listed species within the project areas most likely would not be disturbed by noise associated with the proposed activities and affects are not expected to result in take for the following reasons:

Vehicle Noise: Vehicles would only be in operation during transits to and from the emitter sites. Vehicle noise would only occur on established public roads and forestry roads which are already subjected to vehicle noise. The transits by a mobile emitter on an established forestry road would not generate noise levels that would be expected to exceed background levels. Therefore, vehicle noise from the proposed project is unlikely to affect ESA listed species within the Action Area.

Generator/Mobile emitter Noise: At the fixed emitter site at PACBEACH, the emitter would be operated by power supplied from Building 104. A generator would only be used as a source of back-up power and noise resulting from generator use would be infrequent. The specifications of the backup generator at Building 104 state that it shall not generate acoustical noise that exceeds 80 dBA at a distance 6 ft. from the unit. Subsequently, the sound level of this generator at or greater than 500 ft. (152.4 m) would be between 38-44 dBA. Suburban or residential areas have background levels around 45 to 50 dBA (EPA 1978), while rural areas are the quietest with sound levels of 35 to 40 dBA (EPA 1978). Because the building is adjacent to the town of Pacific Beach, ambient sound likely ranges between 40-50 dBA. Therefore, generator noise contribution to the overall noise level would be negligible. Additionally, considering the predicted infrequent utilization of this generator (back-up utilization only), the fixed nature of the generator on Building 104, and that Building 104 is already in a disturbed habitat with the area physically separated from adjacent habitat by existing development and the town of Pacific Beach, ESA listed species would not be impacted by this stationary generator's noise.

At the mobile emitter sites, noise from generators would likely not exceed ambient noise conditions. Ambient sound levels can vary depending site specific conditions and multiple factors. Ambient sound in a forested environment has previously been estimated at 35 dBA on San Juan Islands with regular noise intrusions from traffic and aircraft over flights ranging 45-72 dBA (WSDOT 1994). A study on the Mt. Baker-Snoqualmie National Forest listed forested ambient levels between 52 and 60 dBA (USFS 1996 as cited in WSDOT 2013). The USFWS has previously estimated an ambient sound level of 40 dBA for undisturbed forested areas in Olympic National Forest (USFWS 2013).

The generators selected to power the mobile emitters have specifications that state they meet National Park Service sound level requirements (60 dBA at 50 ft.) for National Park use. However, the generators utilized would be built into the vehicles and would be encased in steel and have mufflers on the exhaust, both of which offer an increased level of sound attenuation. Subsequently, the predicted sound level of the encased generators is 42 dBA at 50 ft, and would only exceed ambient sound levels of 40 dBA for approximately 60 ft¹. Sound levels within this distance may be detectable to marbled murrelets and spotted owls, but the sound levels they could be exposed to are not anticipated to cause more than an alert reaction such as head turning. Noise levels would not reach levels that could cause harassment or injury (WSDOT 2013). *Construction Noise*: During the remodel of building 104 at the PACBEACH annex, construction noise would be expected to be above background levels. As previously stated, an ambient sound level of 45 dBA was assumed for the calculations.

Equipment used during the building remodel would be standard equipment generally used during construction such as dump trucks, air compressors and various power tools. To estimate construction noise, equipment generating the loudest noise outdoors was used in order to be conservative. Assuming operation of equipment with noise levels similar to the noise level of a dump truck (76 dBA), the distance at which construction noise attenuate to background would be 1,774 ft. (541 m) or about 0.34 miles². Sound levels generated by construction would fluctuate and increased levels of noise would only occur intermittently.

Electromagnetic Radiation

As previously stated, the emitters would be energized for the actual training events only, which last on average 75–120 minutes per event. Electromagnetic radiation is a form of environmental disturbance that may impact wildlife in various ways depending on type of radiation, duration of exposure, and the species of the receiving animal. Effects on birds may include reduced nesting success (Fernie and Reynolds 2005, Balmori 2009) and various behavioral and physiological responses to electromagnetic fields such as disruption of normal sleep-wake cycles through interference with pineal gland and hormonal imbalance (Fernie et al. 2000, Fernie and Bird 2001). Salford et al. (2003) and Marks et al. (1995) report various effects on mammals from electromagnetic exposure, including changes in alarm and aversion behavior, deterioration of health, reproductive problems, and changes in normal sleep wake patterns. Nishimura et al.

 $\mathbf{D} = \mathbf{D}\mathbf{o} + \mathbf{10}^{(10)}$ and $\mathbf{L}_{\text{construction}}$ is all low that a small low where $\mathbf{D} =$ the distance from the noise source, $\mathbf{D}\mathbf{o} =$ the reference measurement distance, $\alpha = 25$ for soft ground and 20 for hard ground. For point source noise, a spherical spreading loss model is used. These alpha (α) values assume a 7.5 dBA reduction per doubling distance over soft ground and a 6.0 dBA reduction per doubling distance over hard ground. To determine extent of construction noise: $\mathbf{D}=\mathbf{50}+\mathbf{10}^{((12+40/25))}=\mathbf{60.11}$ ft. Where Construction noise = 42 dBA, Ambient =40 dBA, and $\alpha = 25$ for soft site. ² Calculated using WSDOT 2013: $\mathbf{D} = \mathbf{D}\mathbf{0} + \mathbf{10}^{((Construction Noise - Ambient Sound Level in dBA)(\alpha)}$

Calculated using WSDOT guidance (WSDOT 2013) which states the following equation should be used:

Where D = the distance from the noise source, Do = the reference measurement distance, $\alpha = 25$ for soft ground and 20 for hard ground. For point source noise, a spherical spreading loss model is used. These alpha (α) values assume a 7.5 dBA reduction per doubling distance over soft ground and a 6.0 dBA reduction per doubling distance over hard ground. To determine extent of construction noise: D=50*10⁽⁷⁶⁻⁴⁵⁾²⁰⁾=1774 ft. Where Construction noise = 76 dBA, Ambient =45 dBA, and $\alpha = 20$ for hard site.

(2010) reported response in lizards to low-frequency electromagnetic fields. Experiments and field observations in these studies were based on continual and long-duration exposure.

Two types of mobile emitters could be used. The first operates between 6 and 8 GHz with an approximate peak transmit power of 100 kW. The second operates between 4 and 8 GHz with an approximate peak transmit power of 3 kW. At these operational settings, it is not expected that wildlife, notably birds, would be impacted by the radiated energy. Bruderer et al. (1999) investigated flight patterns of birds crossing the beam of a 9 GHz tracking radar, which had an approximate peak transmit power of 150 kW. Bruderer tracked individual birds using a constant radar source while switching the radar source on and off, and while turning on a light source that was pointed at the flying bird. The study shows that the beam of a strong searchlight influenced the flight behavior of migrating birds, whereas the beam of X-band tracking radar did not. Additionally, opportunistic observations on rabbits and chickens in close proximity to the tracking radar indicated no behavioral responses to the radar emissions.

The any potential effects from electromagnetic radiation are expected to be minimal and temporary based the following:

- (1) Wildlife species will not be exposed to constant radiation. No area of the EW project area is continuously saturated with electromagnetic fields because the emitters are mobile and the sites used rotate depending on factors such as weather and training needs. The stationary emitter is also not constantly running.
- (2) Beams of electromagnetic radiation (e.g., from EW training) may expose birds in flight to increased levels of radiation; however, the birds in flight would be moving through the area and potentially out of the area of the main beam, once again keeping them from continuous or long-duration exposure (especially since non-soaring birds have relatively quick airspeeds).
- (3) The beam pattern emitted is directional, which minimizes the area exposed to radiation. In order for the signal to be properly emitted for training, a clear path in the direction of the aircraft is needed. Beams would not be directed over the forest floor where terrestrial species would occur or the forest canopy where nesting birds may be present. Rather the beam associated with the emitter would be pointed into the sky where a directional path is clear. Pullout sites were selected based on low levels of vegetation (clear-cuts) or areas overlooking cliff sides in order to provide a clear path.

ESA Effect Determinations

Northern spotted owl

The Navy has determined that the proposed action "may affect" the NSO because project activities occur within NSO habitat where owls may be foraging, nesting and dispersing. NSO

may be disturbed by project generated noise or potentially exposed to electromagnetic radiation. However, adverse effects are not expected because:

- Sound levels resulting from project activities are not expected to reach levels that would
 cause disturbance, harassment or injury to foraging, nesting, roosting or dispersing owls.
- NSO are not expected to nest near roads however NSOs potentially nesting or roosting in
 these areas are frequently exposed to road traffic noise and are therefore unlikely to be
 disrupted by presence of a parked vehicle. Presence of people is not expected to result in
 disturbance to spotted owls since emitter operators would likely remain in the vehicle for
 the majority, if not all of the training event. Additionally, nest sites are usually located
 high enough in the forest canopy that spotted owls rarely flush even when someone walks
 directly under a roost or nest site (USFWS 2003 as cited in USFWS 2013a).
- Effects to NSO resulting from electromagnetic radiation are not expected since transmitters are directionally pointed at open sky areas where owls would not be roosting or nesting.
- There are multiple mobile emitter sites, with only three emitters in the field at one time and rarely would all three mobile emitters be used simultaneously. Given the infrequency of use at each site and that emitters would only operate during actual training events lasting 75-120 minutes per event, potential for exposure is low. Additionally, NSO hunt at night and although training events could potentially occur during nighttime hours, most events would occur during daylight hours thus further reducing potential for project effects to foraging owls.
- Although it is unlikely, NSO could potentially pass through electromagnetic beams while foraging or dispersing through the area. However, owls would not remain in the beam and the duration of any exposure would be only be moments and would not result in measurable effects.

Therefore, the Navy's effect determination for the NSO within the Action Area is may affect, not likely to adversely affect.

Northern spotted owl Critical Habitat

The proposed action will occur in NSO designated critical habitat and therefore may be affected. The 1992 NSO critical habitat rule (57 FR 1796) identified the PCEs as the fundamental scale of analysis at which the "evaluation of actions that may affect critical habitat for the northern spotted owl" should occur. Those elements included nesting, roosting, foraging and dispersal habitats. Adverse effects PCEs are not expected because:

- Trees, snags, and other vegetation will not be altered. No removal, trimming, pruning, or any modification will occur therefore nesting and roosting habitat will remain unaffected. Similarly, vegetation that provides cover for foraging and dispersing owls would also be unaffected.
- Activities would occur in already disturbed areas (establish roads and turnouts) and would not degrade foraging areas or prey species or prevent corridors for movement and dispersal.
- Noise would likely exceed background levels for only a short distance and likely would be undetectable to NSO. Therefore, noise resulting from the proposed action would not

measurably reduce the availability of the habitat for nesting, roosting, and foraging behaviors or dispersal of NSO.

The Navy has determined that activities associated with the proposed action are unlikely to affect NSO critical habitat PCEs or the ability or the PCEs to support the species. Therefore, the effect determination for the proposed action is may affect, not likely to adversely affect for NSO critical habitat within the Action Area.

Marbled murrelet

The proposed action may affect marbled murrelet because they are known to occur within the Action Area. Marbled murrelets in the area may be nesting or in transit between nesting locations and marine foraging habitats. They may be disturbed by project generated noise or potentially exposed to electromagnetic radiation. However, adverse effects are not expected because:

- Marbled nurrelets are not expected to nest near roads or in areas that do not provide sufficient cover from predators. The emitter sites were selected based on the access to unobstructed sky. It is unlikely these areas would provide murrelets with the habitat conditions required for nesting.
- Sound levels resulting from project activities are not expected to reach levels that would
 cause disturbance, harassment or injury to nesting marbled murrelets.
- Murrelets potentially nesting in areas that are frequently exposed to road traffic noise are likely to habituate to the normal range of sounds in these areas. Therefore, it is unlikely that the presence of a single parked vehicle would disturb murrelets nesting within the visual line of site of the mobile emitter. Presence of people is also not expected to result in disturbance since emitter operators would likely remain in the vehicle for the majority, if not all, of the training event.
- Mobile emitter operators will not leave garbage, food scrapes or feed any wildlife. Therefore, corvid concentrations near the emitter sites will not be increased and the project would not be expected to result in increased predation of marbled murrelets.
- Effects to nesting marbled murrelets from electromagnetic radiation are not expected since transmitters are directionally pointed at open sky areas where murrelets would not nest.
- There are multiple mobile emitter sites, with only three emitters in the field at one time and rarely would all three mobile emitters be used simultaneously. Given the infrequency of use at each site and that emitters would only operate during actual training events lasting 75-120 minutes per event, potential exposure of murrelets during flight is low.
- Although it is unlikely, marbled murrelets could potentially pass through electromagnetic beams while transiting through the area. However, murrelets would not remain in the beam and the duration of any exposure would be only be moments and would not result in measurable effects.

Marbled Murrelet Critical Habitat

The proposed action will occur in marbled murrelet designated critical habitat and therefore may be affected. Identified PCEs include as (1) individual trees with potential nesting platforms, and (2) forested areas within 0.8 kilometers (0.5 miles) of individual trees with potential nesting

platforms, and with a canopy height of at least one-half the site-potential tree height (61 FR 26256). Adverse effects PCEs are not expected because:

- Trees, snags, and other vegetation will not be altered. No removal, trimming, pruning, or any modification will occur therefore nesting habitat will remain unaffected.
- Activities would occur in already disturbed areas (establish roads and turnouts) and would not degrade.
- Noise would likely exceed background levels for only a short distance and likely would be undetectable to marbled murrelets. Therefore, the proposed action would not reduce the availability of the habitat for nesting and roosting due to noise effects.

The Navy has determined that activities associated with the proposed action are unlikely to affect NSO critical habitat PCEs or the ability or the PCEs to support the species. Therefore, the effect determination for the proposed action is may affect, not likely to adversely affect for marbled murrelet critical habitat within the Action Area.

Grizzly bear

The proposed action may affect the grizzly bear because the Okanagan and Roosevelt emitter sites occur within areas where the species could potentially be present. However, adverse effects are not expected because:

- Grizzly bear density in the Action Area is likely very low. The emitter sites are located
 along established roads where a grizzly bear would be unlikely to occur since these
 would not provide an abundant and concentrated source of food. Therefore, the
 probability of a grizzly bear occurring near the emitter sites during a training event is
 very low.
- If, in the very rare event, a grizzly bear were to be sighted during the project activities, the mobile emitter personnel would remain in the vehicle and would most likely leave the area, preventing disturbance to the bear as well as bear/human interactions.
- Bears unsighted within the vicinity of the mobile emitters would be unlikely to be disturbed by increased sound levels because noise produced by the generators powering the emitters is unlikely to exceed baseline conditions for more than 60 ft.
- Effects to grizzly bear resulting from electromagnetic radiation are discountable since transmitters are directionally pointed at open sky areas and not at the forest floor where a grizzly bear would occur.

Therefore, the Navy's effect determination for the grizzly bear within the Action Area is may affect, not likely to adversely affect.

Canada lynx

The proposed action may affect the Canada lynx because the Okanagan and Roosevelt emitter sites occur within areas where the species could potentially be present. However, adverse effects are not expected because:

- The mobile emitter sites are not located within the LAUs identified as containing suitable lynx habitat. Therefore, while lynx could potentially move through the area while dispersing, the habitat surrounding the mobile emitter sites is not suitable to support populations and potential occurrence would be a rare transitory movement by individual lynx, at most.
- Lynx occur in areas where deep snow is present during much of the year. No snow
 plowing of roads will occur under the proposed action and any area inaccessible due to
 snow would not be used, further reducing the probability that lynx would occur near
 emitters.
- Given the low probability of lynx occurrence in the area and the slow speed of vehicles traveling on unpaved roads to and from emitter sites, vehicle collisions with lynx would be extremely unlikely. Lynx would not be disturbed by a parked vehicle at a turn out along an existing road.
- Lynx potentially transiting through or foraging within vicinity of the mobile emitters
 would be unlikely to be disturbed by increased sound levels because noise produced by
 the generators powering the emitters is unlikely to exceed baseline conditions for more
 than 60 ft.
- Effects to lynx resulting from electromagnetic radiation are discountable since transmitters are directionally pointed at open sky areas and not at the forest floor where a lynx would occur.

Therefore, the Navy's effect determination for the Canada lynx within the Action Area is may affect, not likely to adversely affect.

Conclusion

FR 402.16 requires the federal agency to reinitiate formal ESA consultation if;

a) The amount or extent of incidental take is exceeded.

b) New information reveals effects of the agency action on listed species or designated critical habitat in a manner or to an extent not considered.

c) If the identified action is subsequently modified in a manner that causes an effect to the listed species or critical habitat that was not considered in the biological opinion; or

d) If a new species is listed or critical habitat designated that may be affected by the identified action.

Based upon the described changes to the proposed action, the Navy does not believe that the project has triggered a need for reinitiation of ESA consultation for the following reasons.

a) The additional project components do not change the amount or extent of incidental take allotted in the original Biological Opinion . b) No new information has been identified that reveals new adverse effects that were not analyzed in the Biological Opinion.

c) The additional project components occur within the original Action Area described in the Biological Opinion. The additional project components will not substantially change the forested or built environment that currently exists and was previously analyzed in the Biological Opinion. d) New species have not been listed and no new critical habitats designated within the Action Area.

References Cited

- Almack, J.A., W.L. Gaines, R.H. Naney, P.H. Morrison, J.R. Eby, G.F. Wooten, M.C. Snyder, S.H. Fitkin, and E.R. Garcia. 1993. North Cascades grizzly bear ecosystem evaluation: final report. Interagency Grizzly Bear.
- Blanchard, B.M., and R.R. Knight. (1991). Movements of Yellowstone grizzly bears. Biological Conservation 58:41-67.
- Bruderer, B., D. Peter and T. Steuri. (1999). Behavior of migrating birds exposed to X-band and a bright light beam. Journal of Experimental Biology 202: 1015-1022.
- Courtney, S.P., J.A. Blakesley, R.E. Bigley, M.L. Cody, J.P. Dumbacher, R.C. Fleischer, A.B. Franklin, J.F. Franklin, R.J. Gutiérrez, J.M. Marzluff, and L. Sztukowski. 2004. Scientific evaluation of the status of the northern spotted owls. Sustainable Ecosystems Institute, Portland, Oregon.
- Fernie, K.J., Leonard, N.J., & Bird, D. M. (2000). Behavior of free-ranging and captive American kestrels under electromagnetic fields. *Journal of Toxicology. Environmental Health, Part A.* 597-603.
- Fernie, K.J. & Bird, D.M. (2001). Evidence of oxidative stress in American kestrels exposed to electromagnetic fields. *Environmental Research*. A 86, 198-207.
- Fernie, K.J. & Reynolds, S.J. (2005). The effects of electromagnetic fields from power lines on avian reproductive biology and physiology: a review. *Journal of Toxicology*. *Environmental Health, Part B.* 127-140.
- Koehler, G. M., B. T. Maletzke, J. A. Von Kienast, K. B. Aubry, R. B. Wielgus, and R. H. Naney. 2008. Habitat fragmentation and the persistence of lynx populations in Washington state. Journal of Wildlife Management 72:1518–1524.

- Lance, M.M, S.F. Pearson, M.G. Raphael and T. D. Bloxton, Jr. 2013. Washington At-Sea Marbled Murrelet Population Monitoring: Research Progress Report. Washington Department of Fish and Wildlife and USDA Forest Service Pacific Northwest Research Station, Olympia, Washington.
- LeFranc, M.N., Jr., M.B. Moss, K.A. Patnode, and W.C. Sugg III, editors. (1987). Grizzly bear compendium. The National Wildlife Federation, Washington, DC, USA.
- Lewis, L. and C. R. Wenger. 1998. Idaho's Canada lynx: pieces of the puzzle. Idaho Bureau of Land Management, Technical Bulletin No. 98-11. 21 pp.
- Marks, T.A., Ratke, C.C., & English, W. O. (1995). Strain voltage and developmental, reproductive and other toxicology problems in dogs, cats, and cows: a discussion. *Veterinary and Human Toxicology*, 37, 163-172.
- NatureServe. (2013). NatureServe Explorer: An online encyclopedia of life [web application]. Version 7.1. NatureServe, Arlington, Virginia. Available http://www.natureserve.org/explorer. (Accessed: March 20, 2013).
- North Cascades Grizzly Bear Recovery Team. 2004. Recovery Plan for Grizzly Bears in the North Cascades of British Columbia. 60 pp.
- Oregon Fish and Wildlife Service. (2012). Species Fact Sheet; Northern spotted owl (strix occidentalis caurina). http://www.fws.gov/oregonfwo/Species/Data/NorthernSpottedOwl/.
- Proctor, M.F., D. Paetkau, B. McLellan, G. Stenhouse, K. Kendall, R. Mace, W. Kasworm, C. Servheen, C. Lausen, M. Boyce, and C. Strobeck. 2012. Population fragmentation and inter-ecosystem movements of grizzly bears in western Canada and the northern USA. Wildlife Monographs 180:1-46.
- Quinn, N. W. S. and G. Parker. 1987. Lynx. Pages 683-694 In Novak, N. and M. Obbard (eds.). Wild furbearer management and conservation in North America. Ministry of Natural Resources, Toronto, Ontario.
- Romain-Bondi, K.A., R. B. Wielgus, L. Waits, W. F. Kasworm, M. Austin, and W. Wakkinen. 2004. Density and population size estimates for North Cascade grizzly bears using DNA hair-sampling techniques. Biological Conservation 117:417–428.
- Ruediger, B., J. Claar, S. Mighton, B. Naney, T. Rinali, F. Wahl, N. Warren, D. Wenger, A. Williamson, L. Lewis, B. Holt, G. Patton, and J. Trick. 2000. Canada lynx conservation assessment and strategy. U.S. Forest Service, Bureau of Land Management, National Parks Service, and U.S. Fish and Wildlife Service, Missoula, Montana.

- Salford, L.G, Brun, A. E., Eberhardt, J. L., Malmgren, L. & Persson, B. R. (2003). Nerve cell damage in mammalian brain after exposure to microwaves from GSM mobile phone lines. *Environmental Health Perspectives 11*, 881-893.
- Servheen, C. (1999). Status and management of the grizzly bear in the lower 48 United States. Pages 50-54 in C. Servheen, S. Herrero, and B. Peyton, compilers. Bears: Status survey and conservation action plan. IUCN/SSC Bear and Polar Bear Specialist Groups.
- Wakkinen, W.L., and W.F. Kasworm. 2004. Demographics and population trends of grizzly bears in the Cabinet- Yaak and Selkirk Ecosystems of British Columbia, Idaho, Montana, and Washington. Ursus 15:65-75.
- Washington Department of Fish and Wildlife (WDFW). 2013a. Threatened and Endangered Wildlife in Washington: 2012 Annual Report. Listing and Recovery Section, Wildlife Program, Washington Department of Fish and Wildlife, Olympia. 251 pp.
- WDFW 2013b. Wildlife Survey and Data Management Database, Washington Department of Fish & Wildlife, 2013.). Priority Habitats and Species (PHS) on the Web. Interactive Mapping.WSDOT 2013. Biological Assessment Preparation for Transportation Projects -Advanced Training Manual - Version 2013. Available at http://www.wsdot.wa.gov/environment/biology/ba/baguidance.htm.
- Washington Department of Transportation (WSDOT). 2013. Biological Assessment Preparation Advanced Training Manual Version 2013. Chapter 7. Available at <u>http://www.wsdot.wa.gov/NR/rdonlyres/448B609A-A84E-4670-811B-9BC68AAD3000/0/BA_ManualChapter7.pdf</u>.
- WSDOT. 1994. Field Note Sound Level Measurements, Bainbridge Island Ferry terminal. Washington State Department of Transportation, Environmental Office, Olympia Washington.
- U.S. Department of the Interior (USDI) 2003. (Revised September 2004). Biological Opinion and Letter of Concurrence for Effects to Bald Eagles, Marbled Murrelets, Northern Spotted Owls, Bull Trout and Designated Critical Habitat for Marbled Murrelets and Northern Spotted Owls from the Olympic National Forest Program of Activaties for August 5, 2003 to December 31, 2008.U.S. Department of the Interior, Fish and Wildlife Service, Lacey, Washington.
- U.S. Environmental Protection Agency (EPA). 1978. Protective Noise Levels Condensed Version Of Epa Levels Document. EPA550/9-79-100. Officer of Noise Abatement and Control. Washington D.C. 20460.
- U.S Fish and Wildlife Service (USFWS) 2013a. Biological Opinion for Effects to Northern Spotted Owls, Critical Habitat for Northern Spotted Owls, Marbled Murrelets, Critical Habitat for Marbled Murrelets, Bull Trout, and Critical Habitat for Bull Trout from Selected Programmatic Forest Management Activities March 25,2013 to December 31,2023 on the Olympic National Forest Washington. Lacy, WA.

- USFWS 2013b. Revised Designation of Critical Habitat for the Contiguous U.S. Distinct Population Segment of the Canada Lynx and Revised Distinct Population Segment Boundary; Proposed Rule. 78 FR 59429 59474. September 26, 2013.
- USFWS 2012a. Marbled Murrelet Nesting Season and Analytical Framework for Section 7 Consultation in Washington. U. S. Fish and Wildlife Service Washington Fish and Wildlife Office (WFWO) Lacey, Washington. June 20, 2012.
- USFWS. 2011. Grizzly Bear (Ursus arctos horribilis) 5-Year Review: Summary and Evaluation U.S. Fish and Wildlife Service, Grizzly Bear Recovery Office, Missoula, Montana. 205 pp.
- USFWS 2010a. Biological Opinion for the United States Commander, U.S. Pacific Fleet Northwest Training Range Complex (NWTRC) in the Northern Pacific Coastal Waters off the States of Washington, Oregon, and California and activities in Puget Sound and Airspace over the State of Washington, USA. U.S. Fish and Wildlife Service, Washington Fish and Wildlife Office, Lacey, WA. August 12, 2010.
- USFWS 2010b. Endangered and Threatened Wildlife and Plants; 12-Month Finding on a Petition To Remove the Marbled Murrelet (Brachyramphus marmoratus) From the List of Endangered and Threatened Wildlife. Notice of 12-month petition finding. 75 FR 3424 3434. January 21, 2010.
- USFWS 2007. Endangered and Threatened Wildlife and Plants; Final Rule Designating the Greater Yellowstone Area Population of Grizzly Bears as a Distinct Population Segment; Removing the Yellowstone Distinct Population Segment of Grizzly Bears From the Federal List of Endangered and Threatened Wildlife; 90-Day Finding on a Petition To List as Endangered the Yellowstone Distinct Population Segment of Grizzly Bears. Final rule; notice of petition finding. 72 FR 14866 14938. March 29, 2007.
- U.S. Forest Service (USFS). 1996. Explosives, Chainsaw, and Rock Drill Demonstration. U.S. Forest Service, Mt. Baker/Snoqualmie National Forest, North Bend Washington. Unpublished Report by Charles Vandemoer.

TABLE OF CONTENTS

APPENDIX C	PUBLIC PARTICIPATION	C-1

C.1	GENERAL SUMMARY OF THE DRAFT PHASE	C-1
	TRIBAL NOTIFICATION	
C.3	PUBLIC NOTIFICATION	C-1
C.3.1	WEBSITE	C-1
C.3.2	Postcard Mailers	C-1
C.3.3	Newspaper Display Advertisements	C-2
C.3.4	INFORMATIONAL FLIER	C-2
C.3.5	INFORMATION REPOSITORY LOCATIONS	C-2

LIST OF TABLES

There are no figures in this section

LIST OF FIGURES

There are no figures in this section.

This Page Intentionally Left Blank

APPENDIX C PUBLIC PARTICIPATION

This appendix includes information about the public and stakeholder notification and participation in the development of the Pacific Northwest Electronic Warfare (EW) Range Environmental Assessment (EA).

C.1 GENERAL SUMMARY OF THE DRAFT PHASE

In accordance with the Council on Environmental Quality regulations for implementing the requirements of the National Environmental Policy Act (NEPA), and in an effort to encourage public and stakeholder participation and to ensure concerns are addressed, the United States (U.S.) Department of the Navy (Navy) provided the Draft EA for review and comment on 1 August 2014. The Draft EA was available for review and comment for 15 days, concluding on 15 August 2014. The following sections describe the Navy's notification efforts for to the release of the Draft EA.

C.2 TRIBAL NOTIFICATION

On 31 July 2014, tribal notification letters were distributed by the Navy to the chairpersons or presidents of five federally-recognized tribes (See Appendix B). Tribal notification letters announced the availability of the Draft EA for the Pacific Northwest EW Range, provided project information, and comment and consultation instructions. Recipient tribes included:

- The Confederated Tribes of the Colville Reservation
- Hoh Indian Tribe
- Quileute Tribe of the Quileute Reservation
- Quinault Indian Nation
- Makah Indian Tribe of the Makah Reservation

Additionally, prior to the release of the Draft EA, the U.S. Department of Agriculture, Forest Service, mailed tribal letters (on 28 April 2014 and 19 May 2014) to federally-recognized tribes informing them about the project and the proposed use of Forest service roads by the Navy (See Appendix B).

C.3 PUBLIC NOTIFICATION

The Navy notified the public to ensure maximum participation during the public review period process. A summary of these efforts follows.

C.3.1 WEBSITE

The Draft EA was uploaded to the Naval Facilities Engineering Command Northwest documents website (http://go.usa.gov/kQ6e). This website address was published in all newspaper advertisements, tribal letters, postcard mailers, and informational fliers.

C.3.2 POSTCARD MAILERS

On 29 July 2014, postcards were mailed to 141 elected officials, government agencies, nongovernmental organizations, community and business groups, and individuals on the project mailing list. Postcards included the project information, a description of the Proposed Action, information repository locations, and comment instructions.

C.3.3 NEWSPAPER DISPLAY ADVERTISEMENTS

Display advertisements were published in each of the following newspapers: *The Seattle Times, The Daily World, the Olympian, and The Montesano Vidette*. The newspaper advertisements ran for three consecutive days, with the exception of the tri-weekly-published *The Daily World*, which ran on the first three days the newspaper was scheduled to publish, and *The Montesano Vidette*, which only had two total runs. All advertisements included the project information, a description of the Proposed Action, information repository locations, and comment instructions.

The Seattle Times (daily)

- Friday, Aug. 1, 2014
- Saturday, Aug. 2, 2014
- Sunday, Aug. 3, 2014

The Daily World (tri-weekly – Tuesday, Thursday, Saturday)

- Saturday, Aug. 2, 2014
- Tuesday, Aug. 5, 2014
- Thursday, Aug. 7, 2014

C.3.4 INFORMATIONAL FLIER

The Olympian (daily)

- Friday, Aug. 1, 2014
- Saturday, Aug. 2, 2014
- Sunday, Aug. 3, 2014

The Montesano Vidette (weekly – Thursday)

- Thursday, Aug. 7, 2014
- Thursday, Aug. 14, 2014

A two-page informational flier, which included project information, a description of the Proposed Action and alternatives, information repository locations, and comment instructions, was mailed to the Pacific Beach Conference Center and 20 local U.S. Post Offices on 30 July 2014.

C.3.5 INFORMATION REPOSITORY LOCATIONS

In an effort to ensure maximum participation during the public review period, the Navy made the Draft EA available for review in hard copy format at the following libraries: Oak Harbor, Ocean Shores, Omak Municipal, Republic Community, Timberland Regional – Aberdeen, and Timberland Regional – Hoquiam.