ATTACHMENT H TO DECLARATION BY ALICE C. NEWTON United States v. Bundy, No. 2:12-cv-804-LDG-GWF

Case 2:12-cv-00804-LDG-GWF Document 20-1 Filed 12/21/12 Page 2 of 34



MICHAEL E. FISCHER Department Director STATE OF NEVADA

DEPARTMENT OF CULTURAL AFFAIRS State Historic Preservation Office 100 N. Stewart Street Carson City, Nevada 89701 (775) 684-3448 • Fax (775) 684-3442 www.nvshpo.org

RONALD M. JAMES State Historic Preservation Officer

November 10, 2010

William Dickinson Superintendent National Park Service Lake Mead National Recreation Area 601 Nevada Highway Boulder City, NV 89005

RE: Main Ridge Cattle Fencing Project, Clark County, Nevada. LAKE CRP 10-037/Undertaking #2011-1340.

Dear Mr. Dickinson:

The Nevada State Historic Preservation Office (SHPO) has reviewed the subject undertaking in compliance with Section 106 of the National Historic Preservation Act (NHPA) of 1966, as amended. The SHPO concurs with the National Park Service's determination that the proposed undertaking will not pose an adverse effect, with the proposed avoidance measures mentioned in subject documentation, to the following National Register historic property:

Pueblo Grande de Nevada - 26CK2148.

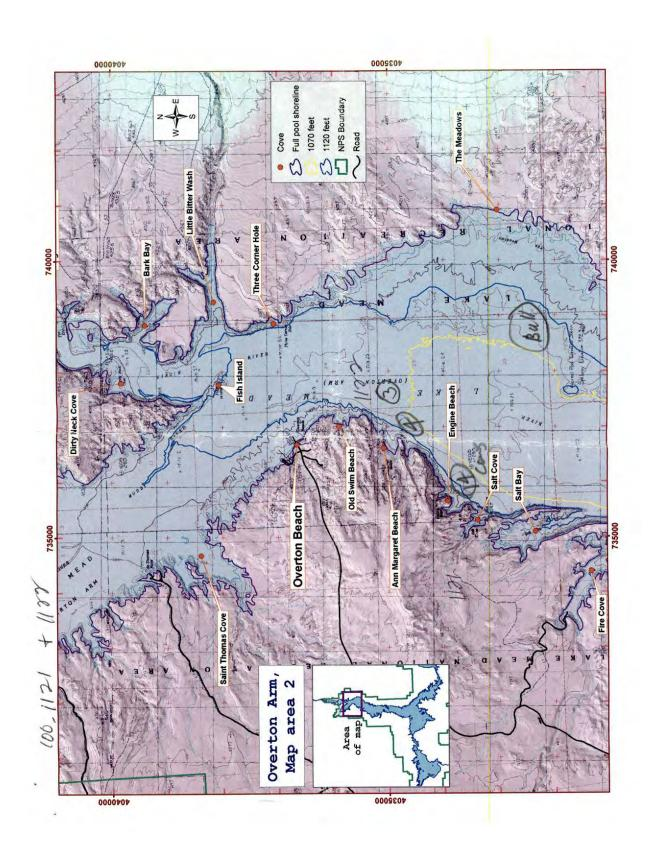
If any buried and previously unidentified resources are located during the project activities, the SHPO recommends that all work in the vicinity of the find cease and this office be contacted for additional consultation per 36 CFR 800.13.b.3.

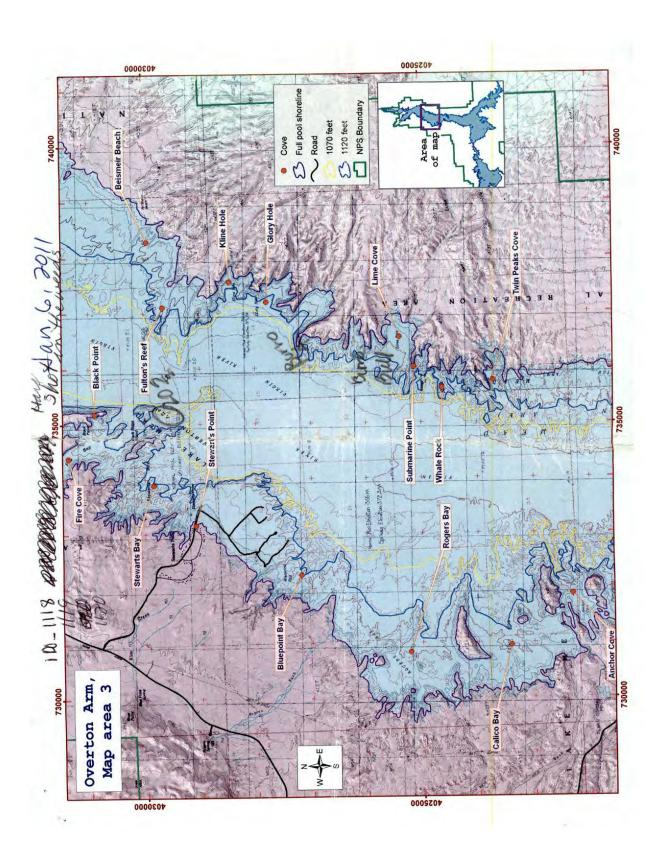
If you have any questions concerning this correspondence, please contact me by phone at (775) 684-3445 or by e-mail at jaxsom@nevadaculture.org.

Sincerely Rebecca Lynn Palmer, Deputy

State Historic Preservation Officer

ATTACHMENT I TO DECLARATION BY ALICE C. NEWTON United States v. Bundy, No. 2:12-cv-804-LDG-GWF





Case 2:12-cv-00804-LDG-GWF Document 20-1 Filed 12/21/12 Page 6 of 34



Photo #1118 near Stewarts Point.

Case 2:12-cv-00804-LDG-GWF Document 20-1 Filed 12/21/12 Page 7 of 34



Photo#1119 near Stewarts Point.

Case 2:12-cv-00804-LDG-GWF Document 20-1 Filed 12/21/12 Page 8 of 34



Photo # 1121 near Salt Cove.




Photo #1122 near Ann Margaret Beach.

ATTACHMENT J TO DECLARATION BY ALICE C. NEWTON United States v. Bundy, No. 2:12-cv-804-LDG-GWF Aerial Cattle Survey February 15, 2011

Area was surveyed grid style via fixed wing aircraft starting from the west side of the Overton Arm at Echo Bay, going north to LAKE boundary, then east and south to just south of Catclaw Wash (AR122). A total of 125 cattle and 9 burros were observed. Individual ear tags and/or brands could not be observed due to aircraft speed and altitude.

Cattle were sighted well within LAKE boundary in all areas, with many crossing high-speed roads (Northshore Road and Valley of Fire Road). Many livestock trails (burro and cattle) were also observed from the air going to and from lake edge. Several of these small herds have the potential to impact the St. Thomas Townsite, Stewarts Point Cabinsites, Rogers Spring, Blue Point Spring, and large areas of rare plant and animal habitat, particularly gypsum which supports Las Vegas bearpoppy.

Due to the nature of the terrain, brush cover and aircraft speed, it is highly likely that animal populations were undercounted by as much as 50% to 60%.

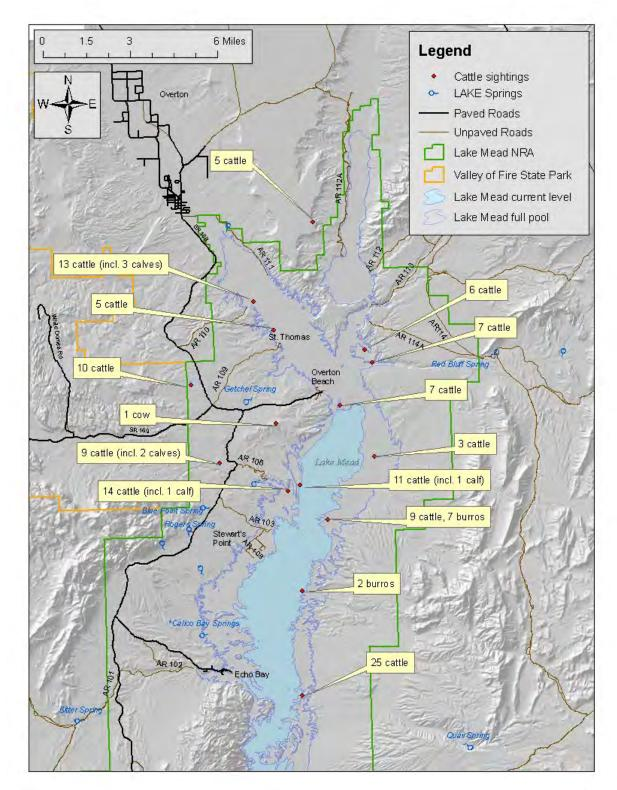
One photo five of the animals in Valley of Fire Wash is included in this report.

West side of the Overton Arm cattle sightings:

Lat/Long Coordinates:	36° 23.80'	114° 22.92'	14 head, incl calf - Fire Cove Wash
	36° 24.69'	114° 25.44'	9 head, incl 2 calves - Valley of Fire Wash
	36° 23.96'	114° 22.49'	11 head, incl 1 calf
	35° 27.06'	114° 26.41'	10 head
	36° 25.83'	114° 23.31'	1 head
	36° 26.33'	114° 20.93'	7 head
	36° 28.63'	114° 23.31'	5 head
	36° 29.50'	114° 24.03'	13 head, incl 3 calves

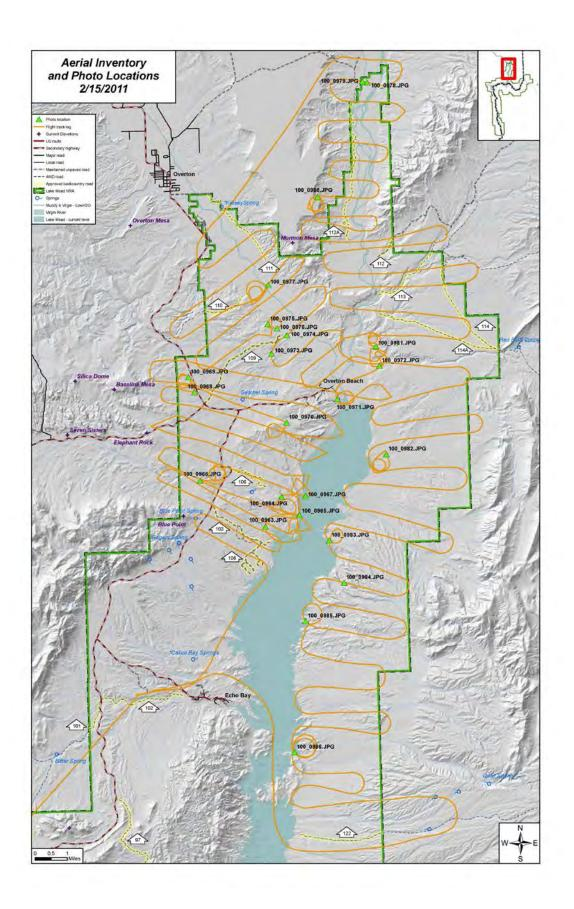
East side of the Overton Arm cattle sightings:


Lat/Long Coordinates:	36° 27.57'	114° 19.69'	7 head
	36° 31.85'	114° 21.75'	5 head
	36° 27.97'	114° 19.93'	6 head
	36° 24.76'	114° 19.70'	3 head
	36° 22.90'	114° 21.47'	9 head, 7 burros
	36° 20.80'	114° 22.51'	2 burros
	36° 17.66'	114° 22.61'	25 head - Preachers Cove



Map of general Overton Arm area with points indicating cattle sightings:

Date: 02/1	15/2011	Time Star	approx 0	9:00	Time Stop	approx 13:30
GPS: Garn	nin tracklog	5				
Maps use	d: custom					
Pilot/Reco	order/Obse	e rvers: Bru	ce Lenon -	pilot; Alice	e Newton -	recorder; Cody Cole - Observer;
Chris Rob	erts - obsei	rver				
		Latitude/	Long/		Time	
Obsv. #	# Cattle	Northing	Easting	Photo #	Stamp	Comments
1				0963		cattle tracks/trailing
2	14	36 23.80	114 22.92	0964		incl calf - Fire Cove Wash
				0965		incl calf - Fire Cove Wash
3		36 24.69	114 25.44	0966		incl 2 calves - Valley of Fire Wash
4		36 23.96	114 22.49	0967		incl 1 calf
5	10	35 27.06	114 26.41	0968		bedded down
				0969		bedded down
6		36 25.83	114 23.31	0970		black bull (?)
7		36 26.33	114 20.93	0971		
8		36 27.57	114 19.69	0972		
9				0973		St. Thomas
				0974		St. Thomas
10	5	36 28.63	114 23.31	0975		black and white
				0976		black and white
11	13	36 29.50	114 24.03	0977		incl 3 calves
12				0978		Sand Mine
				0979		Sand Mine
13		36 31.85	114 21.75	0980		
14		36 27.97	114 19.93	0981		black and brown
15		36 24.76	114 19.70	0982		
16		36 22.90	114 21.47	0983		plus 7 burros
17				0984	12:09:35	-
18		36 20.80	114 22.51	0985	12:14:09	2 burros
19		36 17.66	114 22.61	none	40.05.1	
20	24	36 17.66	114 22.61	0986	12:23:11	Preachers Cove
		50 1/100	11122101	0300	12.20111	
Comment		of Echo P	av and an	id just sout	h of Catala	
	d just north					
-						4.5 hrs; Cole @ 3.5 hrs
			532.50; Len	ion - \$260;	ivewton - S	\$227; Roberts - \$117; Cole - \$147
otal dire	ct cost \$ 15	83.50				





Five of the nine cattle in Valley of Fire Wash.

ATTACHMENT K TO DECLARATION BY ALICE C. NEWTON United States v. Bundy, No. 2:12-cv-804-LDG-GWF

Case 2:12-cv-00804-LDG-GWF Document 20-1 Filed 12/21/12 Page 17 of 34




Photos to support the Team 1 Trespass Animal Survey Form dated 1/30/2012

The herd as we came upon them near the OB and NS intersection. Twelve are visible here; I believe one calf is bedded down in the draw just behind the front "row" or animals. We took thirteen photos over the course of several minutes. As soon as we began to approach and take photos they began to move around making on-site written documentation difficult. I developed the data sheet from close examination of the photos from my computer in the office, where I found one more calf than we had counted in the field.


The following photos show the four animals with Bundy ear marks. The rest either had no marks or could not be seen well enough to tell for sure.



A tan brindle with Bundy ear marks enlarged from Photo 2934 (as labeled from the camera). This animal is labeled #2 on the data sheet.



Brown white face with Bundy ear marks enlarged from Photo 2936, labeled as #3 on data sheet.



Black calf with Bundy ear marks enlarged from Photo 2934, labeled #9 on data sheet.



Older tan brindle with Bundy ear marks enlarged from Photo 2935, labeled #11 on data sheet.

Team 1

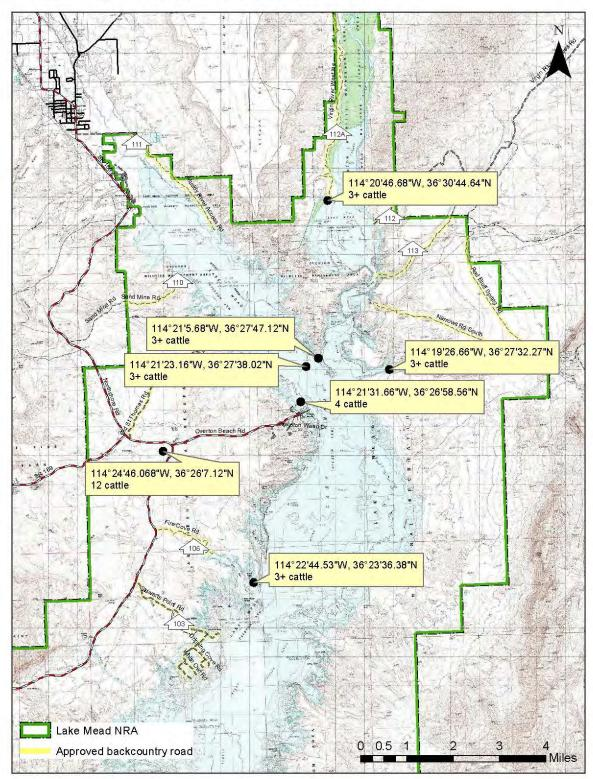
Illotment/ ocation FW SPS	tus	ech	on of	North	she	re	+		Obs. # Date: 1/30/12	
	OVE	erto	n Be	each 1	Ed				Time: ~ (330)	am
coordinates	Nel	intov	Pereli	kin,	B		Locatio		RB-nb S-shoulder H-hip L-left R-nght N	A COLUMN
Ear Marks	#	Sp.	Brand Sketch	Brand	Adult Female	Leg Adult Male	end: Juvenile		SLICK NO-Not Observeable Other information: color , scars, polled, etc.	Pho Y N
	1	Part	SKEICH	NOOS	1 critare	1			Solici Brown, one horn missi	th I
$\overline{\bigcirc}$	1	100	1.0	Seter	-			1	horns small + &	292
00	2	Boy		N OPS		V	1		Aller Tan Brindle an white	77
				1					face, one horn missing, oth	in
$\overline{\bigcirc}$									turned down	292
DO	3	Bir		NOBS				V	Brown, white face, no horn	
ÕÕ	4	50V		NOBS			M		Red whice face calf non	
00	T						V			293
$\overline{\bigcirc}$	5	Bor		NOBS	V				Brown Brindle white fac	
$\overline{\bigcirc}$					V			1	horns straight out	293
\bigcirc	6	Boy		NOBS			-	V	Brown white face hown	5 931
∞	-7	Boy	-	NORS		1.1.1		V		
\bigcirc		501		[1	horns slightly curved up	1
\sim	8	Bor		NORS		1		V	Solid red hopes curved up	
DP	9	Bor					M		Black white face + chest	
∞	1								4 Socks	
∞	10	bor		POBS				V	Solid red white face Smhorn	(292
DD	11	Bov		Nobs				V	glder, fan brindle, speckle	
$\mathcal{O}\mathcal{O}$									face, missing one horn, c	
\supset		B		ah			1		Curved down	110.
mments:	17	Bav		Nons			V		Red calf white pace	-
									well hedden	
	13	boy	1	VOBS				0	ney white face wh	te
		0	MIL	/					Stripe lown bach 3	1930
nature Observ	ver:	11	GAIL	-					Date: 29	37
gnature Record	ler: /	A	INV	L					Date:	

P:\A Setup\My Documents\Grazing Management\Overton Count January 2012\Trespass Animal Survey Form

Team 2

ocation 0 Ve iPS	urtor	B	each					-	Obs. # Date: 1/30/12				
oordinates 73						N				Time: 9:40 am			
eam Members	Wall	qce a	+ Scherp	enisse	B		Locatio end:	n		oulder H-hip L-left R-right N LICK NO-Not Observeable	none		
Ear Marks	#	Sp.	Brand Sketch	Brand Location	Adult Female	Adult Male	Juvenile	Unk	Other infor	mation: color , scars, polled, etc.	Photo Y N ?		
\bigcirc	Q				V				dk brown-s	short horns - pointed up	Y		
\sim	b		1				V		It. brown/	yellow -slick	47		
\sum	C	-				V			black which	vite Face 1	4-		
\supset						-	C	3	+ torn to	nite face. R Lapoiled horns down	,		
$\supset \bigcirc$	d					-			black-stra	ight horns	4		
\supset									19 loveral	Kphoto & I close up	F		
$\supset \bigcirc$													
\sum													
\sum							-						
\sum					-								
\sum							-						
\sum		_	1			_							
\sum		_											
Σ													
\sum						1.11							
Σ			_					_					
\sum			_										
\sum													
\sum				-				_					
\mathcal{X}		- 1											

a second s



Preliminary Cattle Census Overton Arm 1/30/2012

ATTACHMENT L TO DECLARATION BY ALICE C. NEWTON United States v. Bundy, No. 2:12-cv-804-LDG-GWF

Case 2:12-cv-00804-LDG-GWF Document 20-1 Filed 12/21/12 Page 26 of 34

United States Department of the Interior



NATIONAL PARK SERVICE

LAKE MEAD NATIONAL RECREATION AREA 601 NEVADA WAY BOULDER CITY, NEVADA 89005

May 10, 2012

Memorandum

To: Chief of Resource Management, Lake Mead National Recreation Area

From: Alice C. Newton, Vegetation Branch Chief

Subject: Overton Beach Road Cattle Damage Assessment, Special Investigator Paul Crawford

The following is the cost estimate for necessary desert restoration in relation to damage to vegetation and soils as a result of cattle use. These estimates are based on our on-site survey of the cattle impacted area, as well as our cumulative twenty five years experience in propagating desert plant species and providing desert restoration services for federal, state, county and city construction projects. The assessment was conducted January 30 and February 14, 2012.

The cattle damage assessment covers a 0.5 mile area on either side of Overton Beach Road only. Most of the cattle paths and areas of high cattle use were in washes, and along the shoreline. Areas with well-worn cattle paths or areas that were severely trampled by cattle were recorded using a GPS and assessed for restoration. The total area of severe damage was 49 acres. In these areas, native vegetation and sensitive biological soil crusts were destroyed. Biological soil crusts are crucial in the Mojave Desert for erosion control, water retention, and soil health and can take centuries to recover naturally. Thus, active restoration of these areas is very important for long-term health of the desert ecosystem.

Photos of documented cattle damage and the area surveyed are attached to this report.

The cattle paths and trampled areas will require soil rehabilitation and smoothing to repair rutted paths, maintain soil nutrient levels, and prevent erosion. Soil rehabilitation activities include hand raking, mulching, biological soil crust rehabilitation, and rock replacement. The cost for rehabilitation will be \$44,600.00 for a crew of four headed by the Restoration Manager, and includes gas, supplies and travel time for that project.

Costs for track rehabilitation	\$44,600.00	
Costs for biological damage survey and rehabilitation est	\$1,100.00	
	TOTAL	\$45,700.00

Alice C. Newton Vegetation Branch Chief Case 2:12-cv-00804-LDG-GWF Document 20-1 Filed 12/21/12 Page 27 of 34

Overton Beach Road Pictures Taken on 1/30/2012 and 2/14/2012 Cattle Damage Assessment Sample Pictures of Cattle Paths, and Cattle Trampled Areas





Case 2:12-cv-00804-LDG-GWF Document 20-1 Filed 12/21/12 Page 28 of 34







Ex. 6 - Newton Dec. Att. L - Page 3 of 9

Case 2:12-cv-00804-LDG-GWF Document 20-1 Filed 12/21/12 Page 29 of 34







Ex. 6 - Newton Dec. Att. L - Page 4 of 9

Case 2:12-cv-00804-LDG-GWF Document 20-1 Filed 12/21/12 Page 30 of 34









Ex. 6 - Newton Dec. Att. L - Page 5 of 9

Case 2:12-cv-00804-LDG-GWF Document 20-1 Filed 12/21/12 Page 31 of 34









Ex. 6 - Newton Dec. Att. L - Page 6 of 9

Cattle Paths Through Biological Soft Crusts Document 20-1 Filed 12/21/12 Page 32 of 34









Close-up Pictures of Cattle Pranipled Waive Vegetation Filed 12/21/12 Page 33 of 34







Ex. 6 - Newton Dec. Att. L - Page 8 of 9



